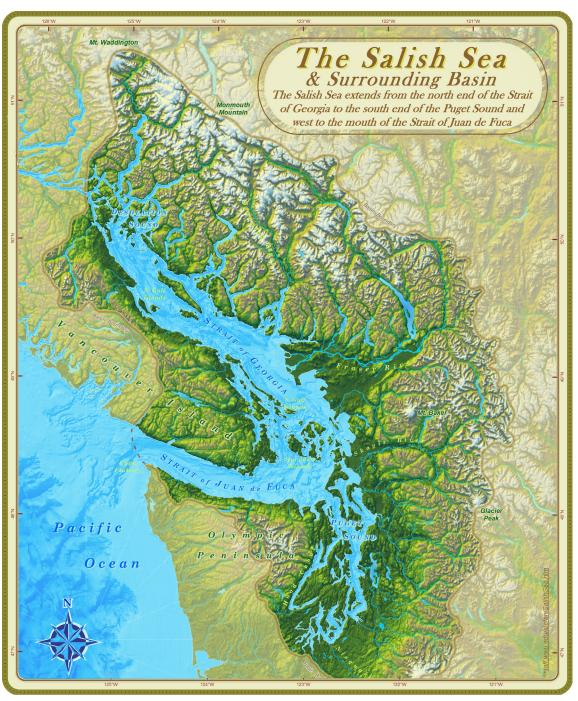
Fishes of the Salish Sea: a compilation and distributional analysis

Theodore W. Pietsch James W. Orr





U.S. Department of Commerce

Penny Pritzker Secretary of Commerce

National Oceanic and Atmospheric Administration

Kathryn D. Sullivan Administrator

National Marine Fisheries Service

Eileen Sobeck Assistant Administrator for Fisheries



The NOAA Professional Paper NMFS (ISSN 1931-4590) series is published by the Scientific Publications Office, National Marine Fisheries Service, NOAA, 7600 Sand Point Way NE, Seattle, WA 98115.

The Secretary of Commerce has determined that the publication of this series is necessary in the transaction of the public business required by law of this Department. Use of funds for printing of this series has been approved by the Director of the Office of Management and Budget.

NOAA Professional Papers NMFS

Scientific Editor Richard Langton

National Marine Fisheries Service Northeast Fisheries Science Center Maine Field Station 17 Godfrey Drive, Suite 1 Orono, Maine 04473

Associate Editor Kathryn Dennis

National Marine Fisheries Service Office of Science and Technology Fisheries Research and Monitoring Division 1845 Wasp Blvd., Bldg. 178 Honolulu, Hawaii 96818

Managing Editor Shelley Arenas

National Marine Fisheries Service Scientific Publications Office 7600 Sand Point Way NE Seattle, Washington 98115

Editorial Committee

Ann C. Matarese National Marine Fisheries Service

James W. Orr National Marine Fisheries Service-

The NOAA Professional Paper NMFS series carries peer-reviewed, lengthy original research reports, taxonomic keys, species synopses, flora and fauna studies, and data-intensive reports on investigations in fishery science, engineering, and economics. Copies of the NOAA Professional Paper NMFS series are available free in limited numbers to government agencies, both federal and state. They are also available in exchange for other scientific and technical publications in the marine sciences. Professional Papers are published online in PDF format at http://spo.nmfs.noaa.gov

NOTICE: This series was established in 2003 to replace the NOAA Technical Report NMFS series.

Fishes of the Salish Sea: a compilation and distributional analysis

Theodore W. Pietsch James W. Orr

September 2015

Cover image

The Salish Sea and surrounding basin, by Stefan Freelan (http://staff.wwu.edu/stefan/SalishSea.htm). Used with permission.

Suggested reference

Pietsch, Theodore W., and James W. Orr. 2015. Fishes of the Salish Sea: a compilation and distributional analysis. NOAA Professional Paper NMFS 18, 106 p. doi:10.7755/PP.18

Online dissemination

This report is posted online in PDF format at http://spo.nmfs.noaa.gov (click on Professional Papers link).

Copyright law

Although the contents of the Professional Papers have not been copyrighted and may be reprinted entirely, reference to source is appreciated.

Proprietary products

The National Marine Fisheries Service (NMFS) does not approve, recommend, or endorse any proprietary product or proprietary material mentioned in this publication. No reference shall be made to NMFS, or to this publication furnished by NMFS, in any advertising or sales promotion which would indicate or imply that NMFS approves, recommends, or endorses any proprietary product or proprietary material mentioned herein, or which has as its purpose an intent to cause directly or indirectly the advertised product to be used or purchased because of this NMFS publication.

Disclaimer

The findings and conclusions in this manuscript are those of the author and do not necessarily represent the views of the National Marine Fisheries Service (NOAA).

CONTENTS

Introduction	1
Methods	4
Species accounts	12
Comments	72
Acknowledgments	73
Literature cited	73
Index to scientific and common names	96

Abstract—As part of a current effort to restore the Salish Sea, a 16,925-km2 inland waterway shared by Washington State and British Columbia, a definitive, up-to-date list of the fishes that inhabit this marine ecosystem has been badly needed. The last such effort was published more than three decades ago. In response to this deficiency, we compiled information from various sources and identified 253 fish species observed in marine or brackish waters of the Salish Sea ecosystem, an increase of nearly 14% since the last published checklist. These 253 species, encompassing 1 myxinid, 2 petromyzontids, 18 chondrichthyans, 2 chondrosteans, and 230 teleosts, are contained within 78 families and 31 orders. This comprehensive list of the Salish Sea ichthyofauna will serve as a foundation for determining the occurrence of new species and perhaps the disappearance of others, enabling the selection of species as indicators of ecosystem health, and will provide a basis for identifying the mechanisms responsible for marine animal declines.

Fishes of the Salish Sea: a compilation and distributional analysis

Theodore W. Pietsch (contact author)¹ James W. Orr²

Email address for contact author: twp@uw.edu

- School of Aquatic and Fishery Sciences and Burke Museum of Natural History and Culture University of Washington 1122 NE Boat Street Seattle, Washington 98105-5020
- ² Alaska Fisheries Science Center National Marine Fisheries Service, NOAA 7600 Sand Point Way NE Seattle, Washington 98115

Introduction

The Salish Sea, a fitting name for the inland marine waters of Washington State and British Columbia, is a coastal waterway that surrounds the southern end of Vancouver Island. including the Strait of Georgia to the north, with Desolation Sound and the Campbell River at its northern extremity (Fig. 1), and Puget Sound to the south, terminating at the mouth of the Deschutes River and the city of Olympia at the head of Budd Inlet (Fig. 2). Its western boundary is the entrance to the Strait of Juan de Fuca, defined as a line between Cape Flattery and Carmanah Point. In addition to the San Juan Islands, Gulf Islands, and southern margin of the Discovery Islands, the watershed contains the lower Fraser River Delta and the Puget Lowlands as well as Hood Canal, the Tacoma Narrows, and Deception Pass.

In recognition and tribute to the Salish people, with whom virtually all the indigenous tribes around Puget Sound and the straits of Georgia and Juan de Fuca have links and probably a common origin, the name Salish Sea was coined only in the late 20th century. It was first formally proposed in

1988 by marine biologist Bert Webber of Bellingham, Washington. He recognized the need for a single geographic term to encompass the entire ecosystem, spanning across the international border of the United States and Canada. Having a name to identify the entire area draws attention to the transborder commonality of water, air, wildlife, and history. Rather than a replacement for any of the existing names, the designation Salish Sea, as now recognized, is a collective term that unites the well-established and familiar names of the various water and land bodies of the region, including the Strait of Juan de Fuca, Strait of Georgia, Puget Sound, Gulf Islands, San Juan Islands, and many others.

In August 2009, the British Columbia Geographical Names Office approved a resolution recommending that the Geographical Names Board of Canada adopt the name Salish Sea, contingent on approval by the United States Board on Geographic Names. The name was endorsed by the Washington State Board on Geographic Names in late October 2009. It was approved in a unanimous vote by the United States Board on Geographic Names on 12 November 2009 and by British Columbia authorities

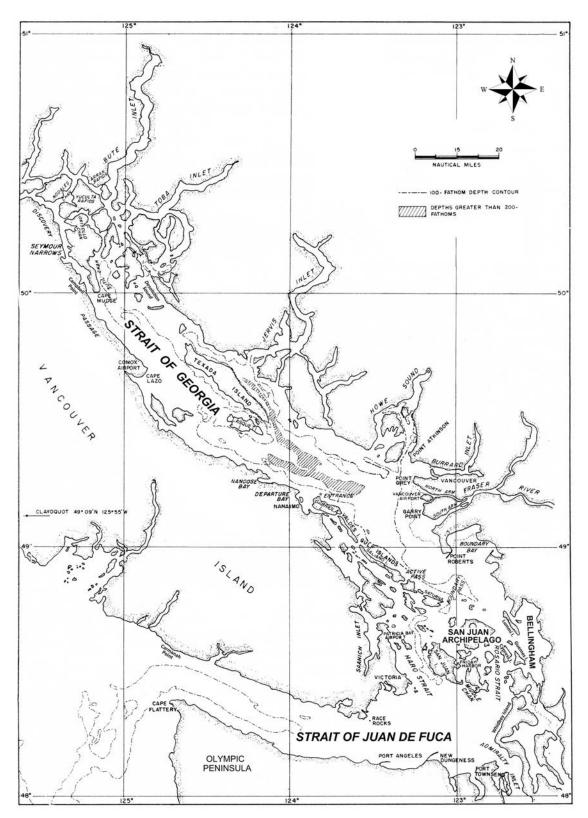


Figure 1

Northern part of the Salish Sea: the Strait of Juan de Fuca, defined as a line between Cape Flattery on the Washington coast and Carmanah Point on Vancouver Island to the western shore of the northern part of Whidbey Island; the San Juan Archipelago, made up of the roughly circular cluster of islands that separate the eastern end of the Strait of Juan de Fuca from the Strait of

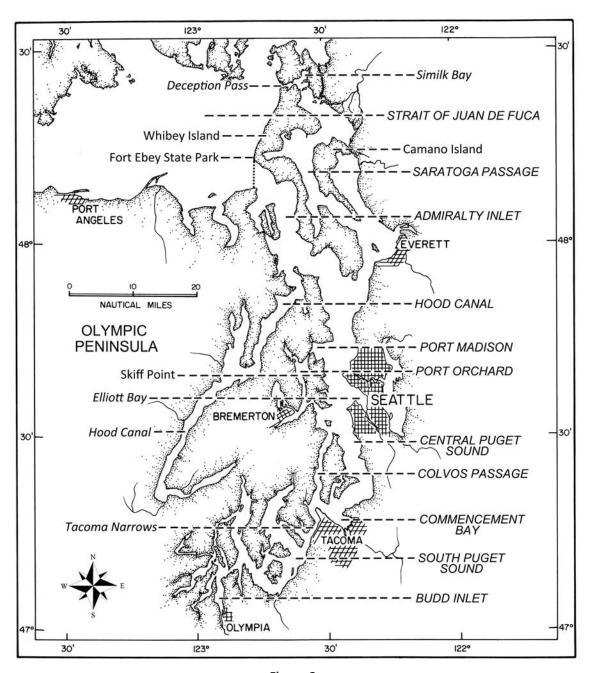


Figure 2

Southern part of the Salish Sea: Puget Sound, partially separated from the Strait of Juan de Fuca by Whidbey Island and extending south from Similk Bay and the entrance to Admiralty Inlet, along a line between Fort Ebey State Park and Port Townsend, to Budd Inlet and Olympia, including Hood Canal. After DeLacy et al., 1972; courtesy of Robyn Ricks, Washington Sea Grant, used with permission.

Figure 1 (continued)

Georgia; Bellingham, the partially enclosed area that lies east of Lummi, Cypress, and Guemes islands and including Bellingham, Samish, and Padilla bays; and the Strait of Georgia, including the Gulf Islands and everything else north of the San Juan Archipelago to Desolation Sound (but excluding the narrow waterways in and around the Discovery Islands in the passage between Vancouver Island and mainland British Columbia; further division of the Strait of Georgia between north and south is set roughly along a line between Departure Bay and Burrard Inlet). After Waldichuk, 1957; courtesy of Eileen Evans-Nantais, Canadian Science Publishing, used with permission.

in February 2010. The name is now officially accepted internationally.

Covering 16,925 km² (6533 mi²) of sea surface and 7470 km (4639 mi) of shoreline—including some 419 islands that provide a total land area of 3660 km² (1413 mi²)—and with a maximum depth of 650 m (2132 ft), the Salish Sea and surrounding lowlands provide habitat for thousands of species of plants and animals, but exactly how many species is yet to be determined. The marine macroinvertebrate fauna of this region is very poorly known; no list of species exists and the only published estimate—about "3000" species (Gaydos and Brown, 2009)—is undoubtedly conservative (Gaydos¹). In contrast, the birds and mammals that depend on the Salish Sea ecosystem are well known: 172 bird and 37 mammal species are highly dependent on Salish Sea intertidal and/or marine habitat as well as on marine derived food (Gaydos and Brown, 2009; Gaydos and Pearson, 2011).

As for marine fishes, the number of recognized species has increased dramatically in the past 130 years. The earliest published list, compiled by David Starr Jordan and Charles Henry Gilbert (1881c), accounted for only 90 species. This estimate was followed by those of Carl Eigenmann and his wife and close collaborator Rosa Smith Eigenmann (1892), 106 species; Jordan and his student Edwin Chapin Starks (1895), 141 species; Starks (1911), 168 species; and Trevor Kincaid (1919), "at least 200 species." Much more recently, Allan Clark DeLacy and colleagues (1972) estimated 211 species, and Bruce S. Miller and Steven F. Borton (1980) listed 218 species (note that most of these authors were considering only Puget Sound, the San Juan Archipelago, and the Strait of Juan de Fuca; however, the Strait of Georgia contains only a few additions to the ichthyofauna as a whole, and, with only one possible exception (the blackfin sculpin, Malacocottus kincaidi) no fish species is endemic to any one part or to the Salish Sea as a whole). Based on our analysis, the number of fish species recorded from marine habitats in the Salish Sea ecosystem (excluding the forkline sole, an intergeneric hybrid between the English sole, Parophrys vetulus, and starry flounder, Platichthys stellatus) is now 253, a nearly 14% increase over the most recently published figure (Miller and Borton, 1980; see also Garrison and Miller²). The total includes 1 myxinid, 2 petromyzontids, 18 chondrichthyans, 2 chondrosteans, and 230 teleosts, distributed among 78 families and 31 orders (Table 1).

Since publication of the most recent checklist (Miller and Borton, 1980), the following 37 species have been added to the Salish Sea marine ichthyofauna: *Eptatretus*

stoutii, Triakis semifasciata, Bathyraja interrupta, Raja inornata, Cyprinus carpio, Leuroglossus schmidti, Spirinchus starksi, Salmo salar, Salvelinus confluentus, Argyropelecus sladeni, Chauliodus macouni, Nannobrachium regale, Protomyctophum crockeri, Protomyctophum thompsoni, Lampris guttatus, Chilara taylori, Sebastes semicinctus, Cottus aleuticus, Cottus asper, Icelinus fimbriatus, Paricelinus hopliticus, Stellerina xyosterna, Xeneretmus leiops, Liparis mucosus, Liparis rutteri, Lipariscus nanus, Seriphus politus, Lycodapus parviceps, Lycodes beringi, Lycodes cortezianus, Lumpenella longirostris, Lumpenopsis hypochroma, Zaprora silenus, Lepidopsetta polyxystra, Limanda aspera, Pleuronichthys decurrens, and Symphurus atricaudus. For the sake of completion, the forkline sole, the hybrid described as *Inopsetta ischyra* by Jordan and Gilbert (1880k), has also been added, listed alphabetically along with the other flatfishes.

The following valid species listed in previously published checklists, but without evidence of occurrence in our waters, have been removed from the Salish Sea ichthyofauna: *Raja stellulata, Artedius corallinus, Lycodes diapterus, Liparis beringianus*, and *Hyperprosopon argenteum* (see "Comments," p. 72).

In applying this checklist, it should be recognized that plant and animal distributions are not static over timethat populations disperse and recede in response to largeas well as small-scale environmental changes, induced by humans and otherwise. In the case of Salish Sea fishes, a significant number of species included here are based on one or only a few observations made long ago—we have no way of knowing whether these forms still reside in our waters, let alone whether there was ever a breeding population. The result of the present effort is, therefore, not so much a picture of present-day fish biodiversity in the Salish Sea but rather an accumulation of records over time that together describe an ichthyofauna that has ebbed and, perhaps, waned over the years since records have been kept. Because it is extremely difficult, if not impossible, to say for certain that something does not live here anymore, we can only expect—in the absence of evidence for local extinction—that the list of Salish Sea fishes will grow in the future. We hope this comprehensive analysis of the ichthyofauna of the Salish Sea will serve as a foundation for determining the occurrence of new species and, perhaps, the disappearance of others, enabling selection of species as indicators of ecosystem health and providing a basis for identifying the mechanisms responsible for changes in marine biodiversity (Gaydos and Brown, 2009; Gaydos and Pearson, 2011).

Methods

The following accounts, providing information on the distribution of fishes recorded from the Salish Sea, are

Gaydos, J. K. 2012. Personal commun., 23 April 2012. SeaDoc Society, Eastsound, WA 98245.

² Garrison, K. J., and B. S. Miller. 1982. Review of the early life history of Puget Sound fishes. Univ. Wash., Fish. Res. Inst. Rep. FRI-UW-8216, 729 p.

Table 1

Orders, families, and species of fishes (plus the forkline sole) recorded from marine habitats of the Salish Sea. JF=Strait of Juan de Fuca; SJ=San Juan Islands; BB=Bellingham Bay; SG=southern Strait of Georgia; NS=northern Puget Sound; SS=southern Puget Sound; HC=Hood Canal.

Taxon	Common name	JF	SJ	BB	SG	NG	NS	SS	НС
MYXINIFORMES	HAGFISHES		·						
Myxinidae	Hagfishes								
Eptatretus stoutii	Pacific hagfish	X					X		
PETROMYZONTIFORMES	LAMPREYS								
Petromyzontidae	Lampreys								
Entosphenus tridentatus ^a	Pacific lamprey	X	X	X	X	X	X	X	X
Lampetra ayresii ^e	Western river lamprey		X	X	X		X		
CHIMAERIFORMES	CHIMAERAS or RATFISHES								
Chimaeridae	Chimaeras or ratfishes								
Hydrolagus colliei	Spotted ratfish	X	X	X	X	X	X	X	X
LAMNIFORMES	MACKEREL SHARKS								
Alopiidae	Thresher sharks								
Alopias vulpinus	Common thresher shark	X	X						
Cetorhinidae	Basking shark								
Cetorhinus maximus	Basking shark		X		X		X	X	
Lamnidae	Mackerel sharks								
Lamna ditropis	Salmon shark	X	X		X	X	X		
CARCHARHINIFORMES	GROUND SHARKS								
Scyliorhinidae	Cat sharks								
Apristurus brunneus	Brown cat shark		X		X		X	X	X
Triakidae	Hound sharks								
Triakis semifasciata ^a	Leopard shark			X					
Carcharhinidae	Requiem sharks								
Prionace glauca	Blue shark						X		
HEXANCHIFORMES	SIX-GILL SHARKS								
Hexanchidae	Cow sharks								
Hexanchus griseus	Bluntnose sixgill shark	X	X	X	X	X	X	X	X
Notorynchus cepedianus ^b	Broadnose sevengill shark				X			X	
SQUALIFORMES	DOGFISH SHARKS								
Squalidae	Dogfish sharks								
Squalus suckleyi b	Pacific spiny dogfish	X	X	X	X	X	X	X	X
Somniosidae	Sleeper sharks								
Somniosus pacificus	Pacific sleeper shark	X	X			X	X		
SQUATINIFORMES	ANGEL SHARKS								
Squatinidae	Angel sharks								
Squatina californica	Pacific angel shark						X		
TORPEDINIFORMES	ELECTRIC RAYS								
Torpedinidae	Electric rays								
Torpedo californica	Pacific electric ray	X		X	X		X	X	X
RAJIFORMES	SKATES								
Rajidae	Skates								
Bathyraja interrupta ^a	Bering skate				X				
Bathyraja kincaidii	Sandpaper skate	X	X		X				
Beringraja binoculata	Big skate	X	X	X	X	X	X	X	X
Raja inornata ^a	California skate	X	3.7	3.7	3.7	37	37	**	**
Raja rhina	Longnose skate	X	X	X	X	X	X	X	X
ACIPENSERIFORMES	STURGEONS								
Acipenseridae	Sturgeons	3.7			**	**			
Acipenser medirostris	Green sturgeon	X			X	X	37	**	**
Acipenser transmontanus	White sturgeon	X			X	X	X	X	X
ANGUILLIFORMES	EELS								
	Snine cels								
Nemichthyidae Nemichthys scolopaceus	Snipe eels Slender snipe eel	X			X		X		

		***	C.T.	D.P.	6.0	NIC	3.70	66	110
Taxon	Common name	JF	SJ	ВВ	SG	NG	NS	SS	HC
CLUPEIFORMES	HERRINGS								
Engraulidae	Anchovies								
Engraulis mordax	Northern anchovy	X	X	X	X	X	X	X	3
Clupeidae	Herrings and sardines								
Alosa sapidissima ^{c, d}	American shad	X	X	X	X	X	X	X	
Clupea pallasii	Pacific herring	X	X	X	X	X	X	X	
Sardinops sagax	Pacific sardine	X	X		X		X	X	
CYPRINIFORMES	CARPS								
Cyprinidae	Minnows and carps								
Cyprinus carpio a, c, e	Common carp				X				
ARGENTINIFORMES	MARINE SMELTS								
Bathylagidae	Deepsea smelts								
Leuroglossus schmidti ^a	Northern smoothtongue				X	X			
OSMERIFORMES	FRESHWATER SMELTS								
Osmeridae	Smelts								
Allosmerus elongatus	Whitebait smelt	X	X						
Hypomesus pretiosus	Surf smelt	X	X		X		X	X	
Mallotus villosus	Capelin	X							
Spirinchus starksi ^a	Night smelt	X							
Spirinchus thaleichthys d	Longfin smelt	X	X	X	X	X	X	X	
Thaleichthys pacificus d	Eulachon	X	X		X	X	X	X	
SALMONIFORMES	TROUTS								
Salmonidae	Trouts and salmons								
Oncorhynchus clarkii b, d	Cutthroat trout	X	X	X	X	X	X	X	
Oncorhynchus gorbuscha d	Pink salmon	X	X	X	X	X	X	X	
Oncorhynchus keta ^d	Chum salmon	X	X	X	X	X	X	X	
Oncorhynchus kisutch d	Coho salmon	X	X	X	X	X	X	X	
Oncorhynchus mykiss b, d	Steelhead	X	X	X	X	X	X	X	
Oncorhynchus nerka ^d	Sockeye salmon	X	X	X	X	X	X	X	
Oncorhynchus tshawytscha d	Chinook salmon	X	X	X	X	X	X	X	
Salmo salar ^{a, c, d}	Atlantic salmon	X	21	X	X	X	X	X	
Salvelinus confluentus ^{a, e}	Bull trout	X		X	X	X	X	X	
Salvelinus malma ^{d, e}	Dolly Varden	X	X	X	X	X	X	X	
STOMIIFORMES	DRAGONFISHES	Λ	71	Λ	Λ	71	Λ	71	
Sternoptychidae	Marine hatchetfishes								
Argyropelecus sladeni ^a	Lowcrest hatchetfish				X				
Stomiidae					Λ				
Chauliodus macouni ^a	Dragonfishes	X			X				
AULOPIFORMES	Pacific viperfish LIZARDFISHES	Λ			Λ				
	Lizardfishes								
Synodontidae	California lizardfish	X					X		
Synodus lucioceps		Λ					Λ		
Alepisauridae	Lancetfishes	v	v		37		37	37	
Alepisaurus ferox	Longnose lancetfish	X	X		X		X	X	
Paralepididae	Barracudinas								
Arctozenus risso b	White barracudina						X	X	
MYCTOPHIFORMES	LANTERNFISHES								
Myctophidae	Lanternfishes								
Diaphus theta	California headlightfish	X	X		X		X	X	
Nannobrachium regale ^a	Pinpoint lampfish				X				
Protomyctophum crockeri a	California flashlightfish				X				
Protomyctophum thompsoni a	Northern flashlightfish		X						
Stenobrachius leucopsarus	Northern lampfish	X	X				X	X	
Tarletonbeania crenularis	Blue lanternfish		X						
LAMPRIFORMES	OPAHS								
Lampridae	Opahs								
Lampris guttatus ^a	Opah	X					X		
Trachipteridae	Ribbonfishes								
Trachipterus altivelis	King-of-the-salmon	X	X		X				

Taxon	Common name	JF	SJ	ВВ	SG	NG	NS	SS	HC
GADIFORMES	CODS								
Merlucciidae	Merlucciid hakes								
Merluccius productus	Pacific hake	X	X	X	X	X	X	X	
Gadidae	Cods								
Gadus chalcogrammus	Walleye pollock	X	X	X	X	X	X	X	
Gadus macrocephalus	Pacific cod	X	X	X	X	X	X	X	
Microgadus proximus	Pacific tomcod	X	X	X	X	X	X	X	
OPHIDIIFORMES	CUSK-EELS								
Bythitidae	Viviparous brotulas								
Brosmophycis marginata	Red brotula			X	X		X	X	
Ophidiidae	Cusk-eels								
Chilara taylori	Spotted cusk-eel				X				
BATRACHOIDIFORMES	TOADFISHES								
Batrachoididae	Toadfishes								
Porichthys notatus	Plainfin midshipman	X	X	X	X	X	X	X	
BELONIFORMES	NEEDLEFISHES								
Scomberesocidae	Sauries								
Cololabis saira	Pacific saury	X					X		
CYPRINODONTIFORMES	KILLIFISHES								
Cyprinodontidae	Pupfishes	37							
Cyprinodon variegatus c, e	Sheepshead minnow	X							
GASTEROSTEIFORMES	STICKLEBACKS								
Aulorhynchidae	Tubesnouts	V	v	v	37	v	W	37	
Aulorhynchus flavidus Gasterosteidae	Tubesnout	X	X	X	X	X	X	X	
Gasterosteus aculeatus ^{d, e}	Sticklebacks	v	v	v	v	v	v	v	
	Threespine stickleback	X	X	X	X	X	X	X	
Syngnathidae	Pipefishes Ray pipefish	X	X	X	X	X	X	X	
Syngnathus leptorhynchus b SCORPAENIFORMES	Bay pipefish MAIL-CHEEKED FISHES	Λ	Λ	Λ	Λ	Λ	Λ	Λ	
Scorpaenidae	Scorpionfishes								
Sebastes aleutianus	Rougheye rockfish	X					X		
Sebastes alutus	Pacific ocean perch	X			X		Λ		
Sebastes auriculatus	Brown rockfish	X	X	X	X	X	X	X	
Sebastes babcocki	Redbanded rockfish	X	X	Λ	Λ	Λ	Λ	Λ	
Sebastes brevispinis	Silvergray rockfish	Λ	X					X	
Sebastes caurinus	Copper rockfish	X	X	X	X	X	X	X	
Sebastes crameri	Darkblotched rockfish	X	Λ	Λ	X	Λ	X	Λ	
Sebastes diploproa	Splitnose rockfish	X	X		X		X		
Sebastes elongatus	Greenstriped rockfish	X	Λ		X		X	X	
Sebastes emphaeus	Puget Sound rockfish	X	X		Λ		X	X	
Sebastes entomelas	Widow rockfish	X	X				X	Λ	
Sebastes flavidus	Yellowtail rockfish	X	X		X		X	X	
Sebastes helvomaculatus	Rosethorn rockfish	Λ	X		Λ		X	Λ	
Sebastes maliger	Quillback rockfish	X	X	X	X	X	X	X	
Sebastes melanops	Black rockfish	X	X	X	X	X	X	X	
Sebastes miniatus	Vermilion rockfish	X	X	Λ	Λ	X	X	Λ	
Sebastes mystinus	Blue rockfish	X	Λ		X	Λ	Λ		
Sebastes nebulosus	China rockfish	X	X		Λ				
Sebastes nigrocinctus	Tiger rockfish	X	X		X		X		
Sebastes paucispinis	Bocaccio	X	Λ	X	X		X	X	
Sebastes pinniger	Canary rockfish	X	X	X	X		X	X	
Sebastes proriger	Redstripe rockfish	X	X	X	X		X	X	
Sebastes proriger Sebastes rosaceus	Rosy rockfish	X	Λ	Λ	Λ		X	Λ	
Sebastes ruberrimus	Yelloweye rockfish	X	X	X	X	X	X	X	
Sebastes saxicola	Stripetail rockfish	X	Λ	Λ	X	Λ	X	X	
Sebastes saxicoia Sebastes semicinctus ^a	Halfbanded rockfish	X			Λ		Λ	Λ	
Sebastes zacentrus	Sharpchin rockfish	X			X		X	X	
Sebastes zacentrus Sebastolobus alascanus	Shortspine thornyhead	X	X		Λ		X	X	
seousioioons aiascanas	onortopine mornyneau	Λ	1				1	Λ	

 $Table\ continued$

	6	TP	CT	DD	66	NIC	NIC	CC	
axon	Common name	JF	SJ	BB	SG	NG	NS	SS	НС
Anoplopomatidae	Sablefishes	3.7	3.7	37	37	37	37	37	
Anoplopoma fimbria	Sablefish	X	X	X	X	X	X	X	
Hexagrammidae	Greenlings	W		37	37	37	v		
Hexagrammos decagrammus	Kelp greenling	X X	X	X X	X X	X	X X		
Hexagrammos lagocephalus	Rock greenling	X	X X	Α	X X		X	v	
Hexagrammos stelleri	Whitespotted greenling	X	X	X	X	X	X	X X	
Ophiodon elongatus	Lingcod Painted anomaline	X	X	Λ	X	X	X	X	
Oxylebius pictus Zaniolepis latipinnis	Painted greenling	X	Λ		X	X	X	X	
	Longspine combfish	Λ			Λ	Λ	Λ	Λ	
Rhamphocottidae	Grunt sculpins	X	X	X	X	X	X	X	
Rhamphocottus richardsonii Cottidae	Grunt sculpin	Λ	Λ	Λ	Λ	Λ	Λ	Λ	
Artedius fenestralis	Sculpins Padded sculpin	X	X	X	X	X	X	X	
,		X	X	X	X	X	X	X	
Artedius harringtoni Artedius lateralis	Scalyhead sculpin	X	X	X	X	X	X	X	
Artedius iateratis Artedius notospilotus	Smoothhead sculpin	Λ	Λ	Λ	Λ	Λ	X	Λ	
	Bonyhead sculpin	X	X		X	X	X	X	
Ascelichthys rhodorus	Rosylip sculpin	X	X		X	Λ	Λ	Λ	
Asemichthys taylori	Spinynose sculpin Roughback sculpin	X	X	X	X	X	X	X	
Chitonotus pugetensis		X	X	Λ	X	X	X	X	
Clinocottus acuticeps	Sharpnose sculpin	X	X		X	Χ	X	Χ	
Clinocottus embryum	Calico sculpin	X	X		Λ		X		
Clinocottus globiceps	Mosshead sculpin		X X	37	X	37	X	37	
Cottus aleuticus a, e	Coastrange sculpin	X		X		X		X	
Cottus asper a, e	Prickly sculpin	X	X	X	X	X	X	X	
Enophrys bison	Buffalo sculpin	X	X X	X	X X	37	X	X	
Hemilepidotus hemilepidotus	Red Irish lord	X	Χ	X	Χ	X	X	X	
Hemilepidotus spinosus	Brown Irish lord	X	3.7		3.7	3.7	X	3.7	
Icelinus borealis	Northern sculpin	X	X		X	X	X	X	
Icelinus burchami	Dusky sculpin		3.7		X	3.7	3.7		
Icelinus filamentosus	Threadfin sculpin		X		X	X	X		
Icelinus fimbriatus ^a	Fringed sculpin				X	X	37	3.7	
Icelinus tenuis	Spotfin sculpin	37	3.7		X	X	X	X	
Jordania zonope	Longfin sculpin	X	X	3.7	X	X	X	3.7	
Leptocottus armatus	Pacific staghorn sculpin	X	X	X	X	X	X	X	
Myoxocephalus									
polyacanthocephalus	Great sculpin	X	X	X	X	X	X	X	
Oligocottus maculosus	Tidepool sculpin	X	X	X	X	X	X	X	
Oligocottus rimensis	Saddleback sculpin	X	X		X		X		
Oligocottus snyderi	Fluffy sculpin	X	X		37	37			
Paricelinus hopliticus a	Thornback sculpin	V	W	37	X	X	v	37	
Radulinus asprellus	Slim sculpin	X	X	X	X	X	X	X	
Radulinus boleoides	Darter sculpin	v	X X		X		X X		
Ruscarius meanyi b	Puget Sound sculpin Cabezon	X X		X	X X	v	X X	v	
Scorpaenichthys marmoratus			X	Х		X		X	
Synchirus gilli Triglope macellus	Manacled sculpin	X	X	v	X X		X X	X X	
Triglops macellus	Roughspine sculpin	X X	X X	X X	X X		X X	Λ	
Triglops pingelii	Ribbed sculpin	Λ	Λ	Λ	Λ		Λ		
Hemitripteridae	Spiny sculpins	X	X	X	X		X	X	
Blepsias cirrhosus	Silverspotted sculpin Sailfin sculpin	X	X	X X	X X	X	X	X	
Nautichthys oculofasciatus	Poachers	Λ	Λ	Λ	Λ	Λ	Λ	Λ	
Agonidae		v	v		v		v	v	
Agonopsis vulsa b	Northern spearnose poacher	X X	X		X X	v	X X	X	
Anoplagonus inermis	Smooth alligatorfish	X X	X	X	X X	X	X X	X	
Bathyagonus alascanus b	Gray starsnout	X	X X	Λ	X X	X	X	Λ	
Bathyagonus infraspinatus b	Spinycheek starsnout	Λ	X		X X	Λ	X	X	
Bathyagonus nigripinnis	Blackfin poacher	X	X X		X X		X X	X X	
Bathyagonus pentacanthus b Bothragonus swanii	Bigeye poacher Rockhead	X	X		Λ		X	Λ	
DOMINEUMS SWAMI	NOCKIICAU	Λ	Λ				∠1.		

Table continued

	Table 1	(continu	ed)						
Гахоп	Common name	JF	SJ	ВВ	SG	NG	NS	SS	Н
Chesnonia verrucosa b	Warty poacher	X					X		
Hypsagonus quadricornis	Fourhorn poacher	X	X				X		
Odontopyxis trispinosa	Pygmy poacher	X	X		X		X	X	
Pallasina barbata	Tubenose poacher	X	X	X	X		X		
Podothecus accipenserinus b	Sturgeon poacher	X	X	X	X		X	X	
Stellerina xyosterna ^a	Pricklebreast poacher	X							
Xeneretmus latifrons	Blacktip poacher	X	X		X	X			
Xeneretmus leiops ^a	Smootheye poacher	X							
Xeneretmus triacanthus	Bluespotted poacher		X	X			X	X	
Psychrolutidae	Fathead sculpins								
Dasycottus setiger	Spinyhead sculpin	X	X	X	X	X	X	X	
Malacocottus kincaidi	Blackfin sculpin		X		X		X	X	
Psychrolutes paradoxus	Tadpole sculpin	X	X	X	X		X	X	
Psychrolutes sigalutes b	Soft sculpin	X	X	X	X		X	X	
Cyclopteridae	Lumpfishes								
Eumicrotremus orbis	Pacific spiny lumpsucker	X	X		X		X	X	
Liparidae	Snailfishes								
Careproctus melanurus	Blacktail snailfish	X		X			X		
Liparis callyodon	Spotted snailfish	X	X	21	X	X	X		
Liparis cyclopus	Ribbon snailfish	X	X		X	21	X	X	
Liparis dennyi	Marbled snailfish	X	X	X	X	X	X	X	
Liparis dennyi Liparis florae	Tidepool snailfish	X	X	21	X	X	X	21	
Liparis fucensis	Slipskin snailfish	X	X		X	Λ	X	X	
Liparis greeni ^b	Lobefin snailfish	X	X	X	X		Λ	Λ	
Liparis mucosus ^a	Slimy snailfish	X	X	Λ	Λ				
_	The state of the s	X	X	X	X	X	X	X	
Liparis pulchellus	Showy snailfish	X	X	Λ	X	Λ	Λ	Λ	
Liparis rutteri a	Ringtail snailfish	Λ	Λ		X				
Lipariscus nanus ^a	Pygmy snailfish				X		X	X	
Nectoliparis pelagicus ERCIFORMES	Tadpole snailfish PERCHES				Λ		Λ	Λ	
Moronidae									
Morone saxatilis c	Temperate basses	X					X	X	
	Striped bass Jacks	Λ					Λ	Λ	
Carangidae	Jacks Jack mackerel							X	
Trachurus symmetricus Bramidae	Pomfrets							Λ	
							37		
Brama japonica	Pacific pomfret						X		
Sciaenidae	Drums and croakers	37				37	3.7		
Atractoscion nobilis	White seabass	X			3.7	X	X	3.7	
Genyonemus lineatus	White croaker	3.7			X		X	X	
Seriphus politus ^a	Queenfish	X			X		X		
Embiotocidae	Surfperches	3.7	3.7		3.7		**	3.7	
Brachyistius frenatus	Kelp perch	X	X	3.7	X	3.7	X	X	
Cymatogaster aggregata	Shiner perch	X	X	X	X	X	X	X	
Damalichthys vacca	Pile perch	X	X	X	X		X	X	
Embiotoca lateralis	Striped seaperch	X	X	X	X	X	X	X	
Hyperprosopon ellipticum	Silver surfperch	X	_	_		_	X		
Phanerodon furcatus	White seaperch	X	X	X		X	X		
Bathymasteridae	Ronquils		_		_		_		
Ronquilus jordani	Northern ronquil	X	X		X		X	X	
Zoarcidae	Eelpouts								
Lycodapus mandibularis	Pallid eelpout				X		X	X	
Lycodapus parviceps ^a	Smallhead eelpout	X			X				
Lycodes beringi ^a	Bering eelpout			X	X	X	X		
Lycodes brevipes	Shortfin eelpout	X	X	X	X		X	X	
Lycodes cortezianus ^a	Bigfin eelpout	X	X	X			X		
Lycodes pacificus ^b	Blackbelly eelpout	X	X	X	X	X	X	X	
Lycodes palearis	Wattled eelpout		X	X	X		X		

 $Table\ continued$

Stichaeidae Anoplarchus insignis Anoplarchus purpurescens Chinolophis decoratus b Decorated warbonnet Chinolophis decoratus b Decorated warbonnet Chinolophis megator Chinolophis chinolop	X X X X X	X	NG	SG	ВВ	SJ	JF	Common name	Гахоп
Anoplarchus insignis Anoplarchus insignis Anoplarchus purpurescens High cockscomb XXXXXXXXXXXX Chriolophis decoratus b Decorated warbonnet XXXXXXXXXXXX Chriolophis nugator Leptoclinus maculatus b Lumpenella longirostris a Lumpenella longirostris a Lumpenella fongirostris a Lumpenus sagitta Phytichthys chirus Ribbon prickleback XXXXXXXXXXXXXXXXXXXXXXXXXXXXXXXXXXXX	X X								
Anoplarchus purpurescens Chirolophis decoratus b Chirolophis migator Leptoclinus maculatus b Lumpenell longirostris s Lumpenopsis hypochroma a Lumpenus sagitta Lumpenus sagitta Snake prickleback Lumpenus sagitta Snake prickleback Snake pricklebac	X X								
Chirolophis decoratus Decorated warbonnet	X	X							
Chirolophis nugator								0	
Leptoclinus maculatus	X		X		X			Decorated warbonnet	Chirolophis decoratus ^b
Lumpenella longirostris a Longsnout prickleback						X		Mosshead warbonnet	
Lumpensos bypochroma a V-prickleback X X X X X X X X X X X X X X X X X X X		X			X	X	X		
Lumpemus sagitta Snake prickleback X X X X X X X X Phytichthys chirus Ribbon prickleback X X X X X X X X X X X X X X X X X X X								Longsnout prickleback	Lumpenella longirostris ^a
Phytichthys chirus Plectobranchus evides Plectobranchus evides Bluebarred prickleback Poroclimus rothrocki Whitebarred prickleback X X X X X X X X X X X X X X X X X X X			X	X				Y-prickleback	Lumpenopsis hypochroma ^a
Plectobranchus evides Poroclinus rothrocki Whitebarred prickleback Whitebarred prickleback X X X X X X X X X X X X X X X X X X X	X	X	X	X	X	X	X	Snake prickleback	Lumpenus sagitta
Poroclinus rothrocki Whitebarred prickleback X X X X X X X X X X X X X X X X X X X		X		X		X	X	Ribbon prickleback	Phytichthys chirus
Xiphister atropurpureus Xiphister mucosus Rock prickleback X X X X X X X X X X X X X X X X X X X	X	X		X				Bluebarred prickleback	Plectobranchus evides
Xiphister atropurpureus Xiphister mucosus Rock prickleback X X X X X X X X X X X X X X X X X X X	X	X		X	X	X		Whitebarred prickleback	Poroclinus rothrocki
Xiphister mucosus		X		X		X	X		Xiphister atropurpureus
Cryptacanthodidae		X		X		X	X		
Cryptacanthodes aleutensis b Giant wrymouth X X X X X X X X X X X X X X X X X X X									
Cryptacanthodes giganteus b Giant wrymouth	X	X		X		X	X		
Pholidae Apodichthys flavidus Penpoint gunnel Apodichthys flavidus Penpoint gunnel Apodichthys fucorum Rockweed gunnel Rockwee			X		X				
Apodichthys flavidus Apodichthys fucorum b Rockweed gunnel Rockweed gunel									
Apodichthys fucorum b Pholis clemensi Longfin gunnel Rockweed Rockweed gunnel Rockweed Rockweed gunnel Rockweed Rockwe	X	X	X	X	X	X	X		
Pholis clemensi	X			21	21				
Pholis laeta Crescent gunnel X X X X X X X X X Pholis ornata Saddleback gunnel X X X X X X X X X X X X X X X X X X X				Y					
Pholis ornata Saddleback gunnel X <t< td=""><td>X</td><td></td><td></td><td></td><td>v</td><td></td><td></td><td></td><td></td></t<>	X				v				
Pholis schultzi Red gunnel X	X		Λ						
Anarhichadidae Wolffishes Anarrhichthys ocellatus Wolf-eel X X X X X X X X X X X X X X X X X X	Λ		v	Λ	Λ		Λ		
Anarrhichthys ocellatus Wolf-eel X X X X X X X X X X X Ptilichthyidae Quillfishes Ptilichthys goodei Quillfish X X X X X X X X X X X X X X X X X X X		Λ	Λ			Λ			
Ptilichthyidae Quillfishes Ptilichthys goodei Quillfish X X X X X Zaproridae Prowfishes Zaprora silenus a Prowfish X X X Scytalinidae Graveldivers Scytalinia cerdale Graveldiver X X X Trichodontidae Sandfishes Trichodon trichodon Pacific sandfish X X X X X X Ammodytidae Sand lances Ammodytes personatus b Pacific sand lance X X X X X X X Icosteidae Ragfishes Icosteus aenigmaticus Ragfish X X X X X X X Gobiesocidae Clingfishes Gobiesox maeandricus Northern clingfish X X X X X X X Gobiesocidae Gobies Clevelandia ios Arrow goby X X X X X X X X X X X X X X X X X X X	v	3 7		v	37	37	37		
Ptilichthys goodei Quillfish X	X	Χ		X	Χ	Χ	Χ		,
Zaproridae Prowfishes Zaprora silenus a Prowfish X X X Scytalinidae Graveldivers Scytalina cerdale Graveldiver X X X Trichodontidae Sandfishes Trichodon trichodon Pacific sandfish X X X X Ammodytidae Sand lances Ammodytes personatus b Pacific sand lance X X X X X X Icosteidae Ragfishes Icosteus aenigmaticus Ragfish X X X X X X Gobiesocidae Clingfishes Gobiesox maeandricus Northern clingfish X X X X X X Gobiedae Gobies Clevelandia ios Arrow goby X X X X X X X Rhinogobiops nicholsii b Blackeye goby X X X X X X Sphyraenidae Barracudas Sphyraena argentea		3.7		37		3.7			
Zaprora silenus a Prowfish X X Scytalinidae Graveldivers Scytalina cerdale Graveldiver X X Trichodontidae Sandfishes Trichodon trichodon Pacific sandfish X X X X X Ammodytidae Sand lances Ammodytes personatus b Pacific sand lance X X X X X X X Icosteidae Ragfishes Icosteus aenigmaticus Ragfish X X X X X X X Gobiesocidae Clingfishes Gobiesox maeandricus Northern clingfish X X X X X X X Gobiidae Gobies Clevelandia ios Arrow goby X X X X X X X X X X X X X X X X X X X		X		X		X			
Scytalinidae Graveldivers Scytalina cerdale Graveldiver X X X Trichodontidae Sandfishes Trichodon trichodon Pacific sandfish X X X X X X Ammodytidae Sand lances Ammodytes personatus b Pacific sand lance X X X X X X X Icosteidae Ragfishes Icosteus aenigmaticus Ragfish X X X X X X Gobiesocidae Clingfishes Gobiesox maeandricus Northern clingfish X X X X X X Gobiidae Gobies Clevelandia ios Arrow goby X X X X X X X X Lepidogobius lepidus Bay goby X X X X X X X Rhinogobiops nicholsii b Blackeye goby X X X X X X Sphyraenidae Barracudas Sphyraena argentea	3.7			3.7			3.7		
Scytalina cerdale Sandfishes Trichodon trichodon Pacific sandfish XXXX Ammodytidae Sand lances Ammodytes personatus b Pacific sand lance Ragfishes Icosteus aenigmaticus Ragfish Clingfishes Gobiesox maeandricus Northern clingfish XXXX Sebiidae Clevelandia ios Clevelandia ios Arrow goby Arrow	X			X			X		
Trichodontidae Sandfishes Trichodon trichodon Pacific sandfish X X X X X X Ammodytidae Sand lances Ammodytes personatus b Pacific sand lance X X X X X X Icosteidae Ragfishes Icosteus aenigmaticus Ragfish X X X X X X X Gobiesocidae Clingfishes Gobiesox maeandricus Northern clingfish X X X X X X X Gobiidae Gobies Clevelandia ios Arrow goby X X X X X X X X X Lepidogobius lepidus Bay goby X X X X X X X X Rhinogobiops nicholsii b Blackeye goby X X X X X X X Sphyraenidae Barracudas Sphyraena argentea Pacific barracuda X X X									•
Trichodon trichodon Pacific sandfish X X X X X Ammodytidae Sand lances Ammodytes personatus b Pacific sand lance X X X X X X Icosteidae Ragfishes Icosteus aenigmaticus Ragfish X X X X X X Gobiesocidae Clingfishes Gobiesox maeandricus Northern clingfish X X X X X X X X Gobiidae Gobies Clevelandia ios Arrow goby X X X X X X X X Lepidogobius lepidus Bay goby X X X X X X X X Rhinogobiops nicholsii b Blackeye goby X X X X X X X Sphyraenidae Barracudas Sphyraena argentea Pacific barracuda X X X X X X X X X						X	X		
Ammodytidae Ammodytes personatus b Pacific sand lance Ragfishes Icosteus aenigmaticus Ragfish Clingfishes Gobiesocidae Clingfishes Gobiesox maeandricus Northern clingfish X X X X X X X X X X X X X X X X X X X									
Ammodytes personatus b Pacific sand lance X X X X X X X X X X Icosteidae Ragfishes I costeus aenigmaticus Ragfish X X X X X X X X X X X X X X X X X X X				X	X	X	X		
Icosteidae Ragfishes Icosteus aenigmaticus Ragfish X X Gobiesocidae Clingfishes Strand									
Icosteus aenigmaticus Ragfish X X X Gobiesocidae Clingfishes X	X	X		X	X	X	X		
Gobiesocidae Clingfishes Gobiesox maeandricus Northern clingfish X X X X X X Gobiidae Gobies Clevelandia ios Arrow goby X X X X X X X Lepidogobius lepidus Bay goby X X X X X X X Rhinogobiops nicholsii b Blackeye goby X X X X X X Sphyraenidae Barracudas Sphyraena argentea Pacific barracuda X X X									Icosteidae
Gobiesox maeandricus Northern clingfish Gobies Clevelandia ios Arrow goby XXXXXX Lepidogobius lepidus Bay goby XXXXX Rhinogobiops nicholsii b Blackeye goby XXXX Sphyraenidae Barracudas Sphyraena argentea Pacific barracuda XXX XXX XXX XXX XXX XXX XXX X	X	X				X	X		Icosteus aenigmaticus
Gobiidae Gobies Clevelandia ios Arrow goby X X X X X X X X X X X X X X X X X X X									
Clevelandia ios Arrow goby X X X X X X X X X Lepidogobius lepidus Bay goby X X X X X X X X X X X X X X X X X X X		X	X	X		X	X		Gobiesox maeandricus
Lepidogobius lepidus Bay goby X X X X X X X X Rhinogobiops nicholsii b Blackeye goby X X X X X X X X X X X X X X Sphyraenidae Barracudas Sphyraena argentea Pacific barracuda X X X X X								Gobies	Gobiidae
Rhinogobiops nicholsii b Blackeye goby X X X X X X Sphyraenidae Barracudas Sphyraena argentea Pacific barracuda X X X X	X	X	X	X	X	X	X	Arrow goby	Clevelandia ios
SphyraenidaeBarracudasSphyraena argenteaPacific barracudaXX	X	X	X	X	X	X	X	Bay goby	Lepidogobius lepidus
Sphyraena argentea Pacific barracuda X X X	X	X	X	X		X	X	Blackeye goby	Rhinogobiops nicholsii b
1 7 0								Barracudas	Sphyraenidae
	X	X				X	X	Pacific barracuda	
Trichiuridae Cutlassfishes								Cutlassfishes	Trichiuridae
Benthodesmus pacificus ^b North Pacific frostfish X		X					X	North Pacific frostfish	Benthodesmus pacificus b
Scombridae Mackerels								Mackerels	
	X	X		X			X		
Scomber japonicus Pacific chub mackerel X X X									
Stromateidae Butterfishes									, 2
	X	X	X	X	X	X	X		
LEURONECTIFORMES FLATFISHES	2.	21	2 %	21	2 %	21	21		
Paralichthyidae Sand flounders									
	X	X	X	X	X	X	X		
	X X								

Taxon	Common name	JF	SJ	BB	SG	NG	NS	SS	НС
Pleuronectidae	Righteye flounders								
Atheresthes stomias	Arrowtooth flounder	X	X	X	X	X	X	X	Х
Eopsetta jordani	Petrale sole	X	X	X	X	X	X	X	Х
Glyptocephalus zachirus	Rex sole	X	X	X	X	X	X	X	Х
Hippoglossoides elassodon	Flathead sole	X	X	X	X	X	X	X	X
Hippoglossus stenolepis	Pacific halibut	X	X	X	X	X	X	X	Σ
Isopsetta isolepis	Butter sole	X	X	X	X	X	X	X	X
Lepidopsetta bilineata	Rock sole	X	X	X	X	X	X	X	Σ
Lepidopsetta polyxystra ^a	Northern rock sole	X	X	X	X	X	X	X	Σ
Limanda aspera ^a	Yellowfin sole		X						
Lyopsetta exilis	Slender sole	X	X	X	X	X	X	X	Σ
Microstomus pacificus	Dover sole	X	X	X	X	X	X	X	>
Parophrys vetulus	English sole	X	X	X	X	X	X	X	Σ
Parophrys vetulus × Platichthys	o .								
stellatus ^a	Forkline sole				X		X	X	
Platichthys stellatus	Starry flounder	X	X	X	X	X	X	X	Σ
Pleuronichthys coenosus	C-O sole	X	X	X	X	X	X	X	Σ
Pleuronichthys decurrens a	Curlfin sole	X					X	X	
Psettichthys melanostictus	Sand sole	X	X	X	X	X	X	X	Σ
Cynoglossidae	Tonguefishes								
Symphurus atricaudus ^a	California tonguefish			X					
TETRAODONTIFORMES	PLECTOGNATHS								
Molidae	Molas								
Mola mola	Ocean sunfish	X	X			X	X		

^a Species (and hybrid) new to the marine ichthyofauna of the Salish Sea, added since the most recently published checklist (Miller and Borton, 1980).

- c Introduced species
- d Anadromous species
- Primarily freshwater species

based on an analysis of data derived from several sources, including the published literature, unpublished logs and field notebooks, taxonomic and locality databases that provide access to collection records held by institutions around the world (FishBase, http://www.fishbase. org; FishNet2, http://www.fishnet2.net; Global Biodiversity Information Facility [GBIF], http://www.gbif. org; Ocean Biogeographic Information System [OBIS], http://iobis.org), preserved voucher specimens (archived primarily by the Burke Museum of Natural History and Culture, University of Washington, Seattle; Royal British Columbia Museum, Victoria, Canada; and Beaty Biodiversity Museum, University of British Columbia, Vancouver, Canada), and other verifiable evidence, such as photographs. In addition to the references given with each account, the following publications were consulted with respect to every species: Hart (1973), Miller and Borton (1980), Eschmeyer and Herald (1983), Mecklenburg et al. (2002), Love et al. (2005), and Love (2011). Authorship, dates of publication of original descriptions, type localities, taxonomic spelling, and synonyms were verified using Eschmeyer's (2013) online Catalog of Fishes. Scientific and common names are those provided by Page et al. (2013) and the phylogenetic arrangement of taxa follows Nelson (2006), unless otherwise explained in the species descriptions.

For ease of discussion, the Salish Sea is divided into five regions (following Miller and Borton, 1980): 1) the Strait of Juan de Fuca, defined as a line between Cape Flattery on the Washington coast and Carmanah Point on Vancouver Island to the western shore of the northern part of Whidbey Island; 2) the San Juan Archipelago, made up of the roughly circular cluster of islands that separate the eastern end of the Strait of Juan de Fuca from the Strait of Georgia; 3) Bellingham, the partially enclosed area that lies east of Lummi, Cypress, and Guemes islands, and includes Bellingham, Samish, and Padilla bays; 4) the Strait of Georgia, including the Gulf Islands and everything else north of the San Juan Archipelago to Desolation Sound (but excluding the narrow waterways in and around the Discovery Islands in the passage between Vancouver Island and mainland British Columbia; further division of the Strait of Georgia between north and south is set roughly along a line be-

b Name changes introduced since the most recently published checklist (Miller and Borton, 1980).

tween Departure Bay and Burrard Inlet); and 5) Puget Sound, partially separated from the Strait of Juan de Fuca by Whidbey Island and extending south from Similk Bay and the entrance to Admiralty Inlet (along a line between Fort Ebey State Park and Port Townsend) to Olympia, including Hood Canal (further division of Puget Sound between north and south is set roughly along a line between Skiff and West points).

As emphasized by Miller and Borton (1980), a wide assortment of gear and methods has been employed in the collection of fishes included in this checklist, including but not limited to beach seines, bottom trawls, gillnets, purse seines, traps, spearfishing, hook and lines, poisoning, stomach contents, underwater observations, and the occasional beach find. It has therefore not been possible to present meaningfully the relative sampling effort in the various areas. Certain areas and habitats (e.g., rocky reefs and rock walls) have been sampled less intensively than others, and for many species the frequency of reports no doubt underestimates the true size and geographic breadth of populations. Any additional information that readers may provide is welcome as we contemplate periodic updating of this list.

Species accounts

MYXINIFORMES HAGFISHES Myxinidae Hagfishes

Eptatretus stoutii (Lockington, 1878) Pacific hagfish

The Pacific hagfish is restricted to the eastern North Pacific Ocean, extending from Hecate Strait, British Columbia, to central Baja California at Punta San Pablo, Mexico. Two collections, said to have been made in southeastern Alaska-the first recorded in January 1931 from "S.E. Alaska" by the International Fish Commission, and the second documented in March 1950 from Clarence Strait in the Alexander Archipelago—have been discredited by Wisner and McMillan, and all physical evidence of these putative northernmost records has been lost. In the Salish Sea, it is represented by only two collections: four specimens taken in May 1956 just inside the mouth of the Strait of Juan de Fuca and a single individual collected in September 1926 in Holmes Harbor, Whidbey Island, in Puget Sound (a specimen identified as Polistotrema deani, in the collections of the California Academy of Sciences, was taken well off Cape Flattery and, therefore, cannot be included here). This species is rather common in offshore coastal waters, near or on the bottom at depths of 16 to 966 m, but rarely encountered except by those seeking them out for research purposes. (Fannin, 1898; Barraclough, 1948; Grinols, 1965; Miller and Lea, 1972; Quast and Hall, 1972; Knaggs et al., 1975; Wisner and McMillan, 1990; Love et al., 2005)

PETROMYZONTIFORMES

LAMPREYS

Petromyzontidae

Lampreys

Entosphenus tridentatus (Richardson, 1836)

Pacific lamprey

The Pacific lamprey is a widely distributed species in Pacific coastal drainages of North America, ranging from the eastern Chukchi Sea to the eastern Aleutians (as far west as Seguam Pass between Seguam and Amlia islands), and south to Cedros Island, Baja California, with rare to occasional marine records from the Commander Islands, the Pacific coast of Kamchatka, and Hokkaido, Japan. Marine populations are usually found at depths of less than 250 m, but a maximum depth of 1508 m has been recorded. It has been commonly observed throughout the Salish Sea since it was first reported here by Jordan and Gilbert in 1881, but its abundance and distribution have declined significantly throughout its range over the past three decades. (Jordan and Gilbert, 1881d; Bean, 1883; Seale, 1895; Gilbert and Thompson, 1905; Creaser and Hubbs, 1922; Vladykov and Follett, 1958; Hubbs, 1967; McPhail and Lindsey, 1970; Patton et al., 1970; Vladykov and Kott, 1979; Beamish and Levings, 1991; Luzier et al.³; Renaud, 2011; Ward et al., 2012; Hayes et al., 2013)

Lampetra ayresii (Günther, 1870)

Western river lamprey

More narrowly distributed than the Pacific lamprey, the western river lamprey is endemic to the west coast of North America, ranging from just north of Juneau in southeastern Alaska to San Francisco Bay and the Sacramento-San Joaquin drainage in northern California. Sea-run adults remain near shore and apparently do not venture into deeper waters. No detailed distributional records exist for it in the Salish Sea, but this species probably occurs in most major river systems throughout the region. Sightings and captures have been reported for the Fraser River in the southern Strait of Georgia; the San Juan Islands and off Bellingham; and Port Susan, off Everett, Camano Island, the Ballard Locks, Elliot Bay, and the Duwamish River estuary. It appears to inhabit shallow, nearshore waters during the few months it spends at sea. (Creaser and Hubbs, 1922; Vladykov and Follett, 1958; Quast and Hall, 1972; Scott and Crossman, 1973; Vladykov and Kott, 1979; Beamish, 1980; Bond et al.,

³ Luzier, C. W., H. A. Schaller, J. K. Brostrom, C. Cook-Tabor, D. H. Goodman, R. D. Nelle, K. Ostrand, and B. Streif. 2011. Pacific lamprey (*Entosphenus tridentata*) assessment and template for conservation measures, 282 p. U.S. Fish Wildl. Serv., Portland, OR. [Available at http://www.fws.gov/pacific/Fisheries/sphabcon/Lamprey/pdf/USFWS%20Pacific%20Lamprey%20 Assessment%20and%20Template%20for%20Conservation%20 Measures%202011.pdf.]

1983; Beamish and Youson, 1987; Beamish and Neville, 1995; Renaud, 2011)

CHIMAERIFORMES

RATFISHES

Chimaeridae

Shortnose chimaeras

Hydrolagus colliei (Lay and Bennett, 1839) (Fig. 3A) Spotted ratfish

Ranging from the western Gulf of Alaska, east of Kodiak Island, to southern Baja California at Punta Prieta, as well as the northern Gulf of California, the spotted ratfish is common off British Columbia, and extremely abundant in the Strait of Georgia and Puget Sound, where year-round, in terms of abundance and biomass, it dominates the fish fauna at depths of 80-160 m. Overall the species has a wide vertical range occurring to depths as great as 971 m, but it is occasionally found also in intertidal waters. An abundance of spotted ratfish has also been noted in deep waters immediately adjoining the Salish Sea, but it remains unclear whether this species is as common in similar habitats throughout the eastern North Pacific or if this super abundance is confined to the inland sea. (Jordan and Gilbert, 1881c, 1881d; Clemens and Wilby, 1961; Miller and Borton, 1980; Quinn et al., 1980; Didier and Rosenberger, 2002; Ebert, 2003; Palsson et al.⁴; Stevenson et al., 2007; Reum et al., 2008; Reum and Essington, 2011)

LAMNIFORMES

MACKEREL SHARKS

Alopiidae

Thresher sharks

Alopias vulpinus (Bonnaterre, 1788)

Common thresher shark

Pelagic and nearly cosmopolitan in tropical and temperate oceans and inland seas (including the Mediterranean, Black, Baltic, and North seas)—but somewhat more common in temperate waters—the common thresher shark is found most often in slope waters along continental and insular margins, extending from the surface to a depth of at least 572 m. In the eastern North Pacific, it ranges from southeastern Alaska near Sitka to Goose Bay and Johnstone Strait off British Columbia and farther south to Baja California, the Gulf of Panama, and Chile. Extremely rare in the Salish Sea, it has been taken off Otter Point near Sooke in the Strait of Juan de Fuca and in Saanich Inlet off the southeast end of Vancouver Island. A 3.7-m specimen caught on 24 May 1972 off Sucia Island in the San Juan Archipelago was stuffed and put on display at the Shrimp Shack in Bellingham, Washington. (Gill, 1864b; Cowan, 1938; Clemens and Wilby, 1961; Miller and Borton, 1980; Cailliet and Bedford, 1983; Compagno, 1984, 2001; Scott and Scott, 1988; Bedford, 1992; Bussing and López, 1994; Eitner, 1995; McEachran and Fechhelm, 1998; Ebert, 2003; Stevenson et al., 2007)

Cetorhinidae

Basking shark

Cetorhinus maximus (Gunnerus, 1765)

Basking shark

Worldwide in cold seas, with only a few records from tropical latitudes, and ranging in depth from the surface down to 1264 m in the eastern Pacific, the distribution of the basking shark extends from the Aleutian Islands and Gulf of Alaska south to the Gulf of California and off Chile. It is rare in the Salish Sea, with fewer than 10 verifiable occurrences: published localities include Hammond Bay in the southern Strait of Georgia, off Richmond Beach, the entrance to Gig Harbor, off the mouth of Chambers Creek (north of Steilacoom), near Mukilteo, and the east waterway of the Duwamish River. Unpublished occurrences include both sightings and captures near Edmonds, off Kingston, and near Vashon and San Juan islands.

Prior to 1970, large aggregations of this shark were common seasonally off the coast and within the Salish Sea, but numbers have plummeted since then, with the decline attributed to directed fisheries for liver oil (1941-1947) and an eradication program that killed hundreds, perhaps thousands of individuals between 1945 and 1970. Off British Columbia, the minimum historical population reconstructed from documented kills was at least 750 individuals, whereas the current population is virtually zero, implying a rate of decline exceeding 90% within fewer than two generations. The basking shark is listed as a species of concern by the U.S. Federal Endangered Species Act and as endangered in British Columbia by Canada's Committee on the Status of Endangered Wildlife and Species at Risk Public Registry. (Green, 1891, 1893; Phillips, 1948; Castro, 1983; Compagno, 1984, 2001; Squire, 1990; Last and Stevens, 1994; Baduini, 1995; Ebert, 2003; Bueckert, 2007; Stevenson et al., 2007)

Lamnidae

Mackerel sharks

Lamna ditropis Hubbs and Follett, 1947 (Fig. 3B)

Salmon shark

The salmon shark is restricted to temperate and subarctic waters of the North Pacific Ocean, ranging from the Bering Sea and Aleutian Islands to the Sea of Okhotsk, Japan, and South Korea in the west, and to the Gulf of Alaska and south to central Baja California in the east (a waif has been recorded in the central Pacific near the

⁴ Palsson, W. A., S. Hoffmann, P. Clarke, and J. Beam. 2003. Results from the 2001 transboundary trawl survey of the southern Strait of Georgia, San Juan Archipelago and adjacent waters, 109 p. Wash. Dep. Fish Wildl., Mill Creek, WA. [Available at http://wdfw.wa.gov/publications/01044/wdfw01044.pdf.]




Figure 3

Fishes of the Salish Sea: (A) spotted ratfish (*Hydrolagus colliei*), (B) salmon shark (*Lamna ditropis*), and (C) white sturgeon (*Acipenser transmontanus*). © Joseph R. Tomelleri.

Hawaiian Archipelago). It is common off British Columbia, Washington, and Oregon, and in the straits of Juan de Fuca and Georgia, but this species is rarely seen in the San Juan Islands and Puget Sound, where it is represented by fewer than a half dozen verifiable records: between Eagle Point and Cattle Point on San Juan Island, in Rolling Bay (Bainbridge Island), and in Elliot Bay near Seattle. It is usually found offshore in continental waters to depths of 792 m, but it also ranges into shallow water just off beaches, occurring either singly or in schools or feeding aggregations of several individuals. (Clemens and Wilby, 1961; Miller and Borton, 1980; Castro, 1983; Ebert, 1992, 2003; Nakano and Nagasawa, 1996; Nagasawa, 1998; Compagno, 2001; Hulbert and Rice⁵; Hulbert et al., 2005; Weng et al., 2005, 2008; Stevenson et al., 2007; Goldman and Musick, 2008)

CARCHARHINIFORMES

GROUND SHARKS

Scyliorhinidae

Cat sharks

Apristurus brunneus (Gilbert, 1892) Brown cat shark

The brown cat shark is restricted to the eastern North Pacific Ocean, where it extends from southeast Alaska at Icy Point to central Baja California, inhabiting water as shallow as 33 m but generally preferring greater depths to a maximum of 1306 m. It is usually associated with soft muddy or sandy bottoms, but juveniles are sometimes taken in mid-water well off the substrate. Although it is relatively common in the southern Strait of Georgia and throughout Puget Sound (including Hood Canal), this species is rare everywhere else in the Salish Sea. There are no known records from the Strait of Juan de Fuca, and, in the San Juan Archipelago, there is only a single capture of three specimens off San Juan Island in May 1966. (Gilbert and Thompson, 1905; Kincaid, 1919; DeLacy and Chapman, 1935; Roedel and Ripley, 1950; Roedel, 1951; Clemens and Wilby, 1961; Miller and Borton, 1980; Compagno, 1984; Lamb and Edgell, 1986, 2010; Ebert, 2003; Stevenson et al., 2007)

Triakidae

Hound sharks

Triakis semifasciata Girard, 1855a

Leopard shark

Endemic to the eastern North Pacific Ocean, the leopard shark is relatively common between Coos Bay, Oregon, and Mazatlán, Mexico, including the Gulf of California. It is most often encountered at depths less than 40 m. This species is represented in the Salish Sea by a single known specimen, a 170-cm female captured in 2 m of

water in Samish Bay, just south of Bellingham, Washington, in September 2007. (Talent, 1976, 1985; Compagno, 1984; Smith and Abramson, 1990; Cailliet, 1992; Ackerman et al., 2000; Ebert, 2003; Hopkins and Cech, 2003; Farrer, 2009; Love, 2011; Pietsch et al., 2012)

Carcharhinidae

Requiem sharks

Prionace glauca (Linnaeus, 1758)

Blue shark

The blue shark has perhaps the greatest geographic range of any elasmobranch and one of the broadest distributions of any marine vertebrate. It can be found almost anywhere in tropical and temperate waters from the surface down to a depth of at least 812 m, but it is most abundant from the surface to depths of more than 200 m. Although typically an oceanic species, it often ventures inshore, especially at night, and is sometimes found off oceanic islands or in areas with a narrow continental shelf. In the eastern Pacific, it ranges from Kodiak Island to Chile, including the Gulf of California, but it is extremely rare, if not absent, within the confines of the inland seas of Washington and British Columbia. The only record in the Salish Sea was published in 1881 by Jordan and Gilbert: "the jaws of an adult taken near Seattle are in the Museum of the University of Washington Territory." But no physical evidence to support this claim can now be found, and the very few subsequent indications of the presence of the blue shark in the Salish Sea are most likely based on this single, most likely, erroneous record. (Jordan and Gilbert, 1881c, 1881d; Jordan and Starks, 1895; Kincaid, 1919; Compagno, 1984; Harvey, 1989; Last and Stevens, 1994; Ebert, 2003; Stevenson et al., 2007; Nakano and Stevens, 2008)

HEXANCHIFORMES

SIXGILL SHARKS

Hexanchidae

Cow sharks

Hexanchus griseus (Bonnaterre, 1788)

Bluntnose sixgill shark

Widely distributed in tropical and temperate waters of all three major oceans of the world, including the Mediterranean Sea, the bluntnose sixgill shark is found primarily on continental and insular shelves and upper slopes, from the surface down to a depth of at least 2500 m. In the eastern North Pacific, it ranges from the Aleutian Islands to the tip of Baja California and farther south to Chile. For such a large elasmobranch (attaining a maximum length of about 4.82 m), it is surprisingly common in the Salish Sea. Collections and sightings have been made in the Strait of Juan de Fuca, in the Strait of Georgia, from the San Juan Islands, and throughout Puget Sound from off Bellingham, Everett, and Seattle to Commencement Bay near Tacoma and in Hood Canal, Colvos Passage, and Hale Passage. It has been listed as a species of spe-

⁵ Hulbert, L. B., and S. D. Rice. 2002. Salmon shark, *Lamna ditropis*, movements, diet, and abundance in the eastern North Pacific Ocean and Prince William Sound, Alaska, x + 40 p. Exxon Valdez Oil Spill Restoration Project Final Report (Restoration Project 02396), NMFS Auke Bay Laboratory, Juneau, AK. [Available at http://www.arlis.org/docs/vol1/52953248.pdf.]

cial concern by the Government of Canada. (Jordan and Gilbert, 1880p; Miller and Greenfield, 1965; Compagno, 1984; Ebert, 1986a, 1986b, 1990, 2003; Last and Stevens, 1994; Gilbert and Williams, 2002; Stevenson et al., 2007; Gaydos and Brown, 2009)

Notorynchus cepedianus Broadnose sevengill shark (Péron, 1807)

Widely distributed primarily in temperate oceans and seas around the world, the broadnose sevengill shark is found mainly in shallow, inshore, coastal waters, including bays and estuaries, out onto the continental shelf at depths of at least 136 m. Although often found over sandy and mud bottoms, it seems to prefer rocky reef habitats where kelp beds thrive. In the eastern North Pacific, it ranges from southeast Alaska to Baja California, including the Gulf of California, but it is exceedingly rare within the restricted waters of the Salish Sea. It was first recorded from southern Puget Sound in 1863 by Gill, on the basis of the jaws of a specimen "presented at Nisqually to one of the representatives of the Exploring Expedition under Commodore Wilkes." Although physical evidence of Gill's specimen no longer exists, a 1.2-mlong female in the University of Washington Fish Collection from off South Beach, just south of Point Roberts in the Strait of Georgia, taken at a depth of 120 to 160 m, appears to be the only verifiable record in the Salish Sea. There are additional records from the southern Strait of Georgia, particularly in the vicinity of Pender Island, and one from south Puget Sound, off Walker Park, Hammersley Inlet, just east of Shelton. This species was previously known as Notorynchus maculatus. (Gill, 1863, 1864b; Jordan and Gilbert, 1881d; Compagno, 1984; Ebert, 1986b, 1989, 1990, 2003; Last and Stevens, 1994; Stevens and Last, 1998; Gilbert and Williams, 2002)

SQUALIFORMES

DOGFISH SHARKS

Squalidae

Dogfish sharks

Squalus suckleyi (Girard, 1855a) Pacific spiny dogfish

The Pacific spiny dogfish is endemic to the North Pacific Ocean, occupying a wide depth range from very shallow in some areas down to depths of at least 1236 m. Its range extends from Korea and Japan, north to Kamchatka, the Sea of Okhotsk, and Sakhalin Island, east across the Bering Sea and the Aleutian Islands to the Gulf of Alaska, British Columbia, and Washington, and farther south to southern Baja California. In the eastern Pacific, it is extremely common off British Columbia and Washington but declines in abundance off the Oregon and California coasts. It can be found almost anywhere throughout the Salish Sea at depths ranging from the surface to more than 250 m. This species was previously

known as *Squalus acanthias* Linnaeus, 1758 (a valid species not found in the North Pacific). (Jordan and Gilbert, 1881c, 1881d; Kincaid, 1919; DeLacy and Chapman, 1935; Compagno, 1984; Ketchen, 1986; Saunders and McFarlane, 1993; Last and Stevens, 1994; Stevens and Last, 1998; Gilbert and Williams, 2002; Ebert, 2003; Stevenson et al., 2007; Palsson, 2009; Ebert et al., 2010; Veríssimo et al., 2010)

Somniosidae

Sleeper sharks

Somniosus pacificus Pacific sleeper shark Bigelow and Schroeder, 1944

The Pacific sleeper shark is restricted to the North Pacific Ocean, extending from Japan, along the Siberian coast and across the Bering Sea, to Alaska and south to Baja California. It is extremely rare in the Salish Sea, with less than a half dozen sightings. It was first recorded but not collected by Jordan and Gilbert in 1881, on the basis of "a specimen 8 feet in length seen by us at Victoria." A stuffed specimen from Seattle "in the Museum of the Young Naturalists' Society" was later recorded by Jordan and Starks. Additional published records include sightings in the San Juan Islands and off Comox in the Strait of Georgia. Typically a benthic species, it is usually found hovering over the bottom at depths ranging from 240 to 2000 m, but sometimes comes to the surface, even occasionally entering the intertidal. (Jordan and Gilbert, 1881c, 1881d; Jordan and Starks, 1895; Bigelow and Schroeder, 1948; Gotshall and Jow, 1965; Compagno, 1984; Ebert et al., 1987; Last and Stevens, 1994; Gilbert and Williams, 2002; Ebert, 2003; Yano et al., 2004; Stevenson et al., 2007)

SQUATINIFORMES

ANGEL SHARKS

Squatinidae

Angel sharks

Squatina californica Ayres, 1859

Pacific angel shark

The Pacific angel shark, a cold- to warm-temperate species restricted to the eastern Pacific Ocean, extending from southeastern Alaska to the Gulf of California and from off Ecuador to southern Chile, inhabits primarily the continental shelf at depths ranging from 3 to 100 m but may occasionally be found at depths of 183 m or more. It is often found in shallow bays, in estuaries, and around rocky reefs and kelp forests. Although primarily a benthic species, it has been reported to occur in mid-water at depths of 15-91 m off the bottom. It is extremely rare in the Salish Sea, known only from a single individual collected "near Seattle" in October 1931. (Schultz et al., 1932; Schultz and DeLacy, 1935; Miller and Borton, 1980; Compagno, 1984; Cailliet et al., 1992; Stevens and Last, 1998; Fouts and Nelson, 1999; Gilbert and Williams, 2002; Ebert, 2003)

TORPEDINIFORMES

ELECTRIC RAYS

Torpedinidae

Torpedo electric rays

Torpedo californica Ayres, 1855b

Pacific electric ray

The Pacific electric ray is found only in the North Pacific, from Japan in the west, and extending from northern British Columbia at Graham Island to Magdalena Bay, Baja California, in the east. It is most commonly found at depths of 3-30 m, but in southern parts of its range it occurs at much greater depths, down to at least 274 m. In the inland waters of the Salish Sea, records include collections and sightings from off Cape Flattery and Tatoosh Island near the mouth of the Strait of Juan de Fuca; off Cherry Point in the southern Strait of Georgia; from off Bellingham and Everett; throughout most of Puget Sound, including Admiralty Inlet, Port Ludlow, Hood Canal, Port Orchard, central Puget Sound; and in the South Sound, from off Tacoma and in Case and Carr Inlets. Three divers are said to have been shocked by this fish in 1972 off Seahurst Park, Burien, Washington. (Crawford, 1927b; DeLacy and Chapman, 1935; Bray and Hixon, 1978; Miller and Borton, 1980; Compagno, 1984; Last and Stevens, 1994; Stevens and Last, 1998; Neer and Cailliet, 2001; Gilbert and Williams, 2002; Ebert, 2003)

RAJIFORMES

SKATES

Rajidae

Skates

Bathyraja interrupta (Gill and Townsend, 1897)

Bering skate

Ranging from the Bering Sea and eastern Aleutian Islands through the Gulf of Alaska to the Strait of Georgia, and found over soft bottoms at depths of 26–1050 m, the Bering skate is known in the Salish Sea from a single specimen trawled off the bottom at a depth of 183 m on the west side of Boundary Bay in the southern Strait of Georgia. This species was previously considered to be synonymous with the sandpaper skate, *Bathyraja kincaidii* (Garman, 1908), but recent unpublished molecular work has confirmed its validity. (Garman, 1908, 1913; Eschmeyer and Herald, 1983; Ishihara and Ishiyama, 1985; Allen and Smith, 1988; Ebert, 2003; Stevenson, 2004; Love et al., 2005; Stevenson et al., 2007)

Bathyraja kincaidii (Garman, 1908) Sandpaper skate

Ranging from southeastern Alaska to northern Baja California and preferring soft bottoms, at depths of 18–500 m, the sandpaper skate was originally described in 1908 from a specimen collected at Friday Harbor, San Juan Island, and first recorded in British Columbia waters in 1936, on the basis of a specimen taken in Trincomali Channel, near Porlier Pass, in the southern Strait of

Georgia. Additional material has since been collected off Neah Bay, off Protection Island, and west of McArthur Bank in the Strait of Juan de Fuca; between Skipjack Island and Turn Point, and northwest of Barnes Island, in the San Juan Archipelago; in Burrows Bay (Skagit County); and off Point Roberts in the southern Strait of Georgia. This species was previously considered to be synonymous with the Bering skate, *Bathyraja interrupta* (Gill and Townsend, 1897), but recent unpublished molecular work has confirmed its validity. (Garman, 1913; Schultz and DeLacy, 1935; Ebert, 2003; Love et al., 2005; Stevenson et al., 2007; Love, 2011)

Beringraja binoculata (Girard, 1855a) Big skate

The big skate ranges from the southeastern Bering Sea and eastern Aleutian Islands, at least as far west as Unalaska, to central Baja California at Cedros Island and the Gulf of California. Although rare south of Point Conception, California, it is one of the most common skates in the Salish Sea, exceedingly abundant almost everywhere on soft bottoms, typically at depths of 2–100 m. This species has occasionally been confused with the starry skate, *Raja stellulata* Jordan and Gilbert, 1880c, and the Alaska skate, *Bathyraja parmifera* (Bean, 1881b) (see "Comments," p. 72). (Suckley, 1860; Jordan and Gilbert, 1881c, 1881d; Jordan and Starks, 1895; Evermann and Goldsborough, 1907; Schultz and DeLacy, 1935; Miller and Borton, 1980; Ebert, 2003; Stevenson et al., 2007; Love, 2011; Ishihara et al., 2012)

Raja inornata California skate Jordan and Gilbert, 1881f

In sharp contrast to its close relative the big skate described above, the California skate is extremely rare in the Salish Sea, known only from a single specimen collected by Charles H. Gilbert in 1891 off Cape Flattery just inside the mouth of the Strait of Juan de Fuca. This locality also marks the northernmost extent of its range—from there it extends south to southern Baja California and the Gulf of California. It is generally found on soft bottoms, inshore and in shallow bays, at depths of 13–120 m, but occasionally taken as well in much deeper water, exceeding 1600 m. (Gilbert, 1896c; Schultz and DeLacy, 1935; Miller and Lea, 1972; Pearcy et al., 1982; Eschmeyer and Herald, 1983; Ebert, 2003; Love et al., 2005; Love, 2011)

Raja rhina Jordan and Gilbert, 1880h Longnose skate

A deep-dwelling species, occupying soft bottoms at depths of 9–1294 m, but more often between 50 and 200 m, the longnose skate ranges from the southeastern Bering Sea and eastern Aleutian Islands to southern Baja California at Punta San Juanico and the Gulf of California

nia. In the Salish Sea, it is exceedingly abundant and may be found in deep water almost anywhere throughout the straits of Georgia and Juan de Fuca, in and around the San Juan Archipelago, and the full length of Puget Sound, including Hood Canal. (Jordan and Gilbert, 1881c, 1881d; Starks and Morris, 1907; Starks, 1911; Kincaid, 1919; Schultz and DeLacy, 1935; Miller and Borton, 1980; Stevenson et al., 2007)

ACIPENSERIFORMES

STURGEONS

Acipenseridae

Sturgeons

Acipenser medirostris Ayres, 1854

Green sturgeon

The green sturgeon, perhaps the most widely distributed member of the family Acipenseridae, is found in nearshore marine waters throughout the eastern North Pacific Ocean, ranging from the Bering Sea and Gulf of Alaska to Washington and Oregon, and as far south as Ensenada on the Baja California peninsula. Asian records of this species—reported from Taiwan, Korea, Peter the Great Bay, Hokkaido, Sakhalin Island, and the Amur River—most likely represent the closely related Sakhalin sturgeon, Acipenser mikadoi. In marine habitats of the eastern North Pacific, the green sturgeon is best known from southern British Columbia, the west coast of Vancouver Island, and Willapa Bay, Washington, but it is rarely found in the Salish Sea. The earliest indication of its presence here was published in 1900 by Richard Rathbun in his "review of the fisheries in the contiguous waters of the state of Washington and British Columbia," but since then there have been fewer than two dozen records. In the late 1970s, two specimens were observed, but apparently not collected, inside Dungeness Spit at the eastern end of the Strait of Juan de Fuca. Additional specimens have since been recorded from the Strait of Juan de Fuca, including in Discovery Bay and off Victoria, as well as in the Fraser River and northern end of the Strait of Georgia. It has been listed as threatened in northern parts of Puget Sound under the U.S. Federal Endangered Species Act and a species of special concern by Canada's Committee on the Status of Endangered Wildlife and Species at Risk Public Registry. (Rathbun, 1900; Kincaid, 1919; Fowler, 1923; Clemens and Wilby, 1946; Moyle, 2002; Wydoski and Whitney, 2003; Adams et al., 2007; Benson et al., 2007; Colway and Stevenson, 2007; Erickson and Hightower, 2007; Heppell, 2007; Lindley et al., 2008)

Acipenser transmontanus Richardson, 1836 (Fig. 3C)

White sturgeon

In marine habitats, the white sturgeon ranges from the northern Gulf of Alaska to Ensenada, Mexico, but it apparently spawns only in large rivers from the Sacramento–San Joaquin system northward. At present, self-sustaining

spawning populations are known only in the Sacramento, Columbia, and Fraser rivers. In 1866, John Keast Lord, a naturalist for the North American Boundary Commission, was the first to indicate its presence in the Salish Sea, describing its biology and exploitation by Native Americans along the Fraser River. Since then, it has been recorded numerous times in the Strait of Georgia and the Fraser River estuary, throughout the Strait of Juan de Fuca, near Port Susan in the tidal waters of the Stillaguamish River, off Port Orchard and Seattle, and from southern Puget Sound, including Hood Canal. It has been listed as endangered in British Columbia by Canada's Committee on the Status of Endangered Wildlife and Species at Risk Public Registry. (Lord, 1866; Jordan and Gilbert, 1881c, 1881d; Rathbun, 1900; Kincaid, 1919; Stevens and Miller, 1970; Haw and Buckley, 1971; Miller and Borton, 1980; Wang, 1986; Emmett et al., 1991; Schaffter, 1997; Moyle, 2002; Wydoski and Whitney, 2003)

ANGUILLIFORMES

EELS

Nemichthyidae

Snipe eels

Nemichthys scolopaceus Richardson, 1848

Slender snipe eel

The snipe eel is the most common and geographically widespread of all the nemichthyids. Primarily a mesopelagic species, it is found occasionally at the surface and to depths as great as 4337 m. It ranges throughout tropical and temperate waters of the Atlantic Ocean between about 55° N and 50° S, including in the Caribbean, eastern Gulf of Mexico, and Mediterranean Sea; the Indian Ocean from the Arabian Sea and Bay of Bengal south to about 50° S; the western Pacific from Japan to New Zealand; and the eastern Pacific from the Gulf of Alaska to southern Chile, including the Gulf of California. But in the Salish Sea, which offers very little deepwater habitat, it is quite rare. Since this species was first recorded in 1881 (as Nemichthys avocetta) by Jordan and Gilbert, from the harbor of Port Gamble, Washington, only a very few specimens have been mentioned. The second known specimen was reported by Jordan in 1896, found on the beach at Beacon Hill, near Victoria; the third was reported by Gilbert in 1904—a 71-cm specimen taken during the summer of 1898, off Waldron Island in the southern part of the Strait of Georgia, "swimming on the surface of the water like a snake." In February 2007, a 67-cm specimen was found on a dock at the Port Washington Marina in Bremerton, Washington, but whether the fish was actually resident there or brought in by someone from elsewhere is unknown. (Jordan and Gilbert, 1881a, 1881c, 1881d; Jordan, 1896; Gilbert, 1904; Peden, 1974; Nielsen and Smith, 1978; Nielsen, 1984; Smith and Nielsen, 1989; Wippelhauser et al., 1996; Smith, 1999, 2003; Smith and Tighe, 2002; Moore et al., 2003; Bilecenoglu et al., 2006)

CLUPEIFORMES

HERRINGS

Engraulidae

Anchovies

Engraulis mordax Girard, 1854a

Northern anchovy

The northern anchovy ranges from the Queen Charlotte Islands in northern British Columbia to Cape San Lucas, Baja California, with a center of abundance from San Francisco to Magdalena Bay and a few records off La Paz at the southernmost end of the Gulf of California. Primarily a coastal, nearshore species, it is usually found on or near the surface but known also to occupy depths greater than 200 m. It is present throughout the Salish Sea, with verifiable records in both straits, in the San Juan Islands, off Bellingham and Everett, and throughout most of Puget Sound from Admiralty Inlet to Olympia, including Hood Canal. (Suckley, 1860; Schultz and DeLacy, 1935; Kramer and Ahlstrom, 1968; Miller and Borton, 1980; Laroche and Richardson, 1983; Methot and Lo⁶; Whitehead, 1988; Burridge, 2002; Penttila⁷; Miller and Kendall, 2009)

Clupeidae

Herrings

Alosa sapidissima (Wilson, 1811)

American shad

A widely distributed, anadromous species, the American shad is native to the Atlantic coast of North America, from the St. Lawrence River and Nova Scotia southward to central Florida, often entering streams and rivers. Introductions in the Gulf of Mexico have apparently failed, but similar efforts along the Pacific coast by way of the Sacramento River, California, in 1871 (with subsequent shipments by the U.S. Fish Commission in 1873 and 1876-1880) were highly successful—the population soon spreading to other waters along the coast of the Pacific Northwest, with reports of mature fish in the Columbia River by 1876. Additional introductions were made in the Columbia River in 1885 and 1886. The species is now found from Kamchatka to Kodiak Island and British Columbia and south to Todos Santos Bay, Baja California. First caught in Puget Sound in August 1882, it has remained relatively uncommon, reported occasionally from the straits of Juan de Fuca and Georgia, the San Juan Islands, and Bellingham Bay and throughout most of Puget Sound south to the Tacoma Narrows and off Olympia, including Hood Canal. In freshwater, it is most abundant in the Fraser, Skagit, Stillaguamish, Snohomish, and Nooksack rivers. (Swan, 1883; Welander, 1940; Wendler⁸; Cheek, 1968; Dodson et al., 1972; Leggett and Whitney, 1972; Whitehead, 1985; Melvin et al., 1986; Quinn and Adam, 1996; Moyle, 2002; Wydoski and Whitney, 2003; Pearcy and Fisher, 2011; Hasselman et al., 2012)

Clupea pallasii Valenciennes, 1847 Pacific herring

The Pacific herring is widely distributed in the northern hemisphere: in the Arctic, from the White Sea eastward to the Chukchi and Beaufort seas; in the western Pacific from Anadyr Bay to the east coast of Kamchatka and the Aleutian Islands and south to Japan and the west coast of Korea; and in the eastern Pacific from Alaska, southward to San Diego and northern Baja California. A pelagic schooling species, it is commonly found in coastal and offshore regions at the surface to a depth of 250 m. The earliest Salish Sea record was made by John Keith Lord, who sent two skins to the British Museum in 1866 that were subsequently recorded (as Clupea mirabilis) by Albert Günther. Adults of this species are extremely abundant and widespread in bays and inlets throughout the Salish Sea. (Lord, 1866; Günther, 1868; Haist and Stocker, 1985; Hammond, 1887; Rounsefell, 1930; Fitch and Lavenberg, 1975; Miller and Borton, 1980; Morrow, 1980; Whitehead, 1985; Swift et al., 1993; Penttila⁷; Gaydos and Brown, 2009)

Sardinops sagax (Jenyns, 1842) Pacific sardine

The Pacific sardine ranges from southern Japan and Kamchatka, east to southeastern Alaska, and south to Cape San Lucas, Baja California, and throughout the Gulf of California. Although first reported in Puget Sound in 1892, this species is rarely found in the Salish Sea—verifiable records are few, and it has never been established that it spawns here. Fewer than a dozen specimens each have been reported from the following localities: the Strait of Juan de Fuca and southern Strait of Georgia, the San Juan Islands, off Everett and Port Orchard, and Hood Canal. Nearly all that is known about the biology of this species is based on studies conducted off California. (Collins, 1892; Hubbs, 1929; Clark, 1935; Hildebrand, 1946; Svetovidov, 1952, 1963; Ahlstrom and Kramer, 1957; Miller and Lea, 1972; Fitch and Lavenberg, 1975; Whitehead, 1985; Parrish et al., 1989; Javor et al., 2011)

CYPRINIFORMES

CARPS

Cyprinidae

Carps and minnows

Cyprinus carpio Linnaeus, 1758

Common carp

The common carp is primarily a freshwater species, widely introduced around the world, although it is Asi-

⁶ Methot, R. D., and N. C. H. Lo. 1987. Spawning biomass of the northern anchovy in 1987. SWFC Admin. Rep., La Jolla, California, LJ-87-14, 46 p.

⁷ Penttila, D. 2007. Marine forage fishes in Puget Sound. Puget Sound Nearshore Partnership Report 2007-03, Seattle District, U.S. Army Corps of Engineers, Seattle, WA, vi + 23 p

⁸ Wendler, H. O. 1967. The American shad of the Columbia River

with a recommendation for management of the fishery, 22 p. Wash. Dep. Fish., Olympia, WA.

atic in origin. It was introduced as a food fish in many parts of the United States, especially in the years following the Civil War, and initially into Idaho, Oregon, and Washington in 1882. By 1894, it was well established in the lower Columbia River, but it has proved to be detrimental to native fish populations and has never become popular in our region, either as food or as a sport fish. It can now be found in lakes, ponds, reservoirs, rivers, and streams throughout the United States and across southern Canada from the St. Lawrence Valley to brackish water of the lower Fraser River. Its presence in the Salish Sea is based on a single specimen taken in June 1946 in brackish water off Point Grey near Vancouver and on what has been described as an "anomalous occurrence" in July 1967 of 13 juvenile specimens collected with a surface trawl in low salinity waters at the southern end of the Strait of Georgia between the mouth of the Fraser River and Saturna Island. These few records support the notion of carp dispersal and colonization of streams through short distances of salt water. (Carl et al., 1959; Barraclough and Robinson, 1971; Balon, 1995; Moyle, 2002; Wydoski and Whitney, 2003; Kottelat and Freyhof, 2007)

ARGENTINIFORMES

MARINE SMELTS

Bathylagidae

Deepsea smelts

Leuroglossus schmidti Rass, 1955 Northern smoothtongue

The northern smoothtongue is widespread around the northern parts of the Pacific Rim, from Northern Honshu, Japan, through the Okhotsk and Bering seas and the Gulf of Alaska and to British Columbia as far south as Vancouver Island. Although generally labeled a mesopelagic species-most commonly distributed at depths between 200 and 1000 m—juveniles and adults have been collected at various times near the surface, in depths less than 15 m, even during daylight hours. Such shallowwater occurrences have been recorded from Glacier Bay, Gulf of Alaska, and also in the Strait of Georgia where juveniles and adults are generally distributed throughout, from Hernando Island southeast to the 49th parallel. There are no known records farther south in the San Juan Islands and in Puget Sound, or in the Strait of Juan de Fuca. (Barraclough⁹; Borodulina, 1968; Peden, 1981c; Dunn, 1983; Mason and Phillips, 1985; Matarese et al., 1989; Moser and Ahlstrom, 1996; Sobolevsky and Sokolovskaya, 1996; Abookire et al., 2002)

OSMERIFORMES

FRESHWATER SMELTS

Osmeridae

Smelts

Allosmerus elongatus (Ayres, 1854) Whitebait smelt

The whitebait smelt ranges in shallow waters from the outer coast of Vancouver Island to San Francisco Bay, with a highly questionable record from farther south off San Pedro, California (a single specimen that may have been released as live bait). It is rare in the Salish Sea, but there are a number of verifiable records at several localities within the Strait of Juan de Fuca, including Neah Bay, off Sail Rock, and in Clallam and Sequim bays, as well as in East Sound in the San Juan Islands. There are no known occurrences in the Strait of Georgia or in Puget Sound. (Hubbs, 1925; Shelford et al., 1935; Smith, 1936; McAllister, 1963; Miller and Borton, 1980; Matarese et al., 1989; Moyle, 2002)

Hypomesus pretiosus (Girard, 1854c) Surf smelt

The surf smelt ranges from the north side of the Alaska Peninsula at Izembek Bay and the Gulf of Alaska south to Long Beach, California. Based on numerous published records, it is widely distributed throughout the southern part of the Salish Sea: from Burrard Inlet at the southern end of the Strait of Georgia, off Port Angeles and Dungeness at the eastern end of the Strait of Juan de Fuca, in and around the San Juan Islands, and south throughout most of Puget Sound as far south as Olympia. Areas of high abundance, apparently associated with established spawning grounds, are found in Birch, Bellingham, and Samish bays; in and around the San Juan Islands, Fidalgo Bay, Crescent Harbor, and Penn Cove; off the northern end and eastern margin of Camano Island; off Kilisut Harbor; Liberty Bay; off West Point and in Shilshole Bay; off the west coast of Bainbridge Island; in Dyes and Sinclair inlets; around Harbor Island and in the Duwamish waterway; at the southern end of Hood Canal off Hoodsport and along the shores of The Great Bend; and in Henderson, Budd, and Totten inlets. (Swan, 1881a; Hubbs, 1925; McAllister, 1963; Fitch and Lavenberg, 1975; Lee et al., 1980; Miller and Borton, 1980; Morrow, 1980; Matarese et al., 1989; Moyle, 2002; Penttila⁷)

Mallotus villosus (Müller, 1776) Capelin

The capelin is a circumboreal species, widespread throughout the northern part of the Pacific Rim, extending from Korea, Japan, and the Sea of Okhotsk and across southern Arctic Canada to Cape Cod in the western North Atlantic. In the eastern Pacific, it ranges from the Gulf of Alaska and the Aleutian Islands to Barkley Sound on the outer coast of Vancouver Island, but it very rarely enters the Salish Sea. The only verifiable record is

⁹ Barraclough, W. E. 1967. Number, size, and food of larval and juvenile fish caught with an Isaacs-Kidd trawl in the surface waters of the Strait of Georgia, April 25–29, 1966. Fish. Res. Bd. Can. Manuscr. Rep. Ser. 926, 79 p. [Available at http://www.dfo-mpo.gc.ca/Library/30481.pdf.]

an observation of 50 or more individuals apparently occupying a spawning ground on the west side of Sequim Bay at the eastern end of the Strait of Juan de Fuca. It is usually found in shallow coastal waters but known to occupy depths of 80 m or more. (Hubbs, 1925; McAllister, 1963; Miller and Borton, 1980; Pahlke, 1985; Stergiou, 1989; Carscadden et al., 1994; Naumenko, 1996; Hay, 1998; Brown, 2002; Doyle et al., 2002; Moyle, 2002)

Spirinchus starksi (Fisk, 1913) Night smelt

The night smelt is restricted to the eastern North Pacific Ocean from the southeastern Gulf of Alaska at Shelikof Bay to Southern California off Point Arguello. Its presence in the Salish Sea is based on six specimens, all collected in the eastern Strait of Juan de Fuca: a single individual collected in May 2003 in Discovery Bay and five more taken in July 2011 just to the west off Green Point, Washington. Usually found in near-surface waters and spawning in the surf at night, it is known to occupy depths of at least 128 m. (Dryfoos, 1961; McAllister, 1963; Fitch and Lavenberg, 1971; Matarese et al., 1989; Coad, 1995; Fritzsche and Cavanagh, 1995; Saruwatari et al., 1997; Moyle, 2002; Paquin et al., 2014)

Spirinchus thaleichthys (Ayres, 1860a) Longfin smelt

The longfin smelt, an anadromous, shallow-water species, is found only in the eastern North Pacific Ocean, ranging from the west side of Kodiak Island in the Gulf of Alaska to Monterey Bay, California. It is relatively common and widespread throughout the Salish Sea, represented by published and otherwise well-documented records in the straits of Juan de Fuca and Georgia, the San Juan Islands, Bellingham Bay, and the full length of Puget Sound from Admiralty Inlet to Olympia, including Hood Canal. (Hubbs, 1925; Schultz and Chapman, 1934; Dryfoos, 1961, 1965; McAllister, 1963; Morrow, 1980; Stevens and Miller, 1983; Matarese et al., 1989; Chigbu and Sibley, 1994, 1998; Moyle, 2002; Wydoski and Whitney, 2003; Penttila⁷; Maslenikov et al., 2013)

Thaleichthys pacificus (Richardson, 1836) Eulachon

The eulachon is found only in the eastern North Pacific Ocean, ranging from the Bering Sea west of St. Matthew Island to off Kuskokwim Bay and the Nushagak River, off Bowers Bank and the central Aleutian Islands, through the coastal Gulf of Alaska, and south to central California at Point Conception. An anadromous species found in shallow to moderately deep waters, it is common but found sporadically throughout the Salish Sea: from the eastern end of the Strait of Juan de Fuca, from Cape Lazo to Point Roberts in the Strait of Georgia, in and around the San Juan Islands, and from Camano Is-

land south to Carr Inlet and Commencement Bay off Tacoma in Puget Sound. In March 2010, the National Marine Fisheries Service listed southern eulachon (populations in Washington, Oregon, and California) as threatened under the Endangered Species Act. It is listed as endangered in British Columbia by Canada's Committee on the Status of Endangered Wildlife and Species at Risk Public Registry. (Swan, 1881b; Hubbs, 1925; McAllister, 1963; Morrow, 1980; Stevens and Miller, 1983; Wang, 1986; Matarese et al., 1989; Chigbu and Sibley, 1994; Hay, 1998; Moyle, 2002; Wydoski and Whitney, 2003; Shaffer et al., 2007; Gaydos and Brown, 2009)

SALMONIFORMES

TROUTS

Salmonidae

Trouts and salmons

Oncorhynchus clarkii (Richardson, 1836)

Cutthroat trout

The cutthroat trout is confined to the eastern North Pacific Ocean, from the Kenai Peninsula, Gulf of Alaska, southward along the Pacific coast of southeast Alaska to British Columbia, Washington, and Oregon (generally within 145 km, or 90 mi, of the coast and usually much closer), and farther south to the Eel River in northern California. It is widely distributed in the lower Columbia River and in most all coastal and Salish Sea drainages. This species was previously known as *Salmo clarkii*. (Morrow, 1980; Smith and Stearley, 1989; Behnke, 1992, 2002; Coad, 1995; Moyle, 2002; Wydoski and Whitney, 2003; Quinn, 2005)

Oncorhynchus gorbuscha (Walbaum, 1792)

Pink salmon

The pink salmon is common throughout the North Pacific and Bering Sea to about 40° N, from northern Japan and North Korea to the Arctic drainages of Siberia (as far west as the Lena River), and from the Bering Strait, east to the Mackenzie River, British Columbia, and south to the Sacramento River, California. Successful introductions have been made in the upper Great Lakes, but attempts in Atlantic drainages of North America have failed. Several introductions into rivers tributary to the White and Barents seas of northern Europe have succeeded, with the stocks now maintained by both natural spawning and additional stocking; they are well established in rivers from the Ob (Russia) to Finmark (Norway), with some straying farther south. The species is common throughout the Salish Sea. In Puget Sound, the largest runs occur in the Stillaguamish, Skagit, Snohomish, Puyallup, and Nooksack watersheds. (Craig and Haldorson, 1986; Emmett et al., 1991; Heard, 1991; Behnke, 2002; Moyle, 2002; Wydoski and Whitney, 2003; Quinn, 2005)

Oncorhynchus keta (Walbaum, 1792) Chum salmon

Widely distributed in the North Pacific, the chum salmon ranges from southern Japan (Kyushu Island), Korea, and Kamchatka to the Arctic coast of Siberia (as far west as the Lena River), east to the Beaufort Sea and Yukon River in Alaska, and south to the Sacramento River, northern California, with strays as far south as Del Mar near the Mexican border. Several attempts have been made to introduce this species into rivers tributary to the White and Barents seas of northern Europe, but all have been unsuccessful. In British Columbia and Washington, it is found in all coastal drainages, throughout the Salish Sea, and up the Columbia River to the Wind River, just upstream from the Bonneville Dam. Because of its sensitivity to human activities and natural events, the summer run in Hood Canal has been listed as threatened under the Federal Endangered Species Act. (Bakkala, 1970; Morrow, 1980; Coad, 1995; Behnke, 2002; Moyle, 2002; Wydoski and Whitney, 2003; Quinn, 2005; Gaydos and Brown, 2009)

Oncorhynchus kisutch (Walbaum, 1792) Coho salmon

The coho salmon is common throughout the North Pacific and Bering Sea to about 40° N, from Korea, northern Japan, and Kamchatka to Arctic Alaska and south to Monterey Bay, California, with strays as far south as Chamalu Bay, Baja California. Introductions in the Great Lakes have been successful, particularly in Lake Michigan. It has also been introduced into the northern rivers of France where it is has been moderately successful. Spawning adults are found in most streams of the lower Columbia River drainage, in Washington and British Columbia coastal drainages, and all the larger rivers and streams of the Salish Sea. In the Strait of Georgia and Puget Sound, it has been listed as a species of concern by the U.S. Fish and Wildlife Service. (Buckley and Haw, 1978; Craig and Haldorson, 1986; Sandercock, 1991; Behnke, 2002; Moyle, 2002; Wydoski and Whitney, 2003; Quinn, 2005; Gaydos and Brown, 2009)

Oncorhynchus mykiss (Walbaum, 1792) Steelhead

The steelhead is widely distributed in the North Pacific, from northern Japan to Kamchatka, the Bering Sea, and coastal waters and drainages of Alaska and south to northern Baja California (anadromous populations now extend only as far south as Los Angeles County, California). Introduced in temperate waters throughout the world, the nonmigratory or inland strain of this species (rainbow trout) is now widely distributed far beyond its historical range through extensive stocking into lakes and streams of the Pacific Northwest and other parts of the United States. In British Columbia and Washington, it is present in most coastal streams, the lower Columbia

River, and in all the larger drainages of the Salish Sea. Previously known as *Salmo gairdneri* Richardson, 1836, this species is listed as threatened in Puget Sound under the Endangered Species Act. (Andrich and Smaldino, 1971; Smith and Stearley, 1989; Behnke, 1992, 2002; Busby et al., 1996; Moyle, 2002; Wydoski and Whitney, 2003; Quinn, 2005; Gaydos and Brown, 2009; Bell et al., 2011)

Oncorhynchus nerka (Walbaum, 1792)

Sockeye salmon

The sockeye salmon is broadly distributed in the North Pacific, ranging from northern Japan and Siberia to the Bering Sea and Yukon River in Alaska, and south to Southern California, but it is rare in streams south of the Columbia River system. Widely introduced in other parts of the world, it is common throughout all the larger drainages of the Salish Sea, especially in the Fraser River. (Craig and Haldorson, 1986; Burgner, 1991; Behnke, 2002; Moyle, 2002; Wydoski and Whitney, 2003; Quinn, 2005; Gaydos and Brown, 2009)

Oncorhynchus tshawytscha Chinook salmon (Walbaum, 1792)

The Chinook salmon is widely distributed in the North Pacific, from northern Japan, the Russian Far East, Kamchatka, the Bering Sea, and Alaska as far north as Point Hope, with rare strays farther north along the Chukchi and Beaufort coasts and south to San Diego, California, but is rare in freshwater south of the Sacramento-San Joaquin River system. It has been introduced into the Great Lakes, New Zealand, Chile, and elsewhere. In our region, spawning adults are found in most of the larger streams of the Columbia River, and in coastal and Salish Sea drainages. It has been listed as a candidate for concern in Puget Sound by the Washington Fish and Wildlife Commission and as threatened under the Endangered Species Act. It has also been listed as threatened in British Columbia by Canada's Committee on the Status of Endangered Wildlife and Species at Risk Public Registry. (Allen and Hassler, 1986; Craig and Haldorson, 1986; Healey, 1991; Behnke, 2002; Moyle, 2002; Wydoski and Whitney, 2003; Quinn, 2005; Gaydos and Brown, 2009)

Salmo salar Linnaeus, 1758 Atlantic salmon

Native to both sides of the Atlantic Ocean, the Atlantic salmon ranges from the Barents Sea and northern Norway to the Baltic and south to northern Portugal, but it is absent in the Mediterranean, around Iceland and southern Greenland, and west to the coasts of Canada and North America as far south as the Connecticut River. It is now widely distributed in the eastern Bering Sea, the Gulf of Alaska, and south to Washington State, as a

result of fish-farming—the reported number of escapees from aquaculture pens in British Columbia and Washington into the marine environment, from 1996 through 2010, exceeds 1.1 million. A few naturally reproducing populations have already been documented in British Columbia. Although no specific localities have yet been documented, occurrences in the Salish Sea can be expected almost anywhere and will most likely increase in the future. (McKinnell and Thomson, 1997; Alverson and Ruggerone¹⁰; Volpe et al., 2000; Waknitz¹¹; Behnke, 2002; Waknitz et al., 2002; Wydoski and Whitney, 2003; Quinn, 2005; Thompson¹²)

Salvelinus confluentus (Suckley, 1859)

Bull trout

The precise boundaries of the historical range of the bull trout are unknown because of confusion in the past with the Dolly Varden (Salvelinus malma, see below), but its present range extends from the headwaters of the Mackenzie and Yukon rivers in the north to north-central Nevada in the south. It is present throughout the Columbia River basin and west to Montana, the Klamath River basin, mainland coastal drainages of Washington and British Columbia, and the Salish Sea. Although mostly found in freshwater, individuals spend two months or so in saltwater, moving back and forth between mouths of rivers and streams where their cryptic coloration is a good match for shallow inshore habitats. Because of its sensitivity to human activities and natural events, the species has been listed as threatened in most areas of Washington State, including in Puget Sound, under the Endangered Species Act, and designated of special concern in British Columbia by Canada's Committee on the Status of Endangered Wildlife and Species at Risk Public Registry. (Cavender, 1978; Goetz¹³; Haas and McPhail, 1991; Behnke, 1992, 2002; Mongillo, 1993; Stearley and Smith, 1993; Baxter et al., 1997, 1999; Leary and Allendorf, 1997; Rieman and Allendorf, 2001; Moyle, 2002; Leary et al., 2003; Wydoski and Whitney, 2003; Quinn, 2005; Gaydos and Brown, 2009)

Salvelinus malma (Walbaum, 1792) Dolly Varden

The Dolly Varden is broadly distributed in the North Pacific, extending from Hokkaido, Sakhalin Island, and the Asiatic mainland (as far south as Korea) east to the Kuril, Commander, and Aleutian islands, and from the Alaska Peninsula south to British Columbia and throughout most of the Salish Sea. But it is apparently absent in and around the San Juan Archipelago. (Cavender, 1978; Haas and McPhail, 1991; Behnke, 1992, 2002; Brown, 1992; Stearley and Smith, 1993; Baxter et al., 1997, 1999; Baker et al., 2003; Wydoski and Whitney, 2003; Quinn, 2005)

STOMIIFORMES

DRAGONFISHES

Sternoptychidae

Marine hatchetfishes

Argyropelecus sladeni Regan, 1908 Lowcrest hatchetfish

The lowcrest hatchetfish—often confused with Argyropelecus lychnus Garman, 1899, and less often with Argyropelecus olfersii (Cuvier, 1829)—is widespread throughout tropical and temperate waters of all three major oceans of the world. In the Pacific, it ranges from the Bering Sea to New Zealand in the west and off southern Chile in the east. It is commonly taken in deepwater pelagic trawls off British Columbia, Washington, and Oregon but is extremely rare inside the restricted waters of the Salish Sea. There are only two verifiable records, both from the Strait of Georgia: a specimen captured on 13 June 1935, in a shrimp trawl, in 55 m of water off Jericho Beach in English Bay, Burrard Inlet; and a second, on 14 March 1953, also taken in a shrimp trawl, at a depth of 75 m, off the mouth of the Fraser River. Primarily a mesopelagic, diel-migrating species, it occurs at depths of about 100 to 375 m at night and 350 to 600 m during the day. (Clemens and Wilby, 1946; Barraclough and Waldichuk, 1954; Barraclough, 1956; Schultz, 1961; Baird, 1971; Balanov, 1992; Harold, 1993; Shinohara et al., 1994)

Stomiidae

Dragonfishes

Chauliodus macouni Bean, 1890b Pacific viperfish

The Pacific viperfish is another broadly distributed, primarily mesopelagic species, commonly taken in mid-water trawls from the Bering Sea to the Gulf of California and across the North Pacific to Kamchatka, the Kuril Islands, and Japan. But there are only three known records in the Salish Sea: two from the Strait of Georgia at the mouth of the Fraser River—one captured in April 1947, in a shrimp trawl in 73 m of water, and the other on 4 March 1951, off Canoe Pass buoy, at depths between 106 and 109 m—and one at mid-channel in the Strait of Juan de Fuca, collected on 5 May 2007 in 194

¹⁰Alverson, D. L., and G. T. Ruggerone. 1997. Escaped farm salmon: environmental and ecological concerns. Part B. *In* Salmon Aquaculture Review Report, vol. 3. Technical Advisory Team Discussion Papers, p. B-i-B-95. Environmental Assessment Office, British Columbia, Vancouver, Canada. [Available at http://a100.gov.bc.ca/appsdata/epic/html/deploy/epic_document_20_6047.html.]

¹¹Waknitz, F. W. 2000. The influence of escaped Atlantic salmon on native salmon in Washington State, 25 p. Northwest Fish. Sci. Cent., Nat. Mar. Fish. Serv., Manchester, WA.

¹²Thompson, J. 2008. Farmed Atlantic salmon: potential invader in the Pacific Northwest? Science Findings. Issue 100, 5 p. Pac. Northwest Res. Stn., For. Serv. USDA, Portland, OR. [Available at http://www.fs.fed.us/pnw/sciencef/scifi100.pdf?.]

¹³Goetz, F. 1989. Biology of the bull trout, Salvelinus confluentus, a literature review, 53 p. Willamette Natl. For., For. Serv., USDA, Eugene, OR.

m of water. (Barraclough, 1950, 1954; Barraclough and Waldichuk, 1954; Fitch and Lavenberg, 1968; Parin and Novikova, 1974; Allen and Smith, 1988; Willis et al., 1988; Mecklenburg et al., 2002)

AULOPIFORMES

LIZARDFISHES

Synodontidae

Lizardfishes

Synodus lucioceps (Ayres, 1855b) California lizardfish

A relatively warm-water fish, found primarily on muddy or sandy bottoms at depths ranging from 1 to 230 m, the California lizardfish is most commonly observed off Southern California, but its full distribution extends from San Francisco to central Baja California and inside the Gulf of California as far north as Guaymas, Mexico. During El Niño events in the 1980s, however, individuals, probably non-breeding expatriates, were recorded as far north as Cape Beale on the southwest coast of Vancouver Island, and a few (all relatively large adults, measuring 34.5-44.5 cm standard length) were collected in the Strait of Juan de Fuca and Puget Sound, with records at the mouth of Discovery Bay, off Jefferson Point, at Port Orchard, and in Elliot and Dumas bays. (Fitch and Lavenberg, 1971; Miller and Borton, 1980; Fulton and LeBrasseur 1985; Gonyea and Burton, 1985; McAllister, 1990; Lea and Rosenblatt, 2000; Love, 2011)

Alepisauridae

Lancetfishes

Alepisaurus ferox Lowe, 1833 Longnose lancetfish

The longnose lancetfish is widely distributed in the warmer waters of the Atlantic, Pacific, and Indian oceans, although individuals are occasionally found in cooler, northern waters, even as far north as Greenland and the Bering Sea. In the Pacific, it ranges from the Bering Sea and Aleutian Islands to the Sea of Okhotsk, the Kuril Archipelago, and Japan in the west, and to southern Chile in the east. It is primarily a deepwater oceanic species (taken at depths exceeding 1800 m), but it is often found close to shore and occasionally found washed up after storms on sandy beaches at localities throughout the Salish Sea. This species was first recorded in our region by Gill in 1862 (as Alepidosaurus borealis)—and later by Jordan and Gilbert-additional published or vouchered records are from Cape Flattery and Tatoosh Island, off Salt Creek in the Strait of Juan de Fuca, Ovster Bay in the Strait of Georgia, Point Lawrence in the San Juan Islands, Admiralty Bay off Whidbey Island, off Edmonds, the south end of the Tacoma Narrows near Day Island, and off Browns Point in Commencement Bay. (Gill, 1862a; Jordan and Gilbert, 1881c, 1881d; Crawford, 1925, 1927b; Schultz, 1930; Walker, 1953; Larkins, 1964; Wilimovsky, 1964; Miller and Borton, 1980; Peden et al., 1985; Maslenikov et al., 2013)

Paralepididae Barracudinas and daggertooths Arctozenus risso White barracudina

(Bonaparte, 1840)

The white barracudina is found worldwide in cold, temperate, and tropical waters (at depths of 50-2200 m). Pacific populations of the white barracudina range from the Bering Sea and Aleutian Islands to Kamchatka, the Sea of Okhotsk, and Japan in the west and to Baja California in the east. Although first described from our waters by Jordan and Gilbert in 1881 (as Paralepis coruscans), on the basis of a specimen from Port Townsend, this species is extremely rare in the Salish Sea, known only from two additional occurrences, a specimen collected at Point Defiance near Tacoma on 21 November 1939 and another taken from the stomach of a Chinook salmon caught off Point No Point on the Kitsap Peninsula in summer 1986. This species was previously known as Notolepis coruscans or Notolepis rissoi. (Jordan and Gilbert, 1881b, 1881c, 1881d; Taylor, 1967; Post, 1968, 1987; Miller and Borton, 1980; Hughes, 1981; Balanov et al., 1995; Il'inskiy et al., 1995; Maslenikov et al., 2013)

MYCTOPHIFORMES

LANTERNFISHES

Myctophidae

Lanternfishes

Diaphus theta Eigenmann and Eigenmann, 1890

California headlightfish

The California headlightfish is widely distributed in epiand mesopelagic waters throughout subarctic and temperate waters of the Pacific, ranging from the southern Bering Sea along the northern margin of the Aleutian island chain and throughout the Gulf of Alaska, to the Okhotsk Sea and Japan in the west and to Chile in the east. Rarely caught in the Salish Sea, it has been taken in the Strait of Juan de Fuca, in English Bay in the Strait of Georgia, off Flattop Island in the San Juan Islands, off the east coast of Vashon Island, in the Tacoma Narrows near Point Defiance, and off Chinom Point in Hood Canal. A partially digested specimen, 45 mm standard length, was recovered from the stomach of a Chinook salmon caught by hook and line at Point Defiance on 11 February 1948. (Clemens and Wilby, 1946; Shimada, 1948; DeLacy et al., 1972; Peden, 1974; Wisner, 1976; Miller and Borton, 1980; Becker, 1983; Willis et al., 1988; Shinohara et al., 1994; Love et al., 2005)

Nannobrachium regale Pinpoint lampfish (Gilbert, 1892)

This lanternfish is broadly distributed in the subarctic North Pacific, extending from the Bering Sea to Hokkaido, Japan, in the west to the Gulf of Alaska, to southern Baja California at Magdalena Bay in the east. An epi- and mesopelagic species, with a maximum depth of 1500 m, it migrates vertically to within about 50 m of the surface at night. Relatively common off the coasts of northern British Columbia, Washington, and Oregon, its presence in the Salish Sea is based on a single known specimen (now in rather poor condition) collected on 8 April 1968 in the southern Strait of Georgia at 49° N, 123° W. (Gilbert, 1915; Aron¹⁴; Grinols, 1965; Taylor, 1968; Collard, 1970; Wisner, 1976; Willis et al., 1988; Moser and Ahlstrom, 1996; Love et al., 2005)

Protomyctophum crockeri California flashlightfish (Bolin, 1939)

The California flashlightfish ranges from northern Japan and southern British Columbia to Baja California and farther south to Chile. Primarily a mesopelagic species, recorded to a depth of 950 m, it is occasionally taken on the surface at night. Although it is relatively common off the coasts of Washington and Oregon, its presence in the Salish Sea is based solely on two specimens found dead on the beach at Tilley Point, South Pender Island, in the southern Strait of Georgia on 3 April 2000. (Aron¹⁵; Grinols, 1965; Wisner, 1976; Peden and Hughes, 1986; Willis et al., 1988; Matarese et al., 1989; Pequeño, 1989; Nakabo, 2002; Love et al., 2005)

Protomyctophum thompsoni Northern flashlightfish (Chapman, 1944)

The northern flashlightfish is widespread in the subarctic North Pacific, especially north of 40° N, ranging from the southern Bering Sea and across the North Pacific to northern Japan in the west and central California in the east. Like its close relative the California flashlightfish, it is primarily a mesopelagic species, recorded to a depth of 1370 m, but usually taken between 200 and 500 m. It is relatively common off the coasts of northern British Columbia, Washington, and Oregon, but its presence in the Salish Sea is based on a single specimen collected by nightlight from the dock at the University of Washington Friday Harbor Laboratories, San Juan Island, on 28 June 1979. (Chapman, 1939; Grinols, 1965; Wisner, 1976; Masuda et al., 1984; Peden et al., 1985; Peden and Hughes, 1986; Willis et al., 1988; Moser and Ahlstrom, 1996; Love et al., 2005)

Stenobrachius leucopsarus Northern lampfish (Eigenmann and Eigenmann, 1890)

The northern lampfish is widely distributed at epi- and mesopelagic depths in the Bering Sea; throughout the Gulf of Alaska and south to Baja California in the east; and across the North Pacific to Kamchatka, the Kuril Archipelago, Sea of Okhotsk, and Japan in the west. Published and vouchered records in the Salish Sea include specimens from the Strait of Juan de Fuca, Friday Harbor in the San Juan Islands, off Point Jefferson in Central Puget Sound, and off Point Defiance near Tacoma. The partially digested remains of 16 specimens, 10-25 mm standard length, were recovered from the stomach of a Chinook salmon caught by hook and line at Point Defiance on 11 February 1948. Much more recently, on 8 July 2015, a pink salmon was caught in about 30 m of water off Cyprus Island in the San Juan Archipelago with its stomach full of undigested individuals of the northern lampfish; five of these specimens (38-64 mm standard length) are now preserved in the UW Burke Museum Fish Collection. Early records of Myctophum californiense [equals Symbolophorus californiensis (Eigenmann and Eigenmann, 1889)] in Puget Sound, published by Jordan and Starks and later by Kincaid, are most probably based on specimens collected off the outer coast of Vancouver Island. (Jordan and Starks, 1895; Kincaid, 1919; Clemens and Wilby, 1946; Shimada, 1948; Peden, 1974; Wisner, 1976; Miller and Borton, 1980; Willis et al., 1988; Shinohara et al., 1994; Brodeur et al., 1999; Sinclair et al., 1999; Abookire et al., 2002)

Tarletonbeania crenularis Blue lanternfish (Jordan and Gilbert, 1880j)

The blue lanternfish is widely distributed at epi- and mesopelagic depths throughout subarctic North Pacific waters, ranging from the Aleutian Islands to Japan in the west and to the Gulf of Alaska and south to Mexico in the east. In our region, it has been commonly caught in Queen Charlotte Sound and off the outer coasts of Vancouver Island, Washington, and Oregon, but records in the Salish Sea are doubtful. Trevor Kincaid, in his 1919 "annotated list of Puget Sound fishes," did not state explicitly that the blue lanternfish is found in Puget Sound but only (in passing, while comparing it to another species of lanternfish) that it is "known from a few examples taken at widely separated points." Schultz and DeLacy were unable to confirm its presence in our waters. Chapman's 1940 claim of a specimen taken in the Strait of Juan de Fuca (accepted by Clemens and Wilby and later by Hart) was clearly collected far out to sea off the Washington coast and cannot be considered from the Salish Sea. The only known occurrences in the Salish Sea are two specimens from San Juan Island, both caught while nightlighting at the University of Washington Friday Harbor Laboratories

¹⁴Aron, W. 1958. Preliminary report of midwater trawling studies in the North Pacific Ocean. Univ. Wash. Dep. Oceanogr., Tech. Rep. 58, 64 p. [Available at http://hdl.handle.net/1773/15990.]

¹⁵Aron, W. 1960. The distribution of animals in the eastern North Pacific and its relationship to physical and chemical conditions. Univ. Wash. Dep. Oceanogr., Tech. Rep. 63, 156 p. [Available at http://hdl.handle.net/1773/15997.]

on 15 June 1953 and 13 August 1965; the latter specimen is archived at Tulane University. (Bean, 1881a; Kincaid, 1919; Schultz and DeLacy, 1936a; Chapman, 1940; Clemens and Wilby, 1946; DeLacy et al., 1972; Hart, 1973; Miller and Borton, 1980)

LAMPRIFORMES OPAHS Lampridae **Opahs** Opah

Lampris guttatus (Brünnich, 1788)

The opah occurs worldwide in temperate and tropical seas. In the North Pacific it ranges from the Gulf of Alaska and Aleutian Islands, to Cape San Lucas, Baja California, and the Gulf of California in the east and to Japan in the west. An oceanic, pelagic species, it occupies a rather broad vertical distribution, found near the surface to depths of about 500 m. Common in open water off the coasts of Vancouver Island, Washington, and Oregon, it is very seldom seen in the Salish Sea. There are only two known records: a specimen collected on 1 January 1935, at Neah Bay, in the Strait of Juan de Fuca, and another found on 8 January 1995, washed up at Eglon Beach, about 4.8 km north of Kingston on Bainbridge Island. (Bell and Kask, 1936; Cowan, 1938; Herald, 1939; Clemens and Wilby, 1946; Larkins, 1964; Grinols, 1965)

Trachipteridae Ribbonfishes

Trachipterus altivelis Kner, 1859 King-of-the-salmon

The king-of-the-salmon is found in offshore waters from the surface to a depth of about 640 m; primarily a mesopelagic species, it ranges from the southeastern Bering Sea to the Gulf of Alaska and south to at least Valparaiso, Chile. It is commonly observed off British Columbia, Washington, and Oregon. Salish Sea records include several in the Strait of Juan de Fuca, including off Neah Bay, Sherringham Point, Sooke Harbour, and Morse Creek near Port Angeles; in the San Juan Islands, including in Haro Strait and on the beach at Mud Bay (Lopez Island) and San Juan Park (San Juan Island); in the Strait of Georgia, washed up on the beach at Pender Island and off the mouth of the Fraser River; and in Puget Sound off Titlow Park in the Tacoma Narrows. (Kincaid, 1919; Fowler, 1923; Schultz and DeLacy, 1936a; Clemens and Wilby, 1946; Walker, 1953; Fitch, 1964; Miller and Borton, 1980)

GADIFORMES CODS

Merlucciidae Merlucciid hakes

Merluccius productus (Ayres, 1855b) Pacific hake

The Pacific hake is a pelagic, oceanic and coastal species, with a broad vertical distribution, ranging from the surface to depths exceeding 900 m. It ranges from the eastern Bering Sea and the Aleutians at Attu Island to the Gulf of Alaska and south to southern Baja California. Exceedingly common off the coasts of British Columbia, Washington, and Oregon, it was once abundant as well throughout the Salish Sea—drastic declines in recent years, however, have resulted in its listing as a species of concern in Puget Sound under the provisions of the Endangered Species Act. (Grinols, 1965; Nelson and Larkins, 1970; Quast and Hall, 1972; Miller and Borton, 1980; Inada, 1981; Carlson et al. 16; Allen and Smith, 1988; Cohen et al., 1990; Gaydos and Brown, 2009; Maslenikov et al., 2013)

Gadidae Cods

Walleye pollock Gadus chalcogrammus Pallas, 1814

The walleye pollock is widely distributed in the boreal and temperate North Pacific Ocean, ranging from the eastern Bering Sea and along the Aleutian arc, around Kamchatka and the Sea of Okhotsk, to the southern Sea of Japan in the west and from the Gulf of Alaska to central California off Carmel in the east. Typically benthopelagic, it generally occupies depths between 30 and 400 m (recorded to 950 m) but often appears near the surface. It is currently common everywhere off British Columbia, Washington, and Oregon, as well as throughout the Salish Sea (but listed as a candidate for concern in Washington State by the Washington Fish and Wildlife Commission). We follow the generic reallocation of this species, from Theragra to Gadus, as recommended in the latest edition of the Common and Scientific Names of Fishes from the United States, Canada, and Mexico. (Jordan and Gilbert, 1893; Schultz and Welander, 1935; Smith, 1936; Greenwood, 1957; Miller and Borton, 1980; Cohen et al., 1990; Coulson et al., 2006; Carr and Marshall, 2008; Gaydos and Brown, 2009; Page et al., 2013)

Gadus macrocephalus Tilesius, 1810 Pacific cod

The Pacific cod, a benthopelagic species found in nearsurface waters to depths of 875 m, ranges around the Pacific Rim, from the eastern Chukchi Sea, Bering Strait, and Aleutian Islands to the Russian Far East and the Yellow Sea, off Manchuria, China, in the west, and to Southern California off Santa Monica in the east. Like the Pacific hake, it was once extremely abundant nearly everywhere in our region, often collected and observed in large numbers throughout the Salish Sea, but recent declines have resulted in its listing as a species of concern in Puget Sound by the Endangered Species Act. (Swan, 1887; Schultz and Welander, 1935; Miller and Borton,

¹⁶Carlson, H. R., R. E. Haight, and K. J. Krieger. 1982. Species composition and relative abundance of demersal marine life in waters of southeastern Alaska, 1969-81. Northwest Alaska Fish. Cent., NWAFC Processed Rep. 82-16, 106 p. [Available at http:// www.afsc.noaa.gov/Publications/ProcRpt/PR1982-16.pdf.]

1980; Allen and Smith, 1988; Cohen et al., 1990; Barber et al., 1997; Gaydos and Brown, 2009)

Microgadus proximus (Girard, 1854b) Pacific tomcod

Generally restricted to coastal waters, over sandy bottoms at depths of 25–260 m, the Pacific tomcod extends from the southeastern Bering Sea and eastern Aleutians at Unalaska, through the Gulf of Alaska, and south to central California off Point Sal. It is common everywhere off British Columbia, Washington, and Oregon, as well as throughout the Salish Sea. (Schultz and Welander, 1935; Smith, 1936; Wilimovsky, 1964; Isaacson, 1965; Anderson and Chew, 1972; Miller and Borton, 1980; Cohen et al., 1990)

OPHIDIIFORMES

CUSK-EELS

Bythitidae

Viviparous brotulas

Brosmophycis marginata (Ayres, 1854) (Fig. 4A)

Red brotula

The red brotula, a secretive benthic species generally found on rocky bottoms, and in caves and crevices at depths of 3-256 m, is primarily confined to the coastal margins, ranging from southeast Alaska off Petersburg to northern Baja California at Ensenada. Previously known only from the vicinity of San Francisco, it was first recorded in the Salish Sea by Gilbert and Thompson in 1905, on the basis of a single, 177-mm-long specimen collected at some unknown locality in Puget Sound. The earliest British Columbia record is based on a specimen collected in October 1941 in English Bay, near Vancouver. Since then, it has been recorded at several additional localities in the southern part of the Strait of Georgia, from off Bellingham, and throughout most of Puget Sound, from off Everett to Commencement Bay, the southern end of Case Inlet off Taylor Bay, and including Hood Canal. (Gilbert and Thompson, 1905; Schultz and DeLacy, 1936b; Clemens and Wilby, 1946; Grinols, 1965; Miller and Lea, 1972; Miller and Borton, 1980; Lamb and Edgell, 1986, 2010; Nielsen et al., 1999)

Ophidiidae

Cusk-eels

Chilara taylori (Girard, 1858b)

Spotted cusk-eel

The spotted cusk-eel ranges from the Strait of Georgia to southern Baja California and Ecuador, but it is relatively uncommon north of Mendocino, California. Although usually found in the intertidal zone on sandy bottoms at depths between 30 and 190 m, it has been recorded to a depth of 731 m. The previous northernmost occurrence was Willapa Bay, Washington, but two specimens have been collected recently in the southern Strait of Georgia: one in May 2004, in a prawn trap set at a depth of about 109 m, in Silva Bay on the east end of Gabriola

Island, and another as part of a shrimp-trawl survey, on 28 June 2007, at a depth of 78 m, from the northwest side of Bowen Island in Howe Sound. (Jordan and Gilbert, 1881c, 1881d; Fitch and Lavenberg, 1968; Eschmeyer and Herald, 1983; Balart et al., 1995; Ambrose, 1996; Lea and Béarez, 1999; Nielsen et al., 1999; Love et al., 2005; Bradburn et al., 2011; Love, 2011)

BATRACHOIDIFORMES

TOADFISHES

Batrachoididae

Toadfishes

Porichthys notatus Girard, 1854b

Plainfin midshipman

Distributed from southern British Columbia at Smith Sound to southern Baja California at Magdalena Bay, the plainfin midshipman resides on sand or mud bottoms, sometimes partially buried, from the intertidal zone to depths of at least 366 m, but it is more commonly taken at depths of less than 250 m. Described by Jordan and Gilbert in 1881 as "exceedingly abundant" along the entire length of the Pacific coast, the plainfin midshipman is one of the more common species in the Salish Sea, represented by numerous records throughout the straits of Juan de Fuca and Georgia, the San Juan Archipelago, Bellingham Bay, and the full length and breadth of Puget Sound, including Hood Canal. (Jordan and Gilbert, 1881c, 1881d; Starks and Morris, 1907; Hubbs and Schultz, 1939; Quast and Hall, 1972; Miller and Borton, 1980; Lamb and Edgell, 1986, 2010; Walker and Rosenblatt, 1988)

BELONIFORMES

NEEDLEFISHES

Scomberesocidae

Sauries

Cololabis saira (Brevoort, 1856)

Pacific saury

The Pacific saury is a surface-living species, generally found in large schools offshore throughout the southern Bering Sea and North Pacific Ocean from Japan to the Gulf of Alaska and south to the Revillagigedo Islands. It is common off the coasts of British Columbia (the earliest record was published in 1915 by Gilbert, on the basis of a specimen taken off the west coast of Vancouver Island), Washington, and Oregon, but extremely rare within the restricted waters of the Salish Sea. Only three records are known: two from the east end of the Strait of Juan de Fuca (mid-channel southwest of Sooke Habour, and off Ediz Hook, Port Angeles) and one specimen collected in November 1940 in Saratoga Pass off Everett. (Gilbert, 1915; Schultz et al., 1932; Wilimovsky, 1954; Grinols, 1965; Hubbs and Wisner, 1980; Miller and Borton, 1980; Brodeur, 1988)




Figure 4

Fishes of the Salish Sea: (A) red brotula (*Brosmophycis marginata*), (B) brown rockfish (*Sebastes auriculatus*), and (C) tiger rockfish (*Sebastes nigrocinctus*). © Joseph R. Tomelleri.

CYPRINODONTIFORMES

KILLIFISHES

Cyprinodontidae

Pupfishes

Cyprinodon variegatus Lacepède, 1803 Sheepshead minnow

Killifishes are found in most tropical and warm-temperate freshwaters, but all can tolerate some salinity and many of them live in marine habitats—typically bays, estuaries, and salt marshes near shore, at depths of no more than 3 or 4 m—or move back and forth between fresh and salt water. The sheepshead minnow is a western Atlantic species, ranging from Cape Cod to south Florida, the Bahamas, and the northern Gulf of Mexico south to Cuba, Jamaica, Yucatan, and Venezuela. Its presence would, therefore, not be expected in the Pacific Northwest; nevertheless, 28 individuals (23 of which are preserved in the UW Burke Museum Fish Collection; the remaining five were sent to the University of Michigan), 19-33 mm standard length, were collected in summer 1949 in an estuary near the mouth of the Dungeness River, near Sequim, in the Strait of Juan de Fuca. Despite a concerted effort following this initial discovery, no additional specimens of this species or any other cyprinodontid have ever been taken in the Salish Sea. It can only be concluded that its presence in the Salish Sea was the result of an introduction that failed to produce a breeding population. (Greenfield and Grinols, 1965; Miller and Borton, 1980; Carlton, 1985; Robins et al., 1986; Wonham et al., 2000)

GASTEROSTEIFORMES

STICKLEBACKS

Aulorhynchidae

Tubesnouts

Aulorhynchus flavidus Gill, 1861a

Tubesnout

The tubesnout has a typical eastern North Pacific distribution—usually forming schools in eelgrass, kelp forests, rocky areas, and over sand, near or on the surface to a depth of 30 m—everywhere abundant from the Alaska Peninsula at Pavlof Bay to Kodiak Island, the Gulf of Alaska, and south to Clipperton Island, off the southwest coast of Mexico. It is common throughout the Strait of Juan de Fuca, the Strait of Georgia (especially in Burrard Inlet during winter months), the San Juan Islands, Bellingham Bay, and nearly everywhere in Puget Sound, including Hood Canal. (Jordan and Gilbert, 1881c, 1881d; Schultz and DeLacy, 1936a; Wilimovsky, 1954; Limbaugh, 1962; Miller and Borton, 1980; Blackburn and Jackson¹⁷; Lamb and Edgell, 1986, 2010)

Gasterosteidae

Sticklebacks

Gasterosteus aculeatus Linnaeus, 1758

Threespine stickleback

The threespine stickleback is a large complex of highly differentiated populations, many of which are adapted morphologically and behaviorally to local environmental conditions. It has a broad circumpolar distribution in the Northern Hemisphere, extending from Baffin Island and Hudson Bay to North Carolina in the western Atlantic; from the Beaufort, Chukchi, and Bering seas to Korea and to Monterey Bay, central California, in the Pacific (but in freshwater, considerably farther south to northern Baja California); and from Arctic Europe and Asia to Syria. It is commonly found in marine, brackish, and freshwaters (anadromous and resident freshwater forms), with both benthic and pelagic populations in shallow vegetated areas of lakes, ponds, rivers, streams, and marshes, usually over mud or sand, to a depth of 27 m. Often taken near the surface far from land, it has been recorded to about 800 km offshore. It is extremely common in the Pacific Northwest, found in great numbers in coastal regions of British Columbia, Washington, and Oregon and throughout the Salish Sea basin. (Girard, 1856; Jordan and Gilbert, 1881c, 1881d; Wilimovsky, 1954, 1964; McPhail and Lindsey, 1970; Coad, 1981; Bell and Foster, 1994; Taylor and McPhail, 2000; Foster et al., 2008)

Syngnathidae

Pipefishes and seahorses

Syngnathus leptorhynchus Girard, 1854c

Bay pipefish

The bay pipefish is found close to shore, on or near the surface to depths of about 3 m, most often in eelgrass, in quiet, protected bays and sloughs (but also around docks and pilings), from the northern Gulf of Alaska at Prince William Sound to southern Baja California at Santa Maria Bay. It is abundant everywhere along the coasts of Vancouver Island, Washington, and Oregon, as well as within the restricted waters of the Salish Sea. This species is often confused with the kelp pipefish, *Syngnathus californiensis* Storer, 1845 (Bodega Bay to southern Baja California); *Syngnathus griseolineatus* Ayres, 1854, is a junior synonym. (Jordan and Gilbert, 1881c, 1881d; Swain, 1883; Starks, 1896, 1911; Schultz and DeLacy, 1936a; Kendall, 1966; Anderson and Chew, 1972; Fritzsche, 1980; Miller and Borton, 1980; Dawson, 1985)

SCORPAENIFORMES

MAIL-CHEEKED FISHES

Scorpaenidae

Scorpionfishes

Sebastes aleutianus
(Jordan and Evermann, 1898a)

Rougheye rockfish

Ranging from the Bering Sea and Aleutians to the Commander Islands and northern Hokkaido, Japan, in the

¹⁷Blackburn, J. E., and P. B. Jackson. 1982. Seasonal composition and abundance of juvenile and adult marine finfish and crab species in the nearshore zone of Kodiak Island's eastside during April 1978 through March 1979. NOAA, OCSEAP Final Rep. 54(1987):377–570. [Available at http://www.arlis.org/docs/vol1/OCSEAP2/authorindex.html.]

west and to Southern California at San Diego in the east, the rougheye rockfish is a deepwater species, typically found on the outer continental shelf at depths of 45-439 m. It is uncommon in the Salish Sea, found only in deeper waters of the western Strait of Juan de Fuca, the Whidbey Basin, and north of Elliott Bay. A closely related species, the blackspotted rockfish, Sebastes melanostictus, was recently recognized as distinct from S. aleutianus and earlier records of rougheye rockfish may refer to either species. Although S. melanostictus is common in deep waters off the coast, only S. aleutianus has been documented in the Salish Sea. It has been listed as a species of special concern in British Columbia by Canada's Committee on the Status of Endangered Wildlife and Species at Risk Public Registry. (Starks, 1911; Kincaid, 1919; Alverson and Welander, 1952; Clemens and Wilby, 1961; Miller and Borton, 1980; Orr et al., 2000; Love et al., 2002, 2005; Orr and Hawkins, 2008; Palsson et al.18)

Sebastes alutus (Gilbert, 1890) Pacific ocean perch

The Pacific ocean perch is an abundant and commercially fished species found on the outer continental shelf near the surface to a depth of 825 m, most typically from 100 to 400 m. It is common throughout the Bering Sea and Aleutians, with a range that extends to the Commander Islands, Sea of Okhotsk, and southern Japan in the west, and to central Baja California at Punta Blanca in the east. In the Salish Sea, it is confined to scattered records in deeper waters of the Strait of Juan de Fuca (especially the western end near the outer coast) and the southern Strait of Georgia. (Gilbert, 1896c; Evermann and Goldsborough, 1907; Clemens and Wilby, 1961; Miller and Borton, 1980; Orr et al., 2000; Love et al., 2002, 2005; Palsson et al.¹⁸; Love, 2011)

Sebastes auriculatus Brown rockfish Girard, 1854a (Fig. 4B)

An inshore, sedentary species, the brown rockfish is one of the most common rockfishes in the Salish Sea. It is found nearly everywhere in appropriate habitat—especially in central and southern Puget Sound, as well as in Saanich Inlet, Maple Bay, Stuart Channel, and Burrard Inlet in the southern Strait of Georgia. Recent studies indicate that populations south of Port Townsend are genetically distinct from those of the northern Sound. It is highly associated with rocky habitats and found to depths of at least 146 m, from the northern Gulf of Alaska at Prince William Sound to

central Baja California at San Hipolito Bay. Concerns about population stability have resulted in its listing as a species of special concern in Washington State. (Jordan and Gilbert, 1881c, 1881d; Eigenmann and Beeson, 1895; Kincaid, 1919; Clemens and Wilby, 1961; Miller and Borton, 1980; Orr et al., 2000; Stout et al., 2001; Love et al., 2002; Buonaccorsi et al., 2005; Palsson et al.¹⁹; Love, 2011)

Sebastes babcocki Redbanded rockfish (Thompson, 1915)

Named for British Columbia fisheries biologist John Pease Babcock, the redbanded rockfish is a distinctive, deep-dwelling species that ranges from the Bering Sea and Amchitka Island in the Aleutians to Southern California at San Diego at depths from 49 m to at least 1145 m. In the Salish Sea it is known from only four localities: mid-channel between Sekiu and the mouth of the Jordan River in the Strait of Juan de Fuca; at Friday Harbor on San Juan Island; off Waldron Island, in the San Juan Archipelago; and off Hoodsport in southern Hood Canal. (Alverson and Welander, 1952; Rosenblatt and Chen, 1963; Miller and Borton, 1980; Allen and Smith, 1988; Orr et al., 2000; Love et al., 2002, 2005; Palsson et al.¹⁹; Love, 2011)

Sebastes brevispinis (Bean, 1884a) Silvergray rockfish

A pelagic species found more commonly off the outer coast, ranging from the southeastern Bering Sea to central Baja California at Sebastian Vizcaino Bay, at depths from 25 m to at least 580 m (most typically between 100 and 300 m), the silvergray rockfish is very rarely seen in the Salish Sea—only four localities are known: off Friday Harbor and Lime Kiln Light on San Juan Island, off Reid Rock in San Juan Channel, and in Carr Inlet in southern Puget Sound. (Alverson and Welander, 1952; Snytko and Fedorov, 1974; Miller and Borton, 1980; Orr et al., 2000; Love et al., 2002, 2005; Palsson et al.¹⁸; Love, 2011)

Sebastes caurinus Richardson, 1844 Copper rockfish

An inshore, sedentary species strongly associated with rocky habitats and found in the intertidal zone at high tide to a depth of at least 185 m, the copper rockfish ranges from the western Gulf of Alaska, east of Kodiak Island, to central Baja California at the San Benito Islands. It is one of the most common rockfishes in the Salish Sea, found in abundance throughout our inland waters, especially in and around the San Juan Islands, the Strait of Georgia (at least as far north as Denman Island), and central and southern Puget Sound. Recent unpublished studies indicate that populations south of Port Townsend are genetically distinct from those of more northern waters. It is listed in Washington State as a species of spe-

¹⁸Palsson, W. A., T.-S. Tsou, G. G. Bargmann, R. M. Buckley, J. E. West, M. L. Mills, Y. W. Cheng, and R. E. Pacunski. 2009. The biology and assessment of rockfishes in Puget Sound. Wash. Dep. Fish Wildl. Rep. FPT 09-04, 208 p. [Available at http://wdfw.wa.gov/publications/00926/wdfw00926.pdf.]

cial concern. (Jordan and Gilbert, 1881c, 1881d; Cramer, 1895; Gilbert, 1896c; Starks, 1896, 1911; Kincaid, 1919; Miller and Borton, 1980; Orr et al., 2000; Love et al., 2002, 2005; Palsson et al.¹⁸; Love, 2011)

Sebastes crameri Darkblotched rockfish (Jordan, in Gilbert, 1897)

A coastal species, common at depths of 100-350 m (but reported to 915 m), the darkblotched rockfish ranges from the eastern Bering Sea southeast of Zemchug Canyon, and the Aleutians off Tanaga Island, to Southern California at Santa Catalina Island and Laguna Beach. It is extremely rare in the Salish Sea, represented by only a few scattered records in deeper waters of the straits of Juan de Fuca (at Waadah Island, west of Protection Island, and off MacArthur Bank) and Georgia (Saanich Inlet) and in Whidbey Basin in Puget Sound (off Mukilteo). Because of recent declines, it has been listed as a species of special concern in British Columbia by Canada's Committee on the Status of Endangered Wildlife. (Alverson and Welander, 1952; Miller and Borton, 1980; Orr et al., 2000; Love et al., 2002, 2005; Kramer and O'Connell, 2003; Palsson et al.¹⁸; Love, 2011)

Sebastes diploproa (Gilbert, 1890) Splitnose rockfish

The splitnose rockfish is a small, deep-dwelling, pelagic species, often associated as juveniles with drift mats of vegetation and, when larger, with muddy and rocky bottoms. Its range extends from the Sanak Islands in the western Gulf of Alaska to central Baja California at Cedros Island, at depths of 45-924 m, most commonly between 150 and 450 m. Relatively uncommon in the Salish Sea, it has been collected (almost always as young of the year, often found in floating kelp) in the Strait of Juan de Fuca, off Cape Flattery and between Sekiu and Tongue Point; in the San Juan Archipelago, between Upright Head (Lopez Island) and Foster Point (Orcas Island); in the southern Strait of Georgia, near Nanaimo and in English Bay; in central Puget Sound off Port Madison, Elliot Bay, and Seahurst; and in Hood Canal off Dabob Bay, Ayock Point, Hoodsport, and the Skokomish River delta, and near Union. (Evermann and Goldsborough, 1907; Hubbs, 1928; Clemens and Wilby, 1961; Miller and Borton, 1980; Orr et al., 2000; Love et al., 2002, 2005; Palsson et al. 18; Love, 2011; Maslenikov et al., 2013)

Sebastes elongatus Ayres, 1859 Greenstriped rockfish

Ranging from the western Gulf of Alaska off Chirikof Island to central Baja California at Cedros Island, the greenstriped rockfish is found primarily over sandy or silty bottoms, inshore and offshore, at depths of 12–495 m, most commonly between 100 and 250 m. It is one of

the more common rockfishes in the Salish Sea and along the outer coasts of Vancouver Island and Washington. It has been collected in the Strait of Juan de Fuca off Ediz Hook near Port Angeles and in mid-channel northwest of Dungeness Spit; in San Juan Channel west of Neck Point; in the Strait of Georgia from Saanich Inlet, off Nanaimo, and Gabriola Island to Burrard Inlet, Pender Harbour, and Baynes Sound; and in Puget Sound from Saratoga Passage, Holmes Harbor, and Possession Sound to Alki Point, with a single isolated record farther south in Case Inlet between Stretch and Herron islands. There are numerous records as well throughout the length of Hood Canal, from Quilcene and Dabob bays to Union and Sister Point inside the entrance to The Great Bend. It has been listed in Washington State as a species of special concern. (Rathbun, 1894; Hubbs, 1928; Smith, 1936, 1937; Clemens and Wilby, 1961; Miller and Borton, 1980; Orr et al., 2000; Love et al., 2002, 2005; Palsson et al.¹⁸; Love, 2011)

Sebastes emphaeus Puget Sound rockfish (Starks, 1911)

First described by Edwin Chapin Starks from specimens collected in the San Juan Islands, the Puget Sound rockfish is a small schooling species, ranging from the northern Gulf of Alaska, along the outer coast of the Kenai Peninsula and Prince William Sound, to central California off Point Sur. It is usually associated with rocky and kelp habitats, particularly at steep drop-offs, at depths of 3-455 m. Common in the Salish Sea, but not often collected because of its small size, it has been recorded from off Victoria in the Strait of Juan de Fuca, at scattered localities throughout the San Juan Islands, and in northern and central Puget Sound from off Keystone Jetty at the entrance to Admiralty Inlet to Port Madison and Elliot Bay. It is also known from numerous records in Hood Canal and at least one locality in southern Puget Sound. (Kincaid, 1919; DeLacy et al., 1972; Miller and Borton, 1980; Eschmeyer and Herald, 1983; Beckmann et al., 1998; Orr et al., 2000; Love et al., 2002, 2005; Palsson et al.¹⁸; Love, 2011).

Sebastes entomelas Widow rockfish (Jordan and Gilbert, 1880e)

Ranging from the western Gulf of Alaska at Albatross Bank to northern Baja California off Todos Santos Bay, at depths of 120–375 m (but said to extend down to 800 m), the widow rockfish is a pelagic schooling species, common off the outer coasts of Vancouver Island, Washington, and Oregon where it is targeted by large-scale commercial fisheries. It is very rarely seen, however, inside the restricted waters of the Salish Sea. Only three widely separated localities have been reported: off Port Renfrew in the Strait of Juan de Fuca, along the southern

margin of San Juan Island (where some 20 specimens were caught by hook and line at Eagle Point in August 1974—apparently a one-time occurrence), and off Marrowstone Island in Admiralty Inlet. It has been listed as a species of special concern in Washington State. (McAllister and Westrheim, 1965; Miller and Borton, 1980; Wilkins, 1986; Ralston and Pearson, 1997; Orr et al., 2000; Stanley et al., 2000; Love et al., 2002, 2005; Palsson et al.¹⁸; Love, 2011)

Sebastes flavidus (Ayres, 1862) Yellowtail rockfish

Another pelagic schooling species common off our coasts and targeted by large-scale commercial fisheries, the yellowtail rockfish is often associated with rocky and kelp habitats, particularly at steep drop-offs at depths of 50-549 m. It ranges from the Gulf of Alaska and the eastern Aleutians south of Unalaska Island to northern Baja California at San Martin Island. In the Salish Sea it has been collected (but almost exclusively as juveniles) at scattered localities along the length of the Strait of Juan de Fuca, from off Cape Flattery, Sooke, and Port Angeles to Discovery Bay and West Beach off the northwest shore of Whidbey Island; off San Juan Island and the north end of Lopez Island as well as to the east off Allan Island, Williamson Rocks, Lummi Island and in Samish Bay. In the Strait of Georgia it has been taken from Saanich Inlet, off Cowichan, Departure Bay, Nanoose Bay, and Baynes Sound. In Puget Sound, it has been collected from Useless Bay and Saratoga Passage to Golden Gardens, Elliot Bay, and Alki Point, with a sport catch of some 50 individuals in the Tacoma Narrows reported by Haw and Buckley in 1971. There are also a few reports of catches in Hood Canal, from Dabob Bay and off Seabeck to near Union at the mouth of The Great Bend. In Washington State it is listed as a species of special concern. (Eigenmann and Beeson, 1895; Hubbs, 1928; Hubbs and Schultz, 1933; Schultz and DeLacy, 1936a; Haw and Buckley, 1971; Miller and Borton, 1980; Stanley et al., 1999; Orr et al., 2000; Love et al., 2002, 2005; Palsson et al.¹⁸; Williams et al., 2010; Love, 2011)

Sebastes helvomaculatus Rosethorn rockfish Ayres, 1859

The rosethorn rockfish is a solitary deepwater species, known from the western Gulf of Alaska east of Sitkinak Island to central Baja California at Banco Ranger where it occupies the upper continental slope at depths of 59–1145 m. Extremely rare in the Salish Sea, it is known only from two collections, both recorded in 1975: one off the west side of Henry Island in the San Juan Archipelago and the other from off Point Monroe, Bainbridge Island, in central Puget Sound. (Miller and Borton, 1980; Rocha-Olivares and Vetter, 1999; Kendall, 2000; Orr et al., 2000; Love et al., 2002, 2005; Palsson et al.¹⁸; Love, 2011)

Sebastes maliger Quillback rockfish (Jordan and Gilbert, 1880m)

An inshore, sedentary species, the quillback rockfish ranges from the Shumagin Islands in the western Gulf of Alaska to Southern California at Anacapa Passage, and is found at depths of 5-274 m. It is one of the most common rockfishes in the Salish Sea, abundant almost everywhere, especially in the Strait of Georgia, in and around the San Juan Islands, and throughout Puget Sound, including Hood Canal. Three distinct population segments have been found in Washington waters: one south of Admiralty Inlet and east of Deception Pass, another in the eastern Strait of Juan de Fuca, and another west of Cape Flattery off the coast. It is listed as threatened in Canada and a species of special concern in Washington State. (Jordan and Gilbert, 1881c, 1881d; Kincaid, 1919; Fowler, 1923; Hubbs and Schultz, 1933; Schultz and DeLacy, 1936a; Clemens and Wilby, 1946; Miller and Borton, 1980; Orr et al., 2000; Love et al., 2002, 2005; Palsson et al. 18; Love, 2011; Maslenikov et al., 2013)

Sebastes melanops Girard, 1856 Black rockfish

The black rockfish is a pelagic schooling species ranging from a single record off Japan, to the southern Bering Sea and Aleutians at Amchitka Island and south to northern Baja California. It is most often associated with rocky and kelp habitats, particularly at steep drop-offs, recorded from the surface to a maximum depth of 549 m. One of the more common rockfishes in shallow waters of the Salish Sea, it is abundant almost everywhere in appropriate habitat, especially in and around the San Juan Islands, in Bellingham Bay, and in northern and central Puget Sound, as far south as the Tacoma Narrows where a sport catch of more than 50 individuals was reported by Haw and Buckley in 1971. In Hood Canal, it has been recorded from Dabob Bay to the mouth of The Great Bend. In Washington State it is considered a species of special concern. (Suckley, 1860; Jordan and Gilbert, 1881c, 1881d; Fannin, 1898; Hubbs and Schultz, 1933; Schultz and DeLacy, 1936a; Haw and Buckley, 1971; Miller and Borton, 1980; Orr et al., 2000; Love et al., 2002, 2005; Orr and Blackburn, 2004; Palsson et al.¹⁸; Williams et al., 2010; Love, 2011; Kai et al., 2013)

Sebastes miniatus Vermilion rockfish (Jordan and Gilbert, 1880b)

Ranging from Prince William Sound in the Gulf of Alaska to central Baja California off the San Benito Islands, the vermilion rockfish prefers rocky habitats at depths of 183–274 m. Rarely seen in the Salish Sea, there are only six known localities: Discovery Bay in the Strait of Juan de Fuca, off Friday Harbor and in Upright Channel in the San Juan Archipelago, near Deep Bay in the Strait of Georgia, and in Port Susan and Elliot Bay in Puget

Sound (as well as underwater observations in Hood Canal). (Jordan and Gilbert, 1881c, 1881d; Rathbun, 1894; Smith, 1936; Miller and Borton, 1980; Orr et al., 2000; Love et al., 2002, 2005; Palsson et al. 18; Love, 2011)

Sebastes mystinus* Blue rockfish (Jordan and Gilbert, 1881e)

Extending from Chatham Strait and Kruzof Island off southeast Alaska to Santo Tomas in northern Baja California, the blue rockfish is found on the surface to a maximum depth of 300 m. It is rather common along the outer coast of British Columbia, Washington, and Oregon but known from only a very few localities in the Salish Sea: collections from off Tatoosh Island and underwater observations in Neah Bay in the Strait of Juan de Fuca; in the San Juan Channel; and in English Bay in the southern Strait of Georgia, including underwater observations off Whytecliffe Park just north of Burrard Inlet. (Jordan and Gilbert, 1881c, 1881d; Jordan, 1884; Cramer, 1895; Eigenmann and Beeson, 1895; Kincaid, 1919; Fowler, 1923; Clemens and Wilby, 1946; Miller and Borton, 1980; Orr et al., 2000; Love et al., 2002, 2005; Palsson et al. 18; Love, 2011)

Sebastes nebulosus Ayres, 1854 China rockfish

The distinctive and beautiful China rockfish is a sedentary species, preferring rocky reefs and rocky inshore areas along exposed coasts at depths of 9–247 m, ranging from the western Gulf of Alaska at Kodiak Island to Southern California at Redondo Beach and San Nicholas Island. Uncommon in the Salish Sea, there are only a few known localities: off Seal Rock, Waadah Island, and Third Beach Pinnacle near Neah Bay; the northwest end of Whidbey Island; and the west side of San Juan Island. It is listed in Washington State as a species of special concern. (Jordan and Gilbert, 1881c, 1881d; Jordan 1884; Kincaid, 1919; Miller and Borton, 1980; Orr et al., 2000; Love et al., 2002, 2005; Palsson et al.¹⁸; Love, 2011; Maslenikov et al., 2013)

Sebastes nigrocinctus Ayres, 1859 (Fig. 4C)

Tiger rockfish

The tiger rockfish is a solitary species, typically dwelling in sheltering holes in shallow rocky reefs at depths as great as 274 m; its range extendes from the northern Gulf of Alaska to Southern California at Tanner and Cortes banks. In the Salish Sea it has been taken near Skagway and Seal rocks off Neah Bay in the Strait of

Juan de Fuca; from numerous localities along the east side of San Juan Island and throughout the southern Strait of Georgia (including Saanich Inlet, Saltspring and Saturna islands, English Bay, Howe Sound, Pender Harbour, and Pearson and Martin islands in Malaspina Strait); and in mid-channel off West Point in central Puget Sound. It is listed in Washington State as a species of special concern. (Jordan and Gilbert, 1881c, 1881d; Jordan and Jouy, 1881; Kincaid, 1919; Clemens and Wilby, 1961; Miller and Borton, 1980; Murie et al., 1994; Orr et al., 2000; Love et al., 2002, 2005; Palsson et al. 18; Love, 2011)

Sebastes paucispinis Ayres, 1854

Bocaccio

Once the target of commercial fisheries in the Straits of Juan de Fuca and Georgia, the bocaccio is now considered endangered, threatened, and a species of special concern by the United States, Canada, and Washington State, respectively, because of overfishing and other environmental stresses. Ranging from the western Gulf of Alaska to central Baja California at Punta Blanca, at depths of 50-475 m, it is uncommon in the Salish Sea but known from scattered records in the Strait of Juan de Fuca (Swiftsure Bank at Neah Bay, off Port Renfrew, Port Angeles, Protection Island, and Sequim and Discovery bays); in Bellingham Bay; in the southern Strait of Georgia in Howe Sound; and in Puget Sound from lower Port Susan and off Everett to Port Orchard and Alki Point, with several unspecified localities and two survey events in Hood Canal, the latter in Appletree Cove near Kingston in 1972 and in the Tacoma Narrows in 1971, each yielding some 50 individuals. Salish Sea populations are thought to be genetically distinct from coastal populations. (Rathbun, 1894; Eigenmann and Beeson, 1895; Schmitt et al., 1915; Clemens and Wilby, 1961; Haw and Buckley, 1971; Miller and Borton, 1980; Orr et al., 2000; Love et al., 2002, 2005; Palsson et al. 18; Williams et al., 2010; Love, 2011)

Sebastes pinniger (Gill, 1864a) Canary rockfish

The canary rockfish ranges from the Pribilof Islands in the Bering Sea to northern Baja California at Punta Colnett; it is found at depths of 50–425 m. One of the more common rockfishes in the Salish Sea, it was first recorded in Puget Sound in 1881 by Jordan and Gilbert and later, in 1891, in the vicinity of Victoria by Ashdown Green. Since then it has been collected in Neah Bay, off Port Angeles, and in Discovery Bay in the Strait of Juan de Fuca; off San Juan, Brown, Shaw, and Orcas islands in

^{*}Note added in proof: Frable et al. (2015) described a new species, Sebastes diaconus (the deacon rockfish), on the basis of specimens previously identified as Sebastes mystinus from off southern Vancouver Island to Morro Bay, California, including a few

records in the Salish Sea. *Sebastes mystinus*, as currently recognized, is apparently unknown in the Salish Sea, the northernmost confirmed records being from off Oregon.

the San Juan Archipelago; throughout Bellingham Bay; off Bowen Island in the Strait of Georgia; and at scattered localities throughout Puget Sound from Skagit Bay to Golden Gardens and Blakely Harbor on the east side of Bainbridge Island, with a record from off Holly in Hood Canal and a large sport catch of more than 50 individuals from the Tacoma Narrows reported by Haw and Buckley in 1971. Salish Sea populations of the canary rockfish are thought to be genetically distinct from coastal populations. Because of overfishing and other environmental factors, it is considered threatened by both the United States and Canada and a species of special concern in the state of Washington. (Jordan and Gilbert, 1881c, 1881d; Green, 1891, 1893; Evermann and Goldsborough, 1907; Kincaid, 1919; Schultz and DeLacy, 1936a; Clemens and Wilby, 1961; Haw and Buckley, 1971; Miller and Borton, 1980; Orr et al., 2000; Love et al., 2002, 2005; Palsson et al. 18; Love, 2011; Maslenikov et al., 2013)

Sebastes proriger Redstripe rockfish (Jordan and Gilbert, 1880n)

Ranging from the southeastern Bering Sea and the Aleutians at Amchitka Island to southern Baja California at depths of 100-425 m, the redstripe rockfish has been reported from numerous scattered localities nearly everywhere in the Salish Sea: from west of McArthur Bank in the eastern Strait of Juan de Fuca; off Lopez and Orcas islands in the San Juan Archipelago; near Alden Bank and Post Point off Bellingham; in Departure Bay, off the mouth of the Fraser River, and off Whytecliffe Park in the Strait of Georgia; and in Puget Sound from off Camano Head and Gedney Island to the Tacoma Narrows and Drayton Passage. In Hood Canal, it has been collected off Ayock Point and off Brinnon at the mouth of Dabob Bay. In Washington State, the redstripe rockfish is listed as a species of special concern. (Starks, 1911; Kincaid, 1919; Schultz and DeLacy, 1936a; Clemens and Wilby, 1961; Miller and Borton, 1980; Orr et al., 2000; Love et al., 2002, 2005; Palsson et al.¹⁸; Love, 2011)

Sebastes rosaceus Girard, 1854c Rosy rockfish

The rosy rockfish is primarily a southern offshore species with a narrow distribution extending from the Strait of Juan de Fuca to southern Baja California at Tortugas Bay, found at depths of 7–263 m. This species is extremely rare in the Salish Sea; there are only two known localities: off Third Beach Pinnacle in Neah Bay (on the basis of underwater photographs), and in Puget Sound just inside Admiralty Inlet at Marrowstone Point on the basis of two specimens reported in 1907 by Evermann and Goldsborough. In 1855, William Ayres reported Sebastes rosaceus, along with a number of other species,

from "at or near Cape Flattery," but his conclusion was based on misidentified material of *Sebastes pinniger*. (Ayres, 1855c; Rathbun, 1894; Evermann and Goldsborough, 1907; Starks and Morris, 1907; Schultz and DeLacy, 1936a; Miller and Borton, 1980; Orr et al., 2000; Love et al., 2002, 2005; Palsson et al. 18; Love, 2011)

Sebastes ruberrimus Yelloweye rockfish (Cramer, 1895)

Extending from the eastern Aleutians, south of Umnak Island, to northern Baja California at Ensenada, the yelloweye rockfish occupies deep, rocky reef habitat at depths of 50-475 m. In the Salish Sea it has been collected off Cape Flattery, off Victoria, in Discovery Bay, and off West Beach along the northwest margin of Whidbey Island; off San Juan and Orcas islands, with a large sport catch of some 50 individuals taken off Sucia Island in 1972; and at numerous scattered localities in and around Bellingham Bay. In the Strait of Georgia it is known from Porlier Pass, Deep Bay, English Bay north to Pender Harbour, and Pearson Island in Malaspina Strait. In Puget Sound, records indicate a range from the south end of Saratoga Passage and off Everett to Golden Gardens and Elliot Bay, with additional isolated records off Minter Point in Henderson Bay and numerous localities from central Hood Canal to The Great Bend. Once a target of commercial and recreational fisheries in the Salish Sea, the yelloweye rockfish is now listed as threatened under United States federal regulations and as a species of special concern in Canada and Washington State. (Jordan, 1884; Jordan and Starks, 1895; Kincaid, 1919; Schultz and DeLacy, 1936a; Smith, 1936; Clemens and Wilby, 1961; Miller and Borton, 1980; Orr et al., 2000; Love et al., 2002, 2005; Palsson et al. 18; Williams et al., 2010; Love, 2011)

Sebastes saxicola (Gilbert, 1890) Stripetail rockfish

The stripetail rockfish, usually found well offshore over soft bottoms at depths of 25-547 m (most commonly between 100 and 350 m), ranges from the eastern Gulf of Alaska at Yakutat Bay to southern Baja California at Punta Rompiente. Uncommon in the Salish Sea, it is represented by only a few scattered collections: in the Strait of Juan de Fuca west of Smith Island, and mid-channel about halfway between Clallam and Crescent bays; in the southern Strait of Georgia at Porlier Pass and Indian Arm; and in Puget Sound off the southern end of Camano Island, off Gedney Island, Carkeek Park, and Alki Point, and in Hale Passage north of Fox Island. There are also records from Hood Canal near Carlson Point, off Holly, and at Hoodsport. (Evermann and Goldsborough, 1907; Starks and Morris, 1907; Smith, 1936, 1937; Miller and Borton, 1980; Orr et al., 2000; Love et al., 2002, 2005; Palsson et al. 18; Love, 2011)




Figure 5

Fishes of the Salish Sea: (A) halfbanded rockfish (Sebastes semicinctus), (B) kelp greenling (Hexagrammos decagrammus), and (C) painted greenling (Oxylebius pictus). © Joseph R. Tomelleri.

Sebastes semicinctus (Gilbert, 1897) (Fig. 5A)

Halfbanded rockfish

The halfbanded rockfish is a small coastal species, with a narrow geographic distribution, extending from the Strait of Juan de Fuca to southern Baja California at Asuncion Bay. It is found at depths of 15–402 m. Much more common to the south (especially between central and Southern California), it has only recently been documented in the Salish Sea: two specimens were collected in May 2003 off the mouth of the Sekiu River in the western Strait of Juan de Fuca at a depth of 88 m. (Orr et al., 2000; Love et al., 2002, 2005; Palsson et al.¹⁸; Love, 2011).

Sebastes zacentrus (Gilbert, 1890) Sharpchin rockfish

The sharpchin rockfish is a common, widespread rockfish known from the eastern Bering Sea and the Aleutians at Attu Island, to Southern California at San Diego, at depths of 25–660 m. Rarely observed in the Salish Sea, it has been recorded from only a few scattered localities: in the Strait of Juan de Fuca, mid-channel about halfway between Clallam and Crescent bays; in Upright Channel between Shaw and Lopez islands; in the southern Strait of Georgia off Nanaimo and in Burrard Inlet; and in Puget Sound from the south end of Port Susan, off Gedney Island, from Meadow Point and Golden Gardens to Carkeek Park, from Duwamish Head to Alki Point, and off Seahurst. (Starks, 1911; Kincaid, 1919; Clemens and Wilby, 1961; Miller and Borton, 1980; Orr et al., 2000; Love et al., 2002, 2005; Palsson et al. 18; Love, 2011)

Sebastolobus alascanus Bean, 1890b

Shortspine thornyhead

Typically a deepwater species found at depths of 300-2000 m, the shortspine thornyhead ranges from the Bering Sea and Aleutian Islands to Kamchatka and the seas of Okhotsk and Japan in the west and to southern Baja California at Boca de Santo Domingo in the east. Rare in the Salish Sea, it is more or less restricted to a few localities at depths greater than 152 m: off Cape Flattery, mid-channel between Clallam and Crescent bays, and off the mouth of the Jordan River in the Strait of Juan de Fuca; in President Channel between Orcas and Waldron islands; in English Bay in the southern Strait of Georgia; and in Puget Sound off Possession Point, mid-channel between Skiff and West points, in Nisqually Reach, and at least one record from central Hood Canal. (Gilbert, 1896c; Hubbs, 1926c; Clemens and Wilby, 1961; Miller and Borton, 1980; Orr et al., 2000; Love et al., 2002, 2005; Palsson et al. 18; Love, 2011)

Anoplopomatidae

Sablefishes

Anoplopoma fimbria (Pallas, 1814)

Sablefish

The sablefish is broadly distributed in the North Pacific, extending from the Bering Sea, south of St. Lawrence

Island, and the Aleutians to the Commander Islands and Japan in the west and from the Gulf of Alaska to central Baja California off Cedros Island in the east. Wideranging and often migratory, adults are generally found near or on muddy bottoms at depths of 300 to 900 m, but much deeper captures are on record to at least 1800 m. Juveniles are typically found in shallower waters and often nearshore. In our region, the species is abundant almost everywhere (and almost exclusively taken as juveniles); it is found in large numbers off the coasts of Vancouver Island, Washington, and Oregon, as well as throughout the Salish Sea. (Jordan and Gilbert, 1881c, 1881d; Swan, 1885; Smith, 1936; Greenwood, 1957; Haw and Buckley, 1971; DeLacy et al., 1972; Miller and Borton, 1980; Allen and Smith, 1988)

Hexagrammidae

Greenlings

Hexagrammos decagrammus (Pallas, 1810) (Fig. 5B)

Kelp greenling

Ranging from the Bering Sea and the Aleutians at Attu Island to Southern California off La Jolla, the kelp greenling typically inhabits rocky reefs and kelp beds to depths of about 50 m. It is common in British Columbia waters, especially off the west coast of Vancouver Island. First reported from the Strait of Georgia in 1860 and from Puget Sound in 1881, it is now known to occur throughout the Strait of Juan de Fuca, from Cape Flattery to Dungeness Bay, with numerous records from off Cape Flattery, the mouth of the Jordan River, off Sooke and Saxe Point near Victoria, and off Port Angeles; in the Strait of Georgia at least as far north as Malaspina Strait off Martin, Pearson, and Texada islands, with occurrences at Qualicum Beach on Vancouver Island, Howe Sound near Keats and Bowyer islands, Departure Bay, and Saturna and Pender islands; throughout the San Juan Islands; off Bellingham; and in Puget Sound from Admiralty Inlet south to at least Port Orchard, off Alki Point, and the south end of Bainbridge Island. (Günther, 1860; Jordan and Gilbert, 1881c, 1881d; Jordan and Jouy, 1881; Evermann and Goldsborough, 1907; Haw and Buckley, 1971; Miller and Borton, 1980; Kendall and Vinter, 1984; Maslenikov et al., 2013)

Hexagrammos lagocephalus Rock greenling (Pallas, 1810)

From the Bering Sea and throughout the Aleutians to the Commander Islands, the Sea of Okhotsk, Japan, and the Yellow Sea in the west and to central California off Point Conception in the east, the rock greenling is found primarily in shallow rocky areas, especially along exposed coasts, to depths of about 80 m (most often found in less than 20 m). Relatively uncommon in the Salish Sea, there are isolated records from off Cape Flattery

and Neah Bay, Port Renfrew, Sooke, and Pillar Point and in Sequim Bay in the Strait of Juan de Fuca; from Departure and English bays in the southern Strait of Georgia; off Bellingham and San Juan and Lopez islands; and in Puget Sound, from Similk and Skagit bays, off Port Townsend, Port Madison, and Port Orchard, and Duwamish Head and Alki Point near Seattle. (Jordan and Gilbert, 1881c, 1881d; Bean, 1884b; Schultz and DeLacy, 1936a; Clemens and Wilby, 1946; Wilimovsky, 1964; Quast, 1965; Miller and Borton, 1980; Kendall and Vinter, 1984)

Hexagrammos stelleri Whitespotted greenling Tilesius, 1810

The whitespotted greenling ranges from the Beaufort, southern Chukchi, and Bering seas and the Aleutians to the Commander Islands and Sea of Japan in the west, and to the Gulf of Alaska, off the Washington coast, and Puget Sound in the east. Reports from off Oregon and northern California remain unsupported by voucher specimens. It is abundant throughout the Salish Sea, with numerous records from the Strait of Juan de Fuca, the Strait of Georgia at least as far north as Departure Bay and Burrard Inlet, the San Juan Islands, and the full length of Puget Sound, including Hood Canal. It typically inhabits rocky areas and kelp beds from the intertidal zone to depths of 175 m, but it is most often found in less than 100 m. (Girard, 1858b; Suckley, 1860; Jordan and Gilbert, 1881c, 1881d; Roedel, 1953; Wilimovsky, 1964; Quast and Hall, 1972; Allen and Smith, 1988)

Ophiodon elongatus Girard, 1854a Lingcod

Distributed throughout the western Gulf of Alaska from off the Shumagin Islands to northern Baja California off Punta San Carlos, the lingcod is found near or on the bottom in rocky areas and kelp beds, especially in areas of strong tidal currents. Juveniles are often found in eelgrass. First recorded in the Salish Sea in 1877, on the basis of a specimen from the Strait of Juan de Fuca, and subsequently from an observation made at Victoria in 1881, it has since been found in great abundance almost everywhere in our inland waters. (Hallock, 1877; Jordan and Gilbert, 1881c, 1881d; Rathbun, 1894; Starks, 1896; Fowler, 1923; Schultz and DeLacy, 1936a; Lamb and Edgell, 1986, 2010; Allen and Smith, 1988)

Oxylebius pictus Painted greenling Gill, 1862b (Fig. 5C)

The painted greenling extends from Prince William Sound (a record farther west off Kodiak Island is apparently in error) to central Baja California at San Benito Island. It typically occupies rocky reefs from the intertidal zone to a depth of about 50 m. It is occasionally

also found around pilings and under wharves. Uncommon in the Salish Sea relative to other greenlings, it is known from scattered records off Victoria and Saanich Arm, from Friday Harbor and Limestone Point on San Juan Island, and in the Strait of Georgia, from Departure Bay, off the mouth of the Fraser River, and north at least to the northern tip of Texada Island. In Puget Sound it has been collected in Penn Cove, in Saratoga Passage between Whidbey and Camano islands; off Everett; at Port Madison and in Port Orchard Bay; in Elliot Bay, off Shilshole and Alki; and south to Point Defiance and in Case Inlet off Taylor Bay and Whiteman Cove, with a few widely separated captures in Hood Canal. (Starks and Morris, 1907; Fowler, 1923; Schultz and DeLacy, 1936a; Clemens and Wilby, 1946; Peden and Wilson, 1976; Miller and Borton, 1980; Orsi et al., 1991; Humann, 1996)

Zaniolepis latipinnis Longspine combfish Girard, 1858a

Ranging from Vancouver Island to southern Baja California, the longspine combfish is especially abundant from San Francisco Bay to central Baja California at Sebastian Vizcaino Bay. Primarily a benthic species, it is usually found on soft muddy bottoms at depths of 35-200 m. It was first collected in the Strait of Georgia in 1889 and later, in 1890, near Victoria, but it was known in Puget Sound, from Port Steilacoom, at least as early as 1858. In 1895, Jordan and Starks noted that "two specimens obtained by Prof. O. B. Johnson are in the Museum of the Young Naturalists' Society." Subsequent collections of this species have been made in Discovery Bay at the eastern end of the Strait of Juan de Fuca and along the east coast of Vancouver Island as far north as Fanny Bay and extending south to Nanoose Bay, off Nanaimo, and in Saanich Inlet. There are no known records from the San Juan Islands and only one in Bellingham Bay. In Puget Sound it has been taken from widely scattered localities: from Saratoga Passage and Holmes Harbor, off Everett and Port Madison, in Elliot Bay, along the west side of Bainbridge Island, and south to Carr and Case inlets. Several collections have also been made at both ends of Hood Canal as well as at the northern extremity of The Great Bend. (Girard, 1858a, 1858b; Suckley, 1860; Jordan and Starks, 1895; Fannin, 1898; Evermann and Goldsborough, 1907; Johnson and Adams, 1970; Miller and Borton, 1980; Coleman¹⁹; Essington et al., 2013)

¹⁹Coleman, B. A. 1988. The 1986 Pacific west coast bottom trawl survey of groundfish resources: estimates of distribution, abundance, length, and age composition, NOAA Tech. Memo. NMFS F/NWC-152, 136 p. [Available at http://www.st.nmfs.noaa.gov/tm/nwc/152.pdf.]

Rhamphocottidae

Grunt sculpins

Rhamphocottus richardsonii Günther, 1874

Grunt sculpin

The bizarre looking grunt sculpin is named for its habit of emitting a surprisingly loud, half-grunt, half-hissing sound when removed from the water. It ranges from the eastern Aleutians at Unalaska Island to the Gulf of Alaska and Southern California at Santa Monica Bay and Tanner Bank, but it is also found in Japan. It typically inhabits rocky bottoms and sandy areas mixed with rubble, from the intertidal zone to a depth of at least 250 m. It is well known also for seeking shelter within rocky cracks and crevices as well as empty barnacle shells. This species is relatively common along the entire outer coast of British Columbia, Washington, and Oregon, and there are numerous records in the Salish Sea as well: in the Strait of Juan de Fuca off Sooke, Port Angeles, and Victoria; throughout the San Juan Islands; in Burrows Bay and Chuckanut Bay off Bellingham; in the Strait of Georgia at its northernmost extent in Bute Inlet as well as south to Howe Sound and Departure Bay near Nanaimo, English Bay and Burrard Inlet, off Saturna Island, and south of Cherry Point; and in Puget Sound from Admiralty Inlet to Case Inlet and to Hood Canal at the mouth of The Great Bend. (Eigenmann and Eigenmann, 1892; Johnson, 1918; Fowler, 1923; Schultz and DeLacy, 1936b; Wilimovsky, 1954; Miller and Borton, 1980; Masuda et al., 1984; Lamb and Edgell, 1986, 2010; Maslenikov et al., 2013)

Cottidae Sculpins

Artedius fenestralis Padded sculpin Jordan and Gilbert, 1883a

Members of the genus Artedius are among the most common tidepool inhabitants along the Pacific coast of North America. Ranging from the Aleutian Islands, as far west as Unalaska, to Southern California at Diablo Cove, the padded sculpin occupies the intertidal to a depth of 55 m, but it is more often found in depths less than 20 m. It generally prefers rocky coastal regions, but can be found as well on sandy bottoms, especially in eelgrass, and often within tidepools. It was first recorded in British Columbia waters in 1881 (as Artedius notospilosus) on the basis of a single specimen collected in Drew Harbour, Quadra Island, at the northernmost end of the Strait of Georgia, but it is now known to occur in appropriate habitat throughout the Salish Sea. (Bean, 1882b; Starks, 1911; Bean and Weed, 1920; Clemens and Wilby, 1946; DeLacy et al., 1972; Miller and Borton, 1980; Norton, 1991; Monaco et al., 1992; Love, 2011)

Artedius harringtoni (Starks, 1896) Scalyhead sculpin

The scalyhead sculpin is usually found in tidepools and rocky inter- and subtidal areas, but also around pilings and under wharves, to a depth of about 20 m. It ranges from the Aleutian Islands as far west as Unalaska to the Gulf of Alaska (including Kodiak Island), and south to Southern California at San Miguel Island. Abundant everywhere off coastal British Columbia and Washington, it is common as well throughout the Salish Sea. This species has been confused with the closely related, but more southerly distributed, coralline sculpin, *Artedius corallinus* (see "Comments," p. 72). (Starks, 1911; Bean and Weed, 1920; Hubbs, 1926a; Schultz and DeLacy, 1936a; Bolin, 1937; Miller and Lea, 1972; Eschmeyer and Herald, 1983; Ragland and Fischer, 1987; Gilbert and Williams, 2002; Love, 2011)

Artedius lateralis (Girard, 1854c) Smoothhead sculpin

The smoothhead sculpin has very similar habitat requirements and almost the same geographic range as do other members of the genus *Artedius*, occurring in tidepools and the intertidal zone to a depth of about 14 m, from the western Gulf of Alaska at Sanak Island to northern Baja California at San Quintin Bay. It is also abundant in appropriate habitat throughout the Salish Sea. (Jordan and Gilbert, 1881c, 1881d; Jordan and Jouy, 1881; Starks, 1911; Bean and Weed, 1920; Schultz and DeLacy, 1936b; Miller and Borton, 1980; Love, 2011)

Artedius notospilotus Girard, 1856 Bonyhead sculpin

The bonyhead sculpin is another sculpin typically found in the intertidal zone and in rocky reef areas, to a depth of about 52 m, but its geographic range is considerably restricted compared to its congeners described previously. With no Alaskan nor verifiable Canadian records, its northernmost limit appears to be Puget Sound where it is nevertheless extremely rare. It was first recorded in the Salish Sea in 1858 by Girard, on the basis of a specimen collected at Port Townsend by Captain Murden in July 1856. The identification of an additional Puget Sound specimen, recorded in 1881 by Jordan and Gilbert, was verified by Carl Hubbs. The southernmost limit of this species is Punta Rocosa, central Baja California. (Girard, 1857, 1858b; Suckley, 1860; Jordan and Gilbert, 1881c, 1881d; Hubbs, 1926a; Schultz and DeLacy, 1936b; Miller and Borton, 1980; McAllister, 1990; Love, 2011)

Ascelichthys rhodorus Rosylip sculpin Jordan and Gilbert, 1880i

Easily distinguished from all other eastern Pacific sculpins by lacking pelvic fins, the rosylip sculpin is distributed from Prince William Sound at the head of Olsen Bay, and from southeastern Alaska at Sitka, to central

California at Pillar Point Harbor. It occurs most often in tidepools, along rocky shores and gravel beaches, and in eel grass, but it is also common from subtidal depths to a maximum of 15 m. It is occasionally found under rocks at low tide. In the Salish Sea it has been collected at numerous localities in the Strait of Juan de Fuca-from Waadah Island and Neah Bay to Victoria and Sequim and Discovery bays; off Lopez, San Juan, and Stuart islands in the San Juan Archipelago; and as far north as Comox in the Strait of Georgia, with additional records from Departure Bay and off Saturna Island. In Puget Sound it is known from a few scattered localities including Deception Pass, Skagit and Similk bays, off Port Ludlow, Scatchet Head at the southern tip of Whidbey Island, off Richmond Beach, and the Tacoma Narrows. (Jordan and Gilbert, 1881c, 1881d; Jordan and Jouy, 1881; Bean, 1882a; Jordan and Starks, 1895; Starks, 1896, 1911; Schultz and DeLacy, 1936b; Miller and Borton, 1980)

Asemichthys taylori Gilbert, 1912 Spinynose sculpin

The secretive, rarely seen spinynose sculpin has a relatively narrow geographic distribution, ranging from southeastern Alaska off Fillmore Island to the Salish Sea. It is usually found on sandy or shelly bottoms near rocky outcroppings at depths ranging from 5 to 18 m, although it has been reported as deep as 50 m. It was initially collected sometime prior to 1910 in Departure Bay by George W. Taylor, the first director of the Pacific Biological Station at Nanaimo, for whom this species was later named by Gilbert. Subsequent collections in the Salish Sea have been made off Sooke and Saxe Point near Victoria in the Strait of Juan de Fuca; off San Juan, Shaw, and Bell islands in the San Juan Archipelago; and in Burrard Inlet and off Keats, Bowen, and Boyer islands in the southern Strait of Georgia. There are no known records in Puget Sound. (Wilby, 1936; Clemens and Wilby, 1946; Peden and Wilson, 1976; Eschmeyer and Herald, 1983; Lamb and Edgell, 1986, 2010; Norton, 1991; Coffie, 1998; Marliave et al., 2010)

Chitonotus pugetensis Roughback sculpin (Steindachner, 1876)

The roughback sculpin ranges from northern British Columbia at Brundige Inlet to southern Baja California. It is found on sandy, silty, and muddy bottoms from the intertidal zone to a depth of 142 m but more commonly observed at depths of 8–73 m. Initially described from a specimen collected off Fox Island near Steilacoom in southern Puget Sound, this species has subsequently been collected nearly everywhere in Puget Sound including Hood Canal, but is apparently unknown in the Strait of Juan de Fuca west of Sekiu, with records as well in Sequim and Discovery bays. It is relatively abundant throughout

the San Juan Islands, as well as in the southern Strait of Georgia in and around Howe Sound, Burrard Inlet, and Departure Bay, but less common farther north, where there is one verifiable record from Sechelt Inlet and several from Bute Inlet at the extreme northern end of this strait. (Bean and Weed, 1920; Fowler, 1923; Bolin, 1944; DeLacy et al., 1972; Peden and Wilson, 1976; Miller and Borton, 1980; Norton, 1991; Humann, 1996)

Clinocottus acuticeps Sharpnose sculpin (Gilbert, 1896a)

Extending from the Aleutian Islands to central California at Big Sur River, the small, scaleless sharpnose sculpin inhabits the intertidal zone to a depth of about 20 m, but it also has been observed in sheltered tidepools in the upper intertidal zone, on rocky and sandy bottoms or in eelgrass and seaweed. It is often found in waters of low salinity and rarely seen in freshwater. The earliest record in the Salish Sea is a specimen collected in Departure Bay by the United States Fish Commission steamer Albatross in 1890, but this species is now known from scattered localities in the Strait of Juan de Fuca, the San Juan Islands, the Strait of Georgia (at least as far north as Qualicum Beach and the entrance to Jervis Inlet), and throughout Puget Sound, including Hood Canal. (Gilbert and Burke, 1912; Hubbs, 1926b; Schultz and DeLacy, 1936b; Green, 1971; Miller and Borton, 1980; Morrow, 1980; Alofs, 2004)

Clinocottus embryum Calico sculpin (Jordan and Starks, 1895)

The calico sculpin is distributed throughout the Aleutian Islands and south to northern Baja California at Punta Banda. Like many other sculpins, it is found on sandy, gravelly, and rocky bottoms in tidepools, and in intertidal and shallow subtidal zones, often among algae and shell fragments. Rarely encountered in the Salish Sea, most of the known localities are from San Juan, Lopez, and Orcas islands in the San Juan Archipelago. The remaining records, no more than a half dozen, are from Clallam Bay near Sekui and off Victoria, in the Strait of Juan de Fuca; Departure Bay in the Strait of Georgia; and off Port Ludlow, West Point near Seattle, and Manchester Rocks off the southern end of Bainbridge Island in Puget Sound. (Starks, 1896, 1911; Bean and Weed, 1920; Hubbs, 1926b; Schultz and DeLacy, 1936b; Wilimovsky, 1964; Green, 1971; DeLacy et al., 1972; Yoshiyama, 1981; Pfister, 2006)

Clinocottus globiceps Mosshead sculpin (Girard, 1858b)

Extending from the western Gulf of Alaska at Chernabura and Kodiak islands to Southern California at Gaviota,

the mosshead sculpin is commonly found in tidepools and sandy or rocky intertidal areas, often in strong surf. It is sometimes seen resting on rocks out of water, but it usually remains hidden under rocks or among seaweed. Like its close relative, the calico sculpin (described previously), it is rarely observed in our region; only about a half-dozen localities in the Salish Sea are known: off Victoria and in Sequim Bay at the eastern end of the Strait of Juan de Fuca; San Juan, Orcas, and Lopez islands; and off Golden Gardens near Seattle. (Starks, 1911; Kincaid, 1919; Hubbs, 1926b; Morris, 1960, 1961; Green, 1973; Eschmeyer and Herald, 1983; Lamb and Edgell, 1986, 2010; Pfister, 2006)

Cottus aleuticus Gilbert, 1896a

Coastrange sculpin

Usually thought of as a freshwater fish, the coastrange sculpin most commonly occurs in coastal rivers and streams, and sometimes in lakes, but is occasionally found in brackish waters of estuaries, as well as in nearshore coastal waters, ranging from Bristol Bay, the Alaska Peninsula, and Aleutian island drainages from Attu to Southern California at Oso Flaco Creek, San Luis Obispo County. It has been collected all along the outer coast of Vancouver Island and the Olympic Peninsula, as well as in and around the mouths of rivers and streams throughout the Salish Sea. (Crawford, 1927a; Bond, 1963; Carl et al., 1967; McPhail and Lindsey, 1970; Ikusemiju, 1975; Lee et al., 1980; Markle et al.²⁰; Moyle, 2002; Wydoski and Whitney, 2003)

Cottus asper Richardson, 1836 Prickly sculpin

Primarily a freshwater resident and relatively common in coastal and inland rivers and lakes from Seward, Alaska, to the Ventura River, Southern California, the prickly sculpin also occupies estuaries and nearshore marine waters near the mouths of rivers and streams. Like its close relative, the coastrange sculpin (described previously), it has been collected all along the outer coast of Vancouver Island and the Olympic Peninsula, as well as in and around the mouths of rivers and streams throughout the Salish Sea. (Bond, 1963; Carl et al., 1967; McPhail and Lindsey, 1970; Lee et al., 1980; Morrow, 1980; Markle et al.²¹; Moyle, 2002; Wydoski and Whitney, 2003)

Enophrys bison (Girard, 1854a) Buffalo sculpin

The buffalo sculpin ranges from the western Gulf of Alaska at Uyak Bay, Kodiak Island, to central California at Monterey Bay. It is primarily confined to inshore rocky and sandy bottoms at a depth of 45 m (but re-

ported down to 137 m) and only occasionally found in tidepools. First recorded in the Salish Sea by Girard in 1858 and by Suckley in 1860, it is now well represented at numerous localities throughout the San Juan Islands and Puget Sound, including Hood Canal, with a few scattered records from the Strait of Juan de Fuca (including Cape Flattery, Sooke, Victoria, and Port Angeles), and the southern Strait of Georgia at least as far north as Departure Bay and Howe Sound. (Girard, 1858b; Suckley, 1860; Jordan and Gilbert, 1881c, 1881d; Bean, 1884a; Schultz and DeLacy, 1936b; Sandercock and Wilimovsky, 1968; Green, 1971; Miller and Borton, 1980).

Hemilepidotus hemilepidotus Red Irish lord (Tilesius, 1811)

Ranging from the western and southeastern Bering Sea and throughout the Aleutian Islands to the Commander Islands and southeastern Kamchatka in the west and to Monterey Bay, California, in the east, the red Irish lord prefers tidepools and rocky intertidal and subtidal bottoms to a depth of at least 88 m, on protected as well as exposed coasts. It is often associated with coralline algae. Abundant along the outer coast of British Columbia, Washington, and Oregon, it is common as well in appropriate habitat throughout the San Juan Islands (including Sucia Island), in Bellingham Bay, and in Puget Sound, extending from Admiralty Inlet and Skagit and Similk bays to Golden Gardens, Shilshole and Elliot bays, off Alki, and farther south to Carr Inlet and the Tacoma Narrows, and in Hood Canal. There are also scattered localities along the length of the Strait of Juan de Fuca, from Cape Flattery, Neah Bay, off the mouth of the Jordan River, Sooke, and Port Angeles. In the Strait of Georgia it has been collected off Saturna Island, in Departure Bay, Burrard Inlet, Howe Sound, Jervis Inlet, and off Texada Island and in Bute Inlet. (Ayres, 1855d; Starks, 1896, 1911; Meek, 1899; Schultz and Welander, 1934; Wismer and Swanson, 1935; Schultz and DeLacy, 1936b; Green, 1971; Peden, 1978; Miller and Borton, 1980; Allen and Smith, 1988)

Hemilepidotus spinosus Ayres, 1854 Brown Irish lord

The brown Irish lord extends from the northern Gulf of Alaska at Kachemak Bay, Cook Inlet, to Southern California at Ventura and Santa Barbara Island. It is found most often along rocky, wave-swept coasts, in rocky intertidal areas, and occasionally in tidepools to a depth of at least 130 m. In contrast to its close relative, the red Irish lord, this species is rarely taken in the Salish Sea. There are only eight known localities. Six of them are in the Strait of Juan de Fuca—in Neah and Clallam bays, Agate Beach near Sooke, at Port Angeles, and in mid-channel off Port Angeles and Dungeness. Two localities are in Puget Sound, off Port Madison and Golden

²⁰Markle, D. F., D. L. Hill, and C. E. Bond. 1996. Sculpin identification workshop and working guide to freshwater sculpins of Oregon and adjacent areas, 50 p. Dep. Fish. Wildl., Oregon State Univ., Corvallis, OR.

Gardens. This species is often misidentified as the red Irish lord. (Ayres, 1855d; Eigenmann and Eigenmann, 1892; Starks and Morris, 1907; Hubbs, 1928; Schultz and Welander, 1934; Peden, 1978; Miller and Borton, 1980; Lamb and Edgell, 1986, 2010; Love, 2011; Essington et al., 2013)

Icelinus borealis Gilbert, 1896a Northern sculpin

The northern sculpin ranges from Bristol Bay and the Aleutian Islands off Attu to Vancouver Island and southern Puget Sound. It prefers muddy, sandy, and gravelly bottoms at depths between 4 and 250 m. It is extremely abundant throughout the San Juan Islands, and there are several records in the Strait of Juan de Fuca-west of the Jordan River, off Victoria, and in mid-channel off Port Angeles. It has also been collected in the southern Strait of Georgia, especially in and around Departure Bay, Burrard Inlet, and Howe Sound, and at least as far north as Pender Harbour. It is represented as well at scattered localities throughout the full length of Puget Sound, including Hood Canal. (Starks, 1896, 1911; Gilbert and Thompson, 1905; Miles, 1918; Bolin, 1936; Schultz and DeLacy, 1936a; Miller and Borton, 1980; Norton, 1991)

Icelinus burchami Evermann Dusky sculpin and Goldsborough, 1907

A deep-dwelling sculpin, the dusky sculpin is known from southeastern Alaska to Southern California at La Jolla. It is usually found on gravelly and rocky bottoms at depths ranging from 60 to 570 m. Seldom collected in the Salish Sea, the species is represented at several localities in the southern Strait of Georgia, including Burrard Inlet, Howe Sound, and off Five Finger Island at the mouth of Departure Bay, but it is apparently unknown in the San Juan Archipelago and represented by only a single occurrence in the Strait of Juan de Fuca. The single known Puget Sound record is a specimen reported in 1928 by Carl Hubbs from off Holly in central Hood Canal. (Hubbs, 1928; Bolin, 1936, 1944; Schultz and DeLacy, 1936a; Wilimovsky, 1954; Barraclough and Butler, 1965; Peden, 1981a; Lamb and Edgell, 1986, 2010; Maslenikov et al., 2013)

Icelinus filamentosus Gilbert, 1890 Threadfin sculpin

Extending from the Gulf of Alaska near Chirikof Island and south of the Kenai Peninsula, to Southern California at Point Loma and Cortes Bank, the threadfin sculpin is found on muddy, sandy, or gravelly bottoms at depths of 18–420 m. The earliest British Columbia record is based on a specimen collected in 1903 off Bowen Island in the Strait of Georgia. Since then a number of additional specimens have been taken in the same general area—in Burrard Inlet and Malaspina Strait—but also to the west

near Porlier Pass and south to Active Pass. There are numerous records throughout the Strait of Juan de Fuca but only a single locality in the San Juan Archipelago, off the east end of Orcas Island. There are a number of collections from scattered localities in Puget Sound—from Possession Sound and Saratoga Passage to Point Monroe on Bainbridge Island, Golden Gardens, Duwamish Head, and Alki Point, as well as in Hood Canal. (Gilbert and Thompson, 1905; Evermann and Goldsborough, 1907; Hubbs, 1928; Bolin, 1936; Smith, 1937; Clemens and Wilby, 1946; Day, 1967; Pearcy et al., 1989)

Icelinus fimbriatus Gilbert, 1890 Fringed sculpin

Another deepwater sculpin, the fringed sculpin is narrowly distributed between Vancouver Island, at least as far north as Bamfield, to southern Baja California at Tortugas Bay. It prefers soft muddy or sandy bottoms at depths of 50–265 m. Records in the Salish Sea are rare and, as far as we know, restricted to the Strait of Georgia. Collections have been made off Patricia Bay in Saanich Inlet, in Satellite Channel, in Departure and Nanoose bays near Nanaimo, off Snake Island, in Pendrell Sound, and off Gifford Island in Desolation Sound. (Bolin, 1936, 1944; McPhail, 1969; Horn and Allen, 1978; Eschmeyer and Herald, 1983; Peden, 1984; Rodriguez-Romero et al., 2008)

Icelinus tenuis Gilbert, 1890 Spotfin sculpin

The spotfin sculpin ranges from Ketchikan and west of Noyes Island (southeastern Alaska) to central Baja California off the San Benito Islands. It is found most often on sandy and silty bottoms, but sometimes in rocky areas as well, at depths of 7-375 m but more commonly between 60 and 100 m. There are apparently no records from the Strait of Juan de Fuca and the San Juan Islands, but its presence is well documented throughout the Strait of Georgia from off the north side of Tumbo Island to Baker Passage and Bute Inlet, including Departure Bay and Burrard Inlet. It is also found at scattered localities in Puget Sound—from off Port Susan, in Saratoga Pass and Possession Sound, off Port Madison, in Fletcher Bay, at Shilshole Bay and Golden Gardens, off Duwamish Head to Alki Point, and south to Tramp Harbor and Colvos Passage. There are records also from Hood Canal—off Holly, Anderson Cove, and Hoodsport. (Evermann and Goldsborough, 1907; Hubbs, 1928; Bolin, 1936; Eschmeyer and Herald, 1983; Lamb and Edgell, 1986, 2010; Humann, 1996; Love, 2011)

Jordania zonope Longfin sculpin Starks, 1895 (Fig. 6A)

The longfin sculpin ranges from Prince William Sound at Danger Island and southeastern Alaska at Baranof Island




Figure 6

Fishes of the Salish Sea: (A) longfin sculpin (*Jordania zonope*), (B) fluffy sculpin (*Oligocottus snyderi*), and (C) silverspotted sculpin (*Blepsias cirrhosis*). © Joseph R. Tomelleri.

to central California at Diablo Canyon. It prefers rocky bottoms where it is often associated with kelp, but sometimes is observed as well clinging vertically to the sides of rock faces, at intertidal depths to about 40 m. Originally described from three specimens—"taken in channel rocks at Point Orchard, near Seattle, by Miss Maud Parker and Mr. Adam Hubbert, members of the Young Naturalists' Society"—it is relatively common in our waters, especially in rocky habitats. Most of the known records in the Salish Sea are from the San Juan Archipelago off San Juan, Brown, Orcas, Lopez, and Shaw islands. There are a few records in the Strait of Juan de Fuca off Sooke, Saxe Point near Victoria, and Tongue Point in the Salt Creek Recreation area on the eastern margin of Crescent Bay. In the Strait of Georgia, it has been collected at Burrard Inlet, at several localities in and around Howe Sound, off Pearson Island, in Pender Harbour, in Jervis Inlet, and at the north end of Texada Island near Sturt Bay. In Puget Sound there are only four known localities: off Washington Park in Anacortes, off Langley Point at the south end of Langley Bay, in Admiralty Inlet off Port Townsend (underwater observations have been recorded off Keystone Jetty as well), and at Orchard Point near Manchester, Washington. (Jordan and Starks, 1895; Bean and Weed, 1920; Schultz, 1930; Bolin, 1937; Clemens and Wilby, 1946; Wilkie, 1963; Peden and Wilson, 1976; Miller and Borton, 1980)

Leptocottus armatus F Girard, 1854a

Pacific staghorn sculpin

The Pacific staghorn sculpin, a scaleless sculpin noted for its long antler-like preopercular spine, ranges from the southeastern Bering Sea at Port Moller to northern Baja California at Punta Bay. It is commonly found in tidepools and in intertidal and subtidal regions of bays and estuaries, to a maximum depth of at least 188 m. It generally prefers muddy, sandy, and broken-shell bottoms and is often associated with eelgrass. Unusually tolerant of freshwater, it sometimes enters lower reaches of coastal rivers and streams. Perhaps our most widespread and commonly collected cottid, it is found in abundance along the entire outer coast and throughout the Salish Sea. (Suckley, 1860; Gilbert 1896c; Evermann and Goldsborough, 1907; Hubbs, 1921; Smith, 1936, 1937; Jones, 1962; Miller and Borton, 1980; Armstrong et al., 1995)

Myoxocephalus polyacanthocephalus Great sculpin (Pallas, 1814)

The great sculpin is distributed from the Bering Sea and Aleutian Islands to the Sea of Okhotsk and eastern Sea of Japan in the west and to Vancouver Island and southern Puget Sound in the east. It is found primarily on sandy and muddy bottoms from the intertidal zone to a depth of 200 m, but it is common as well between 200 and 300 m

and reported to a maximum known depth of 775 m. It is abundant along the entire outer coast of British Columbia and throughout the Salish Sea. (Lord, 1866; Jordan and Gilbert, 1881c, 1881d; Gilbert, 1896c; Evermann and Goldsborough, 1907; Fowler, 1923; Miller and Borton, 1980; Lamb and Edgell, 1986, 2010; Love, 2011)

Oligocottus maculosus Girard, 1856 Tidepool sculpin

Another scaleless sculpin, the tidepool sculpin ranges from the southeastern Bering Sea at the Pribilof Islands to Southern California at Palos Verdes Peninsula. It is exceedingly abundant, especially in the northern part of its distribution (from the Gulf of Alaska to San Francisco Bay) in sheltered intertidal and shallow subtidal areas, including tidepools, but it has also been observed at depths as great as 9 m. It is abundant along the outer coast of British Columbia, including Vancouver Island, and almost everywhere in appropriate habitat throughout the Salish Sea. (Günther, 1860; Evermann and Goldsborough, 1907; Bean and Weed, 1920; Green, 1971; Howe and Richardson²¹; Miller and Borton, 1980; Cross, 1981; Pfister, 2006; Love 2011)

Oligocottus rimensis (Greeley, 1899)

Saddleback sculpin

Ranging from southeastern Alaska at Kakul Narrows to northern Baja California, the saddleback sculpin prefers tidepools and shallow, rocky, and gravelly intertidal areas often associated with kelp, to a depth of 6 m. It is relatively uncommon in the Salish Sea, but it is best known from the San Juan Archipelago, where collections have been made off San Juan, Stuart, Shaw, and Lopez islands. There are a few records in the Strait of Juan de Fuca—in tidepools west and south of Slip Point Light in Clallam Bay, at Tongue Point on the eastern margin of Crescent Bay, off the mouth of the Jordan River, and off Sooke and Victoria—but only two known localities in the Strait of Georgia, at Saturna and Gabriola islands, and three localities in Puget Sound, off Admiralty Head, Carkeek Park, and Golden Gardens. (Evermann and Goldsborough, 1907; Hubbs, 1928; Schultz, 1930; Clemens and Wilby, 1946; Peden and Wilson, 1976; Miller and Borton, 1980; Love, 2011)

Oligocottus snyderi Greeley, in Fluffy sculpin Jordan and Evermann, 1898b (Fig. 6B)

The fluffy sculpin ranges from the western Gulf of Alaska at Chernabura Island, and southeastern Alaska at

²¹Howe, K. M., and S. L. Richardson. 1978. Taxonomic review and meristic variation in marine sculpins (Osteichthyes:Cottidae) of the northeast Pacific Ocean, 142 p. Final report, NOAA-NMFS contract 03-78-MO2-120, 1 January 1978 to 30 September 1978. Northwest Alaska Fish. Cent., Natl. Mar. Fish. Serv., Seattle, WA.

Samsing Cove, near Sitka, to northern Baja California at Punta Cono. It prefers sheltered tidepools and shallow rocky areas, often closely associated with algae, to a depth of 6 m or more. It is relatively common along the outer coast of British Columbia (in and around the Queen Charlotte Islands and off Vancouver Island), Washington, and Oregon but rarely observed in the Salish Sea. It has been collected in Neah, Clallam, Crescent, and Sequim bays along the southern margin of the Strait of Juan de Fuca and off San Juan Island and the southern end of Lopez Island. There are no known records from the Strait of Georgia or Puget Sound. (Bean and Weed, 1920; Hubbs, 1926b, 1928; Quast, 1968; DeLacy et al., 1972; Lamb and Edgell, 1986, 2010; Gilbert and Williams, 2002; Love, 2011)

Paricelinus hopliticus Eigenmann Thornback sculpin and Eigenmann, 1889

The thornback sculpin is distributed from the Gulf of Alaska to Southern California at Cortes Bank off San Diego. It generally prefers rocky bottoms, from near shore to a depth of at least 183 m. Uncommon throughout its range, it is extremely rare in the Salish Sea. With the exception of four unvouchered captures in the western Strait of Juan de Fuca, it is known in the Salish Sea from fewer than a half dozen specimens, all collected from the southern Strait of Georgia in Saanich Inlet, off Porteau in Howe Sound, and the south side of Pearson Island in Malaspina Strait. (Eigenmann and Eigenmann, 1892; Starks and Morris, 1907; Bolin, 1937, 1944; Barraclough and Ketchen, 1963; Day, 1967; Eschmeyer and Herald, 1983; Lamb and Edgell, 1986, 2010; Maslenikov et al., 2013)

Radulinus asprellus Gilbert, 1890 Slim sculpin

The slim sculpin extends from the Bering Sea near the Pribilof Islands, the Aleutians as far west as Unalaska Island, and the western Gulf of Alaska off Kodiak Island, to northern Baja California off the Coronado Islands. It is usually found on soft, muddy bottoms at depths of 18-283 m. The earliest British Columbia record dates from 1903, on the basis of a specimen collected near Nanaimo by the Albatross. It is now well known throughout coastal British Columbia, Washington, and Oregon, and numerous collections have been made throughout the San Juan Islands, the Strait of Georgia at least as far north as Comox, and nearly everywhere in Puget Sound, including Hood Canal. It is represented as well along the full length of the Strait of Juan de Fuca, including 24 specimens collected in May 1992 in Discovery Bay. (Evermann and Goldborough, 1907; Smith, 1937; Hubbs and Schultz, 1941; Bolin, 1944; Grinols, 1965; Quast and Hall, 1972; Simenstad et al.²²; Miller and Borton, 1980; Blackburn and Jackson¹⁷; Maslenikov et al., 2013)

Radulinus boleoides Gilbert, Darter sculpin in Jordan and Evermann, 1898a

The darter sculpin, uncommon throughout its range, extends from east of Kodiak Island to Southern California at Santa Catalina Island and Tanner Bank. Little is known about its ecology, but it is generally collected in rather deep water; the few available collections indicate depths between 15 and 146 m. Extremely rare in the Salish Sea, there are apparently only seven specimens in collections around the world: five from San Juan, Shaw, and O'Neal islands in the San Juan Archipelago and two from Elliott Bay, near Seattle, in Puget Sound. (Starks, 1911; Kincaid, 1919; Hubbs, 1928; Schultz and DeLacy, 1936b; Bolin, 1944; McPhail, 1969; Eschmeyer and Herald, 1983; Brodeur and Rugen, 1994)

Ruscarius meanyi Puget Sound sculpin Jordan and Starks, 1895

Another uncommon cottid, the Puget Sound sculpin extends from Unimak Pass and southeastern Alaska at Fillmore Island to northern California at Cordell Bank, although larvae have been collected from the eastern Aleutian Islands and western Gulf of Alaska, suggesting a much wider distribution than indicated by known adults. It generally inhabits intertidal and subtidal areas, often associated with large rocks or vertical rock faces, to a maximum depth of 82 m, but it is more often confined to depths of 1-20 m. Originally described on the basis of two specimens collected in Puget Sound (presumably at or near Orchard Point on Bainbridge Island) and "named for Mr. Edmond Meany, Secretary of the University of Washington, in recognition of his work in the Young Naturalists' Society," this species has since rarely been collected in the Salish Sea. In addition to the type specimens from Puget Sound, records are limited to off Sooke in the Strait of Juan de Fuca; Shaw and Turn islands in the San Juan Archipelago; and Saanich Peninsula, Howe Sound, and off the south side of Pearson Island in the southern Strait of Georgia. This species was earlier known as Artedius meanyi. (Kincaid, 1919; Rosenblatt and Wilkie, 1963; Peden, 1972; Lea, 1974; Begle, 1989; Love et al., 2005; Love, 2011; Maslenikov et al., 2013)

Scorpaenichthys marmoratus (Ayres, 1854) Cabezon

One of the few eastern Pacific sculpins of commercial importance, the cabezon ranges from southeastern Alaska

²²Simenstad, C. A, J. S. Isakson, and R. E. Nakatani. 1977. Marine fish communities. *In* The environment of Amchitka Island, Alaska (M. L. Merritt and R. G. Fuller, eds.), p. 451–492. TID-26712. Natl. Tech. Inf. Serv., Springfield, VA.

near Sitka to central Baja California at Point Abreojos. It prefers hard rocky bottoms from the intertidal zone to a depth of 76 m, although smaller individuals are sometimes found in tidepools. The adults move inshore at high tide to feed, primarily on crustaceans and mollusks. First recorded in British Columbia waters in 1881 by Jordan and Gilbert, who reported seeing specimens at Victoria, it is very abundant along the outer coasts of Vancouver Island, Washington, and Oregon. There are numerous records as well along the full length of the Strait of Juan de Fuca; throughout the San Juan Islands; the southern Strait of Georgia at least as far north as Frolander Bay in Malapsina Strait; and in Puget Sound, including Hood Canal. (Jordan and Gilbert, 1881c, 1881d; Collins, 1892; Schultz and DeLacy, 1936b; Clemens and Wilby, 1946; Peden and Wilson, 1976, Miller and Borton, 1980; Cope and Key²³)

Synchirus gilli Bean, 1890a Manacled sculpin

Named for having the pectoral fins fused across the breast, a character that readily distinguishes it from all other eastern Pacific cottids, the manacled sculpin ranges from Unalaska Island in the Aleutians and the western Gulf of Alaska to Southern California at San Miguel Island. It is commonly observed in tidepools and shallow inter- and subtidal waters, often associated with kelp, and sometimes seen clinging to pilings, rocks, and other objects. Although apparently common in parts of its range, it is seldom collected in the Salish Sea. There are a few records off Sooke and Saxe Point in the Strait of Juan de Fuca; near San Juan, Brown, Shaw, and Stuart islands in the San Juan Archipelago; from scattered localities in the southern Strait of Georgia, including Departure Bay, Howe Sound, and Saturna, Gabriola, Popham, and Texada islands; and in Puget Sound, including Port Townsend, North Beach, Alki Point, West Seattle, Point Defiance, and off Bangor in Hood Canal. (Evermann and Goldsborough, 1907; Schultz, 1930; Chapman and DeLacy, 1933; Miller and Erdman, 1948; Walker, 1953; Eschmeyer and Herald, 1983; Orsi et al., 1991)

Triglops macellus (Bean, 1884a) Roughspine sculpin

The roughspine sculpin ranges from the eastern Bering Sea, from just north of St. Matthew and Nunivak islands, to the Aleutians as far west as the Near Islands, and extending southeast to the Gulf of Alaska, British Columbia, and Washington at Grays Harbor. It is generally found on flat, soft bottoms in middle-shelf regions at

depths ranging from 18–350 m. Uncommon in the Salish Sea, it has been recorded at widely scattered localities in the Strait of Juan de Fuca (off Clallam Bay and Port Angeles), in the San Juan Archipelago (San Juan, Orcas, and Lopez islands), off Bellingham, in the southern Strait of Georgia (Burrard Inlet, English Bay, and Howe Sound), and in Puget Sound (Saratoga Passage, Possession Sound, Agate Pass, Port Madison, Golden Gardens, Duwamish Head to Alki Point, and Colvos Passage at Camp Sealth), including Hood Canal at Big Beef Harbor. (Starks, 1911; Chapman and DeLacy, 1933; DeLacy et al., 1972; Quast and Hall, 1972; Miller and Borton, 1980; Allen and Smith, 1988; Pietsch, 1993; Maslenikov et al., 2013)

Triglops pingelii Reinhardt, 1837 Ribbed sculpin

The ribbed sculpin is a wide-ranging circumpolar species, known throughout the coastal shelf regions of the Arctic and north Atlantic and Pacific oceans. On the Pacific side it ranges from the Beaufort, Chukchi, and Bering seas, and throughout the Aleutian Islands as far west as Stalemate Bank, to the Sea of Japan off Hokkaido in the west and to the Gulf of Alaska, British Columbia, and Puget Sound in the east. A benthic species preferring flat soft bottoms, it occupies a wide vertical distribution, ranging from 4-482 m but more commonly taken at depths of 20-150 m. The earliest records in the Salish Sea are based on at least two specimens collected in 1891 by the Albatross near Victoria. Since then, additional individuals have been taken off Victoria and other nearby localities at the eastern end of the Strait of Juan de Fuca, including Sooke, Esquimalt, and Port Angeles. It is known as well from scattered localities throughout the San Juan Archipelago and at nearby James and Mandarte islands, as well as in Hale Passage and Bellingham Bay. In Puget Sound, localities include in Deception Pass, off Admiralty Head, near Marrowstone Island, in Mutiny Bay, off Gedney Island, at Port Ludlow, between Point No Point and Possession Point, in Agate Pass, in Port Orchard Bay, and off Golden Gardens. There are no known records in the Strait of Georgia north of Birch Bay, Washington. (Gilbert, 1896c; Starks, 1896; Evermann and Goldsborough, 1907; Fowler, 1923; Clemens and Wilby, 1946; Quast and Hall, 1972; Miller and Borton, 1980; Allen and Smith, 1988; Pietsch, 1993)

Hemitripteridae

Spiny sculpins

Blepsias cirrhosus (Pallas, 1814) (Fig. 6C) Silverspotted sculpin

Perhaps the most beautiful of all the cottids, the silverspotted sculpin ranges from the southeastern Bering Sea, and the Aleutians at Attu Island, to the Kuril Islands and the seas of Okhotsk and Japan in the west

²³Cope, J. M., and M. Key. 2009. Status of cabezon (*Scorpaenichthys marmoratus*) in California and Oregon waters as assessed in 2009, 418 p. Fish. Res. Analysis Mon. Div., Northwest Fish. Sci. Cent., Natl. Mar. Fish. Serv., Seattle, WA. [Available at http://www.pcouncil.org/wp-content/uploads/Cabezon09_FINAL.pdf.]

and to British Columbia and central California off San Simeon in the east. Found on rocky bottoms and often associated with algae, it occupies intertidal and subtidal depths to a maximum of about 37 m. It is relatively common along the outer coast of Vancouver Island and wide spread in the Salish Sea—ranging from Cape Flattery to Clallam Bay, Tongue Point, Sooke, Victoria, Port Angeles, and Sequim Bay in the Strait of Juan de Fuca; almost everywhere in and around the San Juan Islands; in the southern Strait of Georgia as far north as Burrard Inlet at the mouth of Beaver Creek; and in Puget Sound as far south as the Tacoma Narrows, with a single known record from off Hood Head in Hood Canal. (Steindachner, 1876; Jordan and Gilbert, 1881c, 1881d; Jordan and Jouy, 1881; Starks, 1896; Evermann and Goldsborough, 1907; Wilimovsky, 1964; Isakson et al.²⁴)

Nautichthys oculofasciatus (Girard, 1858a) (Fig. 7A)

Sailfin sculpin

Another beautiful sculpin, the sailfin sculpin extends from the Shumagin Islands in the eastern Aleutians to Southern California at San Miguel Island. It is found on rocky bottoms, often associated with algae, in tidepools and the intertidal zone to a depth of 110 m. It is common along the outer coast of Vancouver Island and abundant almost everywhere in the Salish Sea, including the Strait of Juan de Fuca, the San Juan Archipelago, the Strait of Georgia at least as far north as Jervis Inlet, and the full length of Puget Sound, including Hood Canal. (Suckley, 1860; Steindachner, 1876; Jordan and Gilbert, 1881c, 1881d; Starks, 1896; Fowler, 1923; Bolin, 1944; Peden and Wilson, 1976; Miller and Borton, 1980; Yabe et al., 1983; Maslenikov et al., 2013)

Agonidae

Poachers

Agonopsis vulsa (Jordan Northern spearnose poacher and Gilbert, 1880o)

The northern spearnose poacher ranges from the northern Gulf of Alaska at Kachemak Bay to Southern California off Point Loma. It usually inhabits soft and muddy or sandy bottoms at depths of 5–393 m (more commonly between 10 and 180 m). The species is sometimes found as well in the intertidal zone and less often in tidepools. It is very abundant throughout the San Juan Archipelago but less so in other parts of the Salish Sea. In the Strait of Juan de Fuca, it has been collected off Esquimalt and Victoria and in Sequim Bay. In the Strait of Georgia, it has been found off Saturna and Mayne islands and in Burrard Inlet, English Bay, and Howe Sound. It has also been taken at scattered localities throughout most

of Puget Sound, including Hood Canal. This species was previously known as *Agonopsis emmelane* (Jordan and Starks, 1895). (Jordan and Starks, 1895; Starks, 1896, 1911; Evermann and Goldsborough, 1907; Bean and Weed, 1920; Fowler, 1923; Smith, 1936, 1937; DeLacy et al., 1972; Miller and Borton, 1980)

Anoplagonus inermis Smooth alligatorfish (Günther, 1860)

The smooth alligatorfish is distributed from the Aleutian Islands at Petrel Bank to northern California off Point Arena. It is usually found on sandy, gravelly, or rocky bottoms, often near rock outcropping, at depths from 2 m to at least 114 m. Common throughout the San Juan Archipelago and in and around Burrard Inlet and Howe Sound in the southern Strait of Georgia, with a few more northern records in Nanoose Bay and off the south side of Pearson Island in the Malaspina Strait, it is relatively rare almost everywhere else in the Salish Sea. Known localities in the Strait of Juan de Fuca include off Sooke, Victoria, Saxe Point, Port Angeles, and Dungeness Bay and in Puget Sound, off Port Ludlow, the mouth of Hood Canal, Point No Point, and near Seattle off the entrance to the Ballard Locks. (Gilbert, 1896c; Starks, 1896, 1911; Evermann and Goldsborough, 1907; Clemens and Wilby, 1946; Miller and Borton, 1980; Kanayama, 1991; Love, 2011)

Bathyagonus alascanus Gray starsnout (Gilbert, 1896a)

One of several members of the genus *Bathyagonus* named for the conspicuous cluster of spines at the extreme tip of the snout, the gray starsnout ranges from the southeastern Bering Sea west of the Pribilofs and the Andreanof Islands in the central Aleutians to northern California. It is usually found on sandy or muddy bottoms at depths of 18-252 m. This species is relatively common in and around Burrard Inlet, in English Bay, and Howe Sound in the southern Strait of Georgia-with a single record farther north off Maude Island in Skidgate Inlet and another to the south off Saturna Island-but there have been fewer than a dozen captures in the San Juan Islands, and it is rare almost everywhere else in the Salish Sea. There are only three known localities in the Strait of Juan de Fuca-off Cape Flattery, west of Race Rocks, and in Discovery Bay. Only eight localities are known in Puget Sound—off Useless Bay at the southern end of Whidbey Island, Port Madison, Fletcher Bay on the west side of Bainbridge Island, off Golden Gardens, West Point, Alki Point, Seahurst, and Des Moines. This species was known earlier as Asterotheca alascana. (Miles, 1918; Kincaid, 1919; Shelford et al., 1935; Wilimovsky, 1954; Grinols, 1965; Delacy et al., 1972; Fitch, 1973; Miller and Borton, 1980; Kanayama, 1991; Maslenikov et al., 2013)

²⁴Isakson, J. S., J. P. Houghton, D. E. Rogers, and S. S. Parker. 1986. Fish use of inshore habitats north of the Alaska Peninsula: June–September 1984 and June–July 1985. NOAA, OCSEAP Final Rep. 55(1988):1–380.




Figure 7

Fishes of the Salish Sea: (A) sailfin sculpin (Nautichthys oculofasciatus) and (B) fourhorn poacher (Hypsagonus quadricornis). © Joseph R. Tomelleri.

Bathyagonus infraspinatus Spinycheek starsnout (Gilbert, 1904)

The spinycheek starsnout is another relatively rare poacher in the Salish Sea. It ranges from the southeastern Bering Sea near the Pribilofs and Islands of Four Mountains to northern California near Eureka, and it inhabits sandy and muddy bottoms at depths of 6-183 m. The earliest British Columbia record is based on a specimen collected in 1913 at Nanoose Bay in the Strait of Georgia. Additional Canadian collections have since been made south of Cherry Point, in and around Departure Bay, Burrard Inlet, and English Bay, and the northernmost locality is apparently Baynes Sound northwest of Denman Island. In the San Juan Archipelago most of the known material is from East Sound and off the east side of Lopez Island, with only a few individuals taken near Friday Harbor on San Juan Island. In Puget Sound it has been taken in Skagit Bay, off Penn Cove, in Saratoga Pass, and in Point Gardner Bay; off Port Madison near Agate Pass; Carkeek Park, Golden Gardens, and Meadow Point; and off Thorndike and Dabob bays in Hood Canal. With the exception of a few specimens collected off Cape Flattery, there are no known localities in the Strait of Juan de Fuca. This species was previously known as Asterotheca infraspinata. (Gilbert and Thompson, 1905; Starks, 1911; Kincaid, 1919; Schultz and DeLacy, 1936b; Clemens and Wilby, 1946; Fitch, 1973; Miller and Borton, 1980; Kanayama, 1991)

Bathyagonus nigripinnis Blackfin poacher Gilbert, 1890

The blackfin poacher is widely distributed, ranging from the Bering Sea and Aleutians to the Commander Islands, southeastern Kamchatka, the Kuril Islands, and central Honshu, Japan, in the west and to northern California off Eureka in the east. One of the few deepwater poachers, it generally occupies soft and sandy or muddy bottoms, most often on outer shelf and upper slopes, at depths from 18 m to at least 1250 m, and most often found between 50 and 800 m. The vast majority of records in the Salish Sea are from northeastern Puget Sound, concentrated in waters between the mainland and Camano Island and the southern end of Whidbey Island, in Port Susan, Tulalip Bay, off Gedney Island, and Possession Sound and south to Mukilteo. Significant numbers have also been taken in Saratoga Passage, from off Penn Cove and Point Demock, and south to Langley and Camano Head, but it is surprisingly rare everywhere else. There are a few records farther south in Puget Sound, one near Point Jefferson and three in Dabob Bay and off Holly in Hood Canal, and there are several known localities in the southern Strait of Georgia, including in Nanaimo Harbour, Burrard Inlet, and English Bay. The single recorded capture in the San Juan Islands is a specimen taken in Deadman Bay on the west side of San Juan Island in spring 1977. There are no known localities in the Strait of Juan de Fuca. (Gilbert, 1896a; Schultz and DeLacy, 1936b; Clemens and Wilby, 1946; Kendall, 1966; Quast and Hall, 1972; Miller and Borton, 1980; Kanayama, 1991)

Bathyagonus pentacanthus Bigeye poacher (Gilbert, 1890)

Another deep-dwelling poacher, the bigeye poacher extends from the Near Islands in the western Aleutians and the western Gulf of Alaska near Chirikof Island to Cortes Bank near San Diego, California. It usually occupies muddy or sandy bottoms at depths of 100-375 m, but it has been reported to a depth of 910 m. Rare in the Salish Sea, there are only a few, widely scattered records—off the mouth of the Jordan River and northeast of Dungeness Spit in the Strait of Juan de Fuca; in Eagle Cove and Friday Harbor on the west side of San Juan Island; off Galiano Island in the southern Strait of Georgia; and in Puget Sound at the mouth of Hood Canal, off Meadow Point on the east side of Bainbridge Island, near Golden Gardens, between Duwamish Head and Alki Point, and off Seahurst. This species was previously known as Asterotheca pentacantha. (Evermann and Goldsborough, 1907; Starks and Morris, 1907; Schultz and DeLacy, 1936b; Clemens and Wilby, 1961; Quast and Hall, 1972; Fitch, 1973; Miller and Borton, 1980; Lamb and Edgell, 1986, 2010; Kanayama, 1991; Maslenikov et al., 2013)

Bothragonus swanii (Steindachner, 1876) Rockhead

Another rare poacher in the Salish Sea, the rockhead ranges from the western Gulf of Alaska at Kodiak Island to central California at Lion Rock, San Luis Obispo County. It is usually found along exposed coasts in the intertidal zone to a depth of about 18 m, but often in rocky or pebbly tidepools, and associated with algae, sponges, and various other small organisms. Known localities in the Salish Sea are limited to Tongue Point and off Victoria in the Strait of Juan de Fuca; various collecting sites on the west side of San Juan Island and off Iceberg Point on Lopez Island; and off Port Townsend in Puget Sound. (Eigenmann and Eigenmann, 1892; Jordan and Starks, 1895; Kincaid, 1919; Bean and Weed, 1920; Hubbs, 1928; Schultz, 1930; Schultz and DeLacy, 1936b; Walker, 1953; Leipertz, 1988)

Chesnonia verrucosa Warty poacher (Lockington, 1880c)

The warty poacher is an extremely rare resident of the Salish Sea, extending from the southeastern Bering Sea at Bristol Bay, the eastern Gulf of Alaska at Shelikof Bay, and southern British Columbia off Vancouver Island to central California off Point Montara. It is found on soft, muddy bottoms at depths of 18–274 m. Only three localities in the Salish Sea have been recorded: one from off Rosario Beach near Deception Pass (on the basis of an underwater photograph), another from off Port Madison, and a third from off the northern tip of West Point near Seattle. This species was known earlier as *Ocella verrucosa*. (Jordan and Evermann, 1898a; Barraclough, 1947; Dryfoos, 1961; Gruchy, 1969; Bailey and Gruchy, 1970; Quast and Hall, 1972; Allen and Smith, 1988)

Hypsagonus quadricornis Fourhorn poacher (Valenciennes, 1829) (Fig. 7B)

One of the most ornate of the North Pacific poachers, perhaps eclipsed only by the extraordinary dragon poacher, Percis japonica, of the western North Pacific, the fourhorn poacher ranges from the northeastern Chukchi Sea, Bering Sea, and the western Aleutians at Attu Island to the Commander Islands and the Sea of Okhotsk and northern Sea of Japan in the west and to British Columbia and Puget Sound in the east. It prefers sandy, gravelly, or rocky bottoms at depths of 15-452 m but is more commonly found at shallower depths of 200 m or less. In the Salish Sea, it is common throughout the San Juan Islands but rare everywhere else. There are a few records at the eastern end of the Strait of Juan de Fuca off Victoria, Port Angeles, and Admiralty Head, and in Puget Sound at the east end of Deception Pass and off the northern tip of Marrowstone Island. There are no known localities in the Strait of Georgia. (Gilbert, 1896a; Evermann and Goldsborough, 1907; Heath, 1910; Starks, 1911; Schultz and DeLacy, 1936b; Clemens and Wilby, 1946; Miller and Borton, 1980; Kanayama, 1991; Jensen, 2005; Love, 2011; Maslenikov et al., 2013)

Odontopyxis trispinosa Pygmy poacher Lockington, 1880b

The pygmy poacher ranges from the southeastern Bering Sea and the Gulf of Alaska at Prince William Sound to Baja California off Cedros Island. It inhabits muddy or sandy bottoms at depths of 5–373 m. In the Salish Sea, this species has been collected off Ediz Hook, near Port Angeles; at numerous localities throughout the San Juan Archipelago; in the southern Strait of Georgia in Pylades Channel between Gabriola and Link islands, Departure Bay near Nanaimo, Burrard Inlet, and off Bowen Island; and throughout Puget Sound, including Hood Canal. It is especially abundant off Port Madison, the west side of Bainbridge Island, between Duwamish Head and Alki Point, and in Case and Eld inlets. (Jordan and Starks,

1895; Gilbert, 1896b; Starks, 1896, 1911; Shelford et al., 1935; Wismer and Swanson, 1935; Kendall, 1966; Peden and Wilson, 1976; Miller and Borton, 1980; Kanayama, 1991; Busby and Ambrose, 1993)

Pallasina barbata Tubenose poacher (Steindachner, 1876)

Extending from the eastern Chukchi and Bering seas, St. Lawrence Island, and the Aleutians to the Commander Islands and southern Kamchatka through the Kuril Islands and Okhotsk and Japan seas to Wonsan, South Korea, in the west and to northern California at Bodega Bay in the east, the tubenose poacher is usually found in inter- and subtidal regions to a depth of 128 m and is often associated with algae and eelgrass over sandy or gravelly bottoms. One of the few poachers that consistently and actively swims well off the bottom, it is relatively uncommon in the Salish Sea. There are a few records from the Strait of Juan de Fuca, from off the mouth of the Jordan River to Port Angeles, Victoria, and Sequim and Dungeness bays; in the southern Strait of Georgia, just south of Cherry Point; in the Bellingham area off Lummi Bay, Wildcat Cove, and Padilla Bay; and from Puget Sound, in Kilisut Harbor and off Port Ludlow and Edwards Point. The vast majority of known records in the Salish Sea, however, come from the San Juan Archipelago where numerous collections have been made off San Juan, Lopez, Shaw, and St. Johns islands. (Starks, 1896, 1911; Powers, 1921; Schultz and DeLacy, 1936b; Miller and Borton, 1980; Lamb and Edgell, 1986, 2010; Kanayama, 1991; Love, 2011)

Podothecus accipenserinus Sturgeon poacher (Tilesius, 1813)

One of the more common and widely distributed North Pacific poachers, the sturgeon poacher ranges from the Bering Sea and Aleutian Islands at Attu to the Commander Islands, the Sea of Okhotsk, southwestern Kamchatka, and the Kuril Islands in the west and to northern California at Point Reyes in the east. It typically occupies soft bottoms at depths of 2-300 m. Common along the coast of British Columbia, Washington, and Oregon, it has been collected at both ends of the Strait of Juan de Fuca, especially in Port Angeles Harbor, Sequim Bay, west and southwest of Protection Island, in open water west of McArthur Bank, and off West Beach on the northern end of Whidbey Island. It is abundant in and around the San Juan Islands, in Bellingham and Padilla bays, in the southern Strait of Georgia at least as far north as Departure Bay and Burrard Inlet, and nearly everywhere in Puget Sound, including Hood Canal. This species was previously called Agonus acipenserinus. (Günther, 1860; Gill, 1861b; Jordan and Gilbert, 1881c, 1881d; Gilbert, 1896a; Fowler, 1923; Miller and Borton,

1980; Lamb and Edgell, 1986, 2010; Kanayama, 1991; Love, 2011)

Stellerina xyosterna Pricklebreast poacher (Jordan and Gilbert, 1880f)

The pricklebreast poacher extends from Icy Bay, Alaska, and off Fife Point on the northeast coast of the Queen Charlotte Islands to central Baja California at San Carlos Bay. It is usually found on muddy or sandy bottoms at depths of 5–75 m. Its presence in the Salish Sea is based on a single 83-mm standard-length specimen collected on 2 February 1965 by William E. Barraclough at a depth of 91 m off Sheringham Point Lighthouse on the southern coast of Vancouver Island in the Strait of Juan de Fuca. (Jordan et al., 1930; Schultz and DeLacy, 1936b; Freeman, 1951; Bond, 1959; Gruchy, 1970; Miller and Lea, 1972; Barraclough and Peden, 1977; Peden and Jamieson, 1988)

Xeneretmus latifrons (Gilbert, 1890) Blacktip poacher

The blacktip poacher extends from the northern Queen Charlotte Islands at Rennell Sound and Skidegate Channel to northern Baja California off Cape Colnett. It prefers sandy and muddy bottoms at depths of 18-400 m. It is extremely abundant in appropriate habitat throughout Puget Sound, including Hood Canal, but rare almost everywhere else in the Salish Sea. In the Strait of Juan de Fuca it has apparently been collected only in Discovery Bay, and there is only a single record in the San Juan Archipelago—three specimens said to have been collected off the dock at the University of Washington Friday Harbor Laboratories on San Juan Island. In the southern Strait of Georgia it has been collected off Gabriola Island, in Burrard Inlet, off Bowen Island, in Pendrell Sound, in Narrows Inlet, and off Popham and Denman islands. (Evermann and Goldsborough, 1907; Starks and Morris, 1907; Starks, 1911; Schultz and DeLacy, 1936b; Smith, 1937, Pearcy, 1978; Miller and Borton, 1980; Leipertz, 1985; Kanayama, 1991; Busby and Ambrose, 1993)

Xeneretmus leiops Gilbert, 1915 Smootheye poacher

Rarely encountered throughout its range, the smootheye poacher extends from the northern Gulf of Alaska to Southern California off Santa Catalina Island. It is usually found on soft bottoms at depths of 37–400 m. Although represented at several localities off the outer coasts of Vancouver Island, Washington, and Oregon, its presence in the Salish Sea is based on a single specimen reported by Barraclough and Peden from the Strait of Juan de Fuca. A record of a specimen said to have been taken off Stanley Park near Vancouver in May 1963 was based on a cataloging error. Another individual cited by Leipertz from Neah Bay was actually collected far out to

sea, southwest of La Pérouse Bank, and cannot be considered part of the ichthyofauna of the Salish Sea. (Bolin, 1937; Fitch, 1966, 1973; Miller and Lea, 1972; Ginn and Bond, 1973; Barraclough and Peden, 1977; Leipertz, 1985; Peden and Jamieson, 1988; Pearcy et al., 1989; Kanayama, 1991; Maslenikov et al., 2013)

Xeneretmus triacanthus Bluespotted poacher (Gilbert, 1890)

Ranging from northern British Columbia at Kwatna Inlet to northern Baja California at Punta Baja, this poacher inhabits sandy and muddy bottoms at depths of 73–373 m. It is fairly common in Puget Sound, known from scattered localities that extend from Saratoga Passage to the southern end of Case Inlet, with a single record in Hood Canal off Brinnon, but extremely rare or absent everywhere else in the Salish Sea. There is a single recorded capture in the San Juan Channel off Friday Harbor and another in Bellingham Bay, but there are no known occurrences in the straits of Juan de Fuca or Georgia. (Jordan and Starks, 1895; Wismer and Swanson, 1935; Schultz and DeLacy, 1936b; Freeman, 1951; Peden and Gruchy, 1971; Miller and Borton, 1980; Leipertz, 1985; Kanayama, 1991)

Psychrolutidae

Fathead sculpins

Dasycottus setiger Bean, 1890b Spinyhead sculpin

The spinyhead sculpin is a widely distributed North Pacific species, ranging from the Bering Sea (at Navarin Canyon) and Aleutians to the Commander Islands, the Okhotsk Sea, Sea of Japan, and the Pacific coast of northern Honshu in the west and to Washington State in the east. It prefers soft silty bottoms at depths of 15-850 m but is more often concentrated on mid- to upper shelf regions at depths of 50-300 m. There are numerous vouchered localities throughout the San Juan Archipelago (especially in East and West sounds off Orcas Island); in Bellingham Bay; throughout the Strait of Georgia, from Cowichan Bay in the west and Cherry Point in the east to Comox and Bute Inlet in the far north; and in Puget Sound from Skagit Bay to Case Inlet, including several scattered records in Hood Canal. In the Strait of Juan de Fuca it has been taken off Green Point, in Sequim and Discovery bays, and off the west end of Protection Island. (Jordan and Starks, 1895; Evermann and Goldsborough, 1907; Starks, 1911; Wismer and Swanson, 1935; Smith, 1936, 1937; Clemens and Wilby, 1946; Lamb and Edgell, 1986, 2010; Love, 2011)

Malacocottus kincaidi Blackfin sculpin Gilbert and Thompson, 1905

The blackfin sculpin has a remarkably narrow geographic distribution, extending only from British Columbia to

Puget Sound. Although it has been reported several times from Alaska, all relevant material has since been reallocated to the closely related darkfin sculpin, Malacocottus zonurus. Not much is known about the ecology of the blackfin sculpin, but it is most often trawled off flat muddy bottoms at depths of 18-468 m. This species was originally described in 1905 from specimens collected by Trevor Kincaid off Brinnon in central Hood Canal, and that part of Puget Sound, from Dabob Bay to the mouth of The Big Bend, has been the major source of collections of this species since then. Additional Puget Sound localities are few and far between: Skagit Bay, Saratoga Passage, Port Gamble, and Carr Inlet. In the San Juan Archipelago there are only two known records: from San Juan Island off Friday Harbor and in San Juan Channel west of Jones Island. In the Strait of Georgia it has been taken off Entrance Island near Nanaimo and at numerous points in and around Burrard Inlet, English Bay, and Howe Sound. There are apparently no known occurrences in the Strait of Juan de Fuca. (Gilbert and Thompson, 1905; Hubbs, 1928; Schultz and DeLacy, 1936b; Smith, 1936, 1937; Clemens and Wilby 1946; Lamb and Edgell, 1986, 2010; Vogt, 1987; Stevenson, 2015)

Psychrolutes paradoxus Günther, 1861 Tadpole sculpin

The tadpole sculpin ranges from the Bering Sea at Norton Sound, and the western Aleutian Islands, to Cape Olyutorskiy, the Commander Islands, the Okhotsk Sea, and Sea of Japan in the west, and to Puget Sound in the east. It inhabits soft or rocky bottoms at depths of 9-240 m. The species is rather common throughout the Salish Sea, known from numerous collection sites throughout the San Juan Archipelago; in Bellingham, Samish, and Padilla bays; and in Puget Sound from Admiralty Inlet and Similk and Skagit bays south to Carr Inlet, including Hood Canal at least as far south as Lilliwaup. In the Strait of Juan de Fuca it has been taken in Neah Bay, off the mouth of the Jordan River, at Port Angeles, off West Beach, and on the northwest side of Whidbey Island just south of the entrance to Deception Pass; and in the Strait of Georgia, near Cherry Point, off Pender and Saturna islands, and in Burrard and Skidegate inlets. (Jordan and Gilbert, 1881c, 1881d; Bean, 1882a, 1890b; Gilbert, 1896c; Schultz and DeLacy, 1936b; Clemens and Wilby, 1946; Stein and Bond, 1978; Miller and Borton, 1980; Maslenikov et al., 2013)

Psychrolutes sigalutes Soft sculpin (Jordan and Starks, 1895)

The soft sculpin extends from the Aleutians off Adak to the Commander Islands in the west and southern Puget Sound in the east. It prefers rocky bottoms, from near shore to depths of at least 225 m, where it is often associated with sponges and algae. Uncommon in the Salish Sea, it has been collected off Port Angeles in the Strait of Juan de Fuca; at scattered localities throughout the San Juan Islands; in Bellingham Bay; in English Bay and Howe Sound in the southern Strait of Georgia; and in Puget Sound, at scattered localities from Saratoga Passage and Port Susan south to Case Inlet, with a single record in Hood Canal off Chinom Point. This species was previously known as *Gilbertidia sigalutes*. (Evermann and Goldsborough, 1907; Starks, 1911; Hubbs, 1928; Shelford et al., 1935; Schultz and DeLacy, 1936b; Clemens and Wilby, 1946; Wilimovsky, 1964; Peden and Wilson, 1976; Miller and Borton, 1980)

Cyclopteridae

Lumpfishes

Eumicrotremus orbis (Günther, 1861)

Pacific spiny lumpsucker

Extending from the northern Bering Sea at the Gulf of Anadyr to the Sea of Okhotsk and Hokkaido, Japan, in the west, and to Puget Sound in the east, the Pacific spiny lumpsucker is found most often on sandy or pebbly bottoms, usually at a depth of 200 m or less but reported to a depth of 575 m. In the Salish Sea, it is most abundant in and around the San Juan Archipelago, and in the southern Strait of Georgia where localities include James and Saturna islands, Porlier Pass, Departure Bay, Burrard Inlet, and English Bay. There are numerous records in the western Strait of Juan de Fuca, as well as off Sooke and Esquimalt and in Sequim Bay and in Puget Sound, from widely scattered localities that include Similk and Skagit bays, Admiralty Inlet at Mutiny Bay and the mouth of Hood Canal, Colvos Passage near Tacoma, Carr Inlet east of Cutts Island, off Stretch Island, Devils Head, and in Cormorant Passage near Ketron Island. (Jordan, 1884; Jordan and Starks, 1895; Evermann and Goldsborough, 1907; Schultz and DeLacy, 1936b; Miller and Borton, 1980; Lamb and Edgell, 1986, 2010; Allen and Smith, 1988)

Liparidae

Snailfishes

Careproctus melanurus Gilbert, 1892 (Fig. 8A)

Blacktail snailfish

A common snailfish typically found in waters deeper than 400 m on the upper continental slope, the blacktail snailfish extends from the Bering Sea and Aleutian Islands to northern Honshu, Japan, in the west, and to Baja California in the east, at depths of 61 to 2286 m. It is relatively abundant off the coasts of British Columbia, Washington, and Oregon but known from only a very few scattered records in the Salish Sea: off Cape Flattery and Neah and Makah bays; in Bellingham Bay; and off Three Tree Point (Point Pully) in central Puget Sound. (Burke, 1930; Clemens and Wilby, 1961; Miller and Borton, 1980; Love et al., 2005; Love, 2011)




Figure 8

Fishes of the Salish Sea: (A) blacktail snailfish (*Careproctus melanurus*), (B) striped seaperch (*Embiotoca lateralis*), and (C) northern ronquil (*Ronquilus jordani*). © Joseph R. Tomelleri.

Liparis callyodon (Pallas, 1814) Spotted snailfish

The spotted snailfish ranges from the northern Bering Sea and the Aleutians to the Commander and Kuril islands in the west, and to Oregon in the east. It is typically found on rocky shores in tidepools and the intertidal zone to a maximum depth of 20 m. In the Salish Sea it is abundant in the San Juan Archipelago, especially around San Juan Island and the southern tip of Lopez Island, but rarely encountered elsewhere. There are scattered records in the Strait of Juan de Fuca off Sooke, Victoria, and Port Angeles; in the Strait of Georgia between Satellite and Stuart islands and in the far north at Discovery Passage and Bute Inlet; and in Puget Sound off Port Townsend and in Deception Pass. (Jordan and Starks, 1895; Evermann and Goldsborough, 1907; Starks, 1911; Bean and Weed, 1920; Burke, 1930; Schultz and DeLacy, 1936b; Clemens and Wilby, 1961; Miller and Borton, 1980; Love et al., 2005)

Liparis cyclopus Günther, 1861

Ribbon snailfish

Extending from the southeastern Bering Sea and throughout the Aleutian Islands to the Commander Islands and Kamchatka at Petropavlovsk in the west, and to Oregon in the east, the ribbon snailfish is found in tidepools and the intertidal to a depth of 183 m. Like its close relative, the spotted snailfish, it has been collected at numerous localities throughout the San Juan Archipelago and in Puget Sound (from Port Townsend and the entrance to Hood Canal to Point Defiance and Eld Inlet) but found less frequently in other parts of the Salish Sea. In the Strait of Juan de Fuca there are records off Sooke, Esquimalt Harbour, Victoria, Port Angeles, Discovery Bay, and Smith Island; and in the Strait of Georgia off Saturna Island and Stanley Park. (Eigenmann and Eigenmann, 1892; Gilbert, 1896c; Jordan and Starks, 1895; Starks, 1911; Kincaid, 1919; Burke, 1930; Clemens and Wilby, 1961; Miller and Borton, 1980; Love et al., 2005)

Liparis dennyi Marbled snailfish Jordan and Starks, 1895

The marbled snailfish was described by Jordan and Starks from a specimen collected in Admiralty Inlet by members of the Young Naturalists' Society and named for Charles Latimer Denny, "in recognition of his active and intelligent interest in the natural history of Washington." Extending from the eastern Aleutian Islands to the southern end of its range in the Salish Sea, it is found on sandy and silty bottoms throughout our region, recorded from the intertidal to a depth of 225 m. It is most abundant in and around the San Juan Islands, with scattered records in the Strait of Juan de Fuca, off Race Rocks,

Port Angeles, and Smith Island, and in Bellingham Bay. In the southern Strait of Georgia, it is known from off Saturna Island, Active Pass, Burrard Inlet, English Bay, Denman Island, and Nanoose Bay. In Puget Sound, known localities include off Ebeys Landing at the entrance to Admiralty Inlet, Saratoga Passage, off Gedney Island, in and around Port Ludlow, Port Madison, Golden Gardens and Shilshole Bay, Colvos Passage, and Case Inlet. (Gilbert, 1896c; Starks, 1896, 1911; Gilbert and Thompson, 1905; Kincaid, 1919; Burke, 1930; Clemens and Wilby, 1961; Miller and Borton, 1980; Love et al., 2005; Lamb and Edgell, 2010)

Liparis florae Tidepool snailfish (Jordan and Starks, 1895)

Originally described by Jordan and Starks from a specimen collected at Waadah Island in Neah Bay, the tidepole snailfish is common along exposed coasts in rocky tidepools and the intertidal to a depth of 15 m, ranging from the Gulf of Alaska at Kodiak Island to Southern California at King Harbor. It is extremely abundant in the San Juan Archipelago, especially around San Juan Island and the southern end of Lopez Island, and in the Strait of Juan de Fuca, where it extends in appropriate habitat from Cape Flattery and Tatoosh Island to Sooke, Victoria, and Port Angeles. However, it is very rarely seen in other parts of the Salish Sea. In the Strait of Georgia it has been collected off Saanich, in False Narrows, Discovery Bay, Burrard Inlet, and off Texada Island. In Puget Sound, it has been collected in Deception Pass and off Richmond Beach, Golden Gardens, West Point, and Manchester. (Kincaid, 1919; Burke, 1930; Hubbs and Schultz, 1934; Clemens and Wilby, 1961; Wilimovsky, 1964; Miller and Borton, 1980; Love et al., 2005; Love, 2011)

Liparis fucensis Gilbert, 1896a

Slipskin snailfish

Originally described by Gilbert from "numerous specimens dredged by the Albatross in the Straits of Fuca" at depths of 183-276 m, but since recorded on rocky bottoms at depths of 4-388 m, the slipskin snailfish ranges from the southeastern Bering Sea, and the eastern Aleutian Islands at Unimak Pass, to central California at San Simeon. It is relatively common in the Salish Sea, known from widely scattered localities along the Strait of Juan de Fuca, from Tatoosh Island and Makah and Clallam bays to Sooke, Saxe Point, Port Angeles, and Green Point. It is found as well in and around the San Juan Islands and in the southern Strait of Georgia from off the mouth of the Fraser River and in Burrard Inlet and English Bay. In Puget Sound it has been collected in Deception Pass, off Marrowstone and Gedney islands, and off Everett, Port Ludlow and Foulweather Bluff near the

entrance to Hood Canal, Edmonds, Richmond Beach, Golden Gardens, West Point, Manchester, and Blake Island. (Jordan and Starks, 1895; Starks, 1896; Evermann and Goldsborough, 1907; Kincaid, 1919; Powers, 1921; Hubbs and Schultz, 1934; Miller and Borton, 1980; Love et al., 2005; Love, 2011)

Liparis greeni Lobefin snailfish (Jordan and Starks, 1895)

The holotype of the lobefin snailfish was collected in Victoria Harbour by the president of the Victoria Natural History Society, Ashdown H. Green, for whom the species was named. Ranging from the Pribilof Islands in the southeastern Bering Sea and the Aleutians to the Commander Islands in the west, and to Washington State in the east, it is found in tidepools and the intertidal zone (where it is often associated with kelp) to a depth of 21 m. Relatively rare in the Salish Sea, it has been taken in the Strait of Juan de Fuca off Sooke, Esquimalt, Victoria, and Port Angeles; in Bellingham Bay; off San Juan Island; in Porlier Pass in the southern Strait of Georgia; and off Port Townsend in Puget Sound. This species was previously known as Polypera greeni. Liparis beringianus (Gilbert and Burke) of earlier published checklists is considered a junior synonym. (Gilbert and Burke, 1912; Kincaid, 1919; Burke, 1930; Schultz and DeLacy, 1936b; Wilimovsky, 1954; Clemens and Wilby, 1961; Miller and Borton, 1980; Chernova et al., 2004; Love et al., 2005; Lamb and Edgell, 2010)

Liparis mucosus Ayres, 1855a Slimy snailfish

The slimy snailfish ranges from southeastern Alaska at Samsing Cove to central Baja California at San Carlos Bay and is typically found in the intertidal zone at depths of 15 m or less. Although apparently common off the outer coast of Vancouver Island and Washington, where, among other places, it has been collected at Ucluelet and off Cape Johnson, respectively, it is extremely rare within the restricted waters of the Salish Sea. The only known localities are at Agate Beach, west of Sooke, in the Strait of Juan de Fuca, and at Friday Harbor in the San Juan Islands. (Burke, 1930; Hubbs and Schultz, 1934; Schultz and DeLacy, 1936b; Peden, 1966a; Love et al., 2005)

Liparis pulchellus Ayres, 1855a Showy snailfish

Extending from the southeastern Bering Sea through the Aleutian Islands to central California at Monterey Bay, the showy snailfish prefers soft bottoms in the intertidal zone to a depth of 183 m. In contrast to many of its close relatives, it is abundant throughout the Salish Sea, where it is well represented throughout the San Juan Archipelago (especially around Lopez Island and in East and West sounds off Orcas Island); and to the east in Bellingham Bay, off Anacortes, and Fidalgo Island in Burrows Bay. In the Strait of Juan de Fuca it has been collected off Hein Bank. It has been recorded as well throughout the Strait of Georgia as far north as Comox, and in Puget Sound from Penn Cove on Whidbey Island to Eld Inlet. In Hood Canal, it has been taken off Thorndyke Bay, Brinnon, and at the mouth of The Great Bend. (Whiteaves, 1887; Jordan and Starks, 1895; Starks, 1896, 1911; Burke, 1930; Shelford et al., 1935; Smith, 1936; Kendall, 1966; Miller and Borton, 1980; Love et al., 2005)

Liparis rutteri (Gilbert and Snyder, Ringtail snailfish in Jordan and Evermann, 1898a)

The ringtail snailfish, found primarily in the intertidal zone to a maximum depth of about 73 m, ranges from the Aleutians at Attu Island to the Salish Sea. Rarely encountered in the Salish Sea, it is only known from Tongue Point and Sooke in the Strait of Juan de Fuca, off Deadman Bay and South Beach on San Juan Island, the northwest end of Lummi Island, and Burrard Inlet and English Bay in the southern Strait of Georgia. Records of this species on the outer coast of Washington and farther south are misidentifications of the recently described and morphologically similar *Liparis adiastolus*, which ranges south to northern California. (Hubbs and Schultz, 1934; Schultz and DeLacy, 1936b; Wilimovsky, 1954; Stein et al., 2003; Love et al., 2005)

Lipariscus nanus Gilbert, 1915 Pygmy snailfish

A small pelagic species, found at depths of 58 to 910 m, the pygmy snailfish ranges from the Bering Sea and the Aleutians, to the Commander Islands and the southern Sea of Okhotsk, off Hokkaido, in the west, and to Monterey Bay, central California, in the east. Although recorded by Peden from deep water in the southern Strait of Georgia, it is unknown elsewhere in our waters; its small size, "allowing it to slip through coarse mesh nets," and deepwater habitat probably account for its rarity in collections. (Stein, 1978; Peden, 1981b; Love et al., 2005)

Nectoliparis pelagicus Tadpole snailfish Gilbert and Burke, 1912

Like the pygmy snailfish, the tadpole snailfish is a small pelagic species known from the Bering Sea and Aleutian Islands and extends to the Sea of Okhotsk in the west, and to Southern California at San Diego in the east. Uncommon in the Salish Sea, it has been recorded only from the southern Strait of Georgia, off Cowichan, Point Roberts, English Bay, Sechelt Inlet, and Pender Harbour, and in Puget Sound, from Saratoga Passage and Gedney Island to Golden Gardens and off West Point, with

isolated records near Port Orchard and in Carr Inlet. It has also been recorded from Dabob Bay in Hood Canal. (Burke, 1930; Wilimovsky, 1954; Grinols, 1965; Barraclough and Fulton²⁵; Miller and Borton, 1980; Peden, 1981b; Love et al., 2005)

PERCIFORMES

PERCHES

Moronidae

Temperate basses

Morone saxatilis (Walbaum, 1792)

Striped bass

Native to the western North Atlantic Ocean, where it ranges from the southern Gulf of St. Lawrence and St. Lawrence River to northern Florida at St. Johns River and the northern Gulf of Mexico from Florida to Louisiana, the striped bass was introduced from New Jersey to the northern part of San Francisco Bay in 1879. A second introduction in 1882 and several more in subsequent years led to a thriving fishery by 1889. It is now widely distributed in the eastern North Pacific, extending from Barkley Sound on the outer coast of Vancouver Island to northern Baja California. Relatively uncommon north of the Umpqua River near Coos Bay, Oregon, it has been taken in the Columbia River estuary, Grays Harbor, and the lower Willamette River near Portland. It is extremely rare in the Salish Sea, with only three verifiable records, one in the Strait of Juan de Fuca at Port San Juan and two in Puget Sound-in Holmes Harbor on Whidbey Island and in Colvos Passage between Vashon Island and the Kitsap Peninsula. A pelagic coastal species, usually found in shallow bays and estuaries and migrating into rivers in the spring to spawn in freshwater, it is seldom caught more than a few kilometers from shore. There is no evidence, however, that this species spawns in the Salish Sea. (Scofield, 1934; Roedel, 1953; DeLacy et al., 1972; Forrester et al., 1972; Moyle, 1976, 2002; Miller and Borton, 1980; Robins et al., 1986; Wydoski and Whitney, 2003)

Carangidae

Jacks

Trachurus symmetricus (Ayres, 1855b)

Jack mackerel

The jack mackerel ranges from the Gulf of Alaska and open ocean south of the Aleutian Islands to southern Baja California at Magdalena Bay and across the eastern tropical Pacific. An epipelagic schooling species, it can be found anywhere between the surface and 183 m and, rarely, down to at least 400 m. The young frequently

school near kelp and under piers. There are numerous records off British Columbia, especially off the west coast of Vancouver Island, but it is extremely rare within the restricted waters of the Salish Sea. There are only two known occurrences: a specimen taken on 28 January 1965 at Finlayson Arm, Saanich Inlet, and another collected on 23 October 1975, with hook and line off Lyle Point, Anderson Island, in southern Puget Sound. (Roedel, 1953; Wilimovsky, 1954; Ahlstrom and Ball, 1957; Neave and Hanavan, 1960; Clemens and Wilby, 1961; Grinols, 1965; Miller and Borton, 1980)

Bramidae Pomfrets

Brama japonica Hilgendorf, 1878 Pacific pomfret

Ranging from the southern Bering Sea and open ocean south of the Aleutians to the Commander Islands and Japan in the west, and to the Gulf of Alaska and as far south as Peru in the east, the Pacific pomfret is an epiand mesopelagic schooling species found on the surface down to at least 620 m. It is only rarely taken in nearshore waters. The earliest record in the Salish Sea is based on material collected off Port Townsend in 1882 by James G. Swan who described it as "not uncommon off Vancouver Island, and esteemed for its edible qualities" (as quoted by Tarleton Bean). Since then, the only additional indication of its presence in our waters is a record from off Mukilteo in central Puget Sound. All known records labeled "Strait of Juan de Fuca" or "Cape Flattery" are based on specimens collected far out to sea, well outside of the Salish Sea. (Bean, 1884b; Jordan and Starks, 1895; Kincaid, 1919; Crawford, 1927b; Mead and Haedrich, 1965; Mead, 1972; Miller and Borton, 1980)

Sciaenidae Drums and croakers

Atractoscion nobilis (Ayres, 1860b) White seabass

Ranging from southeastern Alaska at Juneau to southern Baja California at Magdalena Bay and the Gulf of California, the white seabass is a schooling species found over rocky bottoms and in kelp beds, and occasionally in surf zones, anywhere between the surface and a depth of 122 m. Rare off the coasts of British Columbia, Washington, and Oregon-and only taken during El Niño events, when warm waters bring populations north-it was first recorded in the Salish Sea by David Starr Jordan in 1893, on the basis of a specimen from Sooke Harbour in the Strait of Juan de Fuca "found on top of the water in distress, its pectoral and caudal fins having been bitten by the dog-fish sharks." Since then, very few additional occurrences in the Salish Sea have been reported: a specimen collected from off Sherringham Point in the Strait of Juan de Fuca, another in Toba Inlet at the extreme northern end of the Strait of Georgia, and a third

²⁵Barraclough, W. E., and J. D. Fulton. 1968. Data record: food of larval and juvenile fish caught with a surface trawl in Saanich Inlet during June and July 1966. Fish. Res. Board Can. Manuscr. Rep. Ser. 1003, 82 p. [Available at http://www.dfo-mpo.gc.ca/Library/32842.pdf.]

in Puget Sound taken off the mouth of the Stillaguamish River in Port Susan, between Camano Island and the mainland. (Jordan, 1893; Kincaid, 1919; Fowler, 1923; Jordan et al., 1930; Wilimovsky, 1954; Bonham and Olson, 1956; Radovich, 1961; Miller and Borton, 1980; Eschmeyer and Herald, 1983; Love, 2011)

Genyonemus lineatus (Ayres, 1855a) White croaker

Ranging from Barkley Sound on the outer coast of Vancouver Island to southern Baja California at Magdalena Bay, the white croaker is a schooling species generally found inshore in relatively shallow water, usually at depths less than 30 m, but it has been recorded at a depth of 238 m. It is extremely rare in the Pacific Northwest—the Barkley Sound record, based on a single specimen collected on 8 September 1945, is the earliest evidence of its presence in Canadian waters. Since that time, three collections have been made at widely separated localities in the Salish Sea: one in Swanson Channel, west of Pender Island, in the southern Strait of Georgia, and two in Puget Sound, in Elliot Bay near Seattle and in Case Inlet near Shelton. (Clemens and Wilby, 1946; Roedel, 1948, 1953; Hart, 1973; Miller and Borton, 1980; Schlotterbeck and Connally, 1982; Peden and Hughes, 1986; Love, 2011)

Seriphus politus Ayres, 1860b Queenfish

Another rare croaker in the Pacific Northwest, the queenfish extends from Burrard Inlet in the southern Strait of Georgia to southern Baja California at Tortugas Bay and the southern Gulf of California. An inshore schooling species, it is generally found over sandy bottoms, in bays and tidal sloughs, and around pilings to a depth of about 20 m. The Burrard Inlet record, reported in 1986 by Peden and Hughes, appears to be the earliest and only known Canadian occurrence. Since that time, two additional specimens from the Salish Sea have been collected—in the Strait of Juan de Fuca, between the East and West Twin Rivers, in Clallam County, and in Puget Sound off Port Orchard. (Miller and Lea, 1972; Eschmeyer and Herald, 1983; Schlotterbeck and Connally, 1982; Peden and Hughes, 1986; DeMartini, 1991; Love, 2011)

Embiotocidae Surfperches Brachyistius frenatus Gill, 1862b Kelp perch

The kelp perch extends from southeastern Alaska near Sitka at Sandy Cove to central Baja California at Turtle Bay, including Guadalupe Island. It is most often found in kelp forests, usually in the upper canopy, to a depth of about 76 m. This species is relatively uncommon in the Salish Sea but recorded from off Sooke and Esquimalt in

the Strait of Juan de Fuca; San Juan and Satellite islands in the San Juan Archipelago; Departure Bay, Newcastle Island, Burrard Inlet, and English Bay in the southern Strait of Georgia; and scattered localities in Puget Sound, including off Port Townsend, Langley in Saratoga Passage, the Wyckoff-Eagle Harbor Superfund site on the east side of Bainbridge Island, Shilshole, Elliott Bay near the ferry terminal in downtown Seattle, the Tacoma Narrows, off Point Defiance, and in Hood Canal. (Jordan and Gilbert, 1881c, 1881d; Eigenmann and Ulrey, 1894; Kincaid, 1919; Schultz and DeLacy, 1936b; Clemens and Wilby, 1946; Hubbs and Hubbs, 1954; Miller and Borton, 1980; Csepp and Wing, 2000)

Cymatogaster aggregata Gibbons, 1854a

Shiner perch

The shiner perch is distributed from southeastern Alaska at Sitka to northern Baja California at Punta Bay. It tolerates a wide range of habitats but is most often found in quiet bays along protected coasts, in shallow eelgrass beds (where it is easily seined), among pilings and along rocky reefs, in tidepools, and in inter- and subtidal zones to a depth of 146 m, and has been reported to a depth of 303 m. One of the most common inshore species throughout its geographic range, it is exceedingly abundant nearly everywhere in appropriate habitat along the outer coasts of Vancouver Island, Washington, and Oregon and throughout the Salish Sea. (Girard, 1855b, 1858b; Günther, 1862; Lord, 1866; Jordan and Gilbert, 1881c, 1881d; Eigenmann and Ulrey, 1894; Gilbert, 1896c; Hubbs, 1918; Schultz and DeLacy, 1936b; Clemens and Wilby, 1946; Miller and Borton, 1980; Monaco et al., 1992)

Damalichthys vacca Girard, 1855b Pile perch

There is an unconfirmed record of the pile perch from southeastern Alaska near Wrangell, but it is well documented from southern British Columbia, at least as far north as Barkley Sound on the outer coast of Vancouver Island, to central Baja California at San Carlos Bay and Guadalupe Island. It is usually found along rocky and sandy shores, often around pilings and in kelp beds, from the intertidal zone to a depth of 90 m, but it has been reported to 210 m. It is extremely abundant in appropriate habitat almost everywhere in the Strait of Juan de Fuca, in the San Juan Archipelago, in and around Bellingham Bay, and in Puget Sound (including Hood Canal), but in the Strait of Georgia it is apparently restricted to the southern part, south of Jervis Inlet. (Günther, 1862; Eigenmann and Ulrey, 1894; Gilbert, 1896c; Starks, 1911; Hubbs, 1918; Schultz and DeLacy, 1936b; Smith 1936, 1937; Haw and Buckley; 1971; Miller and Borton, 1980; Love, 2011)

Embiotoca lateralis Agassiz, 1854 (Fig. 8B)

Striped seaperch

Ranging from southeastern Alaska at Klakas Inlet to northern Baja California at Punta Cabras, the striped seaperch inhabits rocky areas and kelp beds, and is often found around piers and beneath docks, in shallow water to a depth of 50 m and perhaps to 96 m. Almost as common in the Pacific Northwest as its close relative, the shiner perch, this species is abundant everywhere in appropriate habitat along the outer coasts of Vancouver Island, Washington, and Oregon and throughout the Salish Sea. (Girard, 1855b, 1858b; Jordan and Gilbert, 1881c, 1881d; Eigenmann and Ulrey, 1894; Starks, 1911; Hubbs, 1918; Schultz and DeLacy, 1936b; Clemens and Wilby, 1946; Miller and Borton, 1980; Hueckel and Stayton, 1982; Schmitt and Coyer, 1982; Love 2011)

Hyperprosopon ellipticum (Gibbons, 1854b)

Silver surfperch

The silver surfperch ranges from southern British Columbia at Brooks Peninsula to northern Baja California at Rio San Vicente. It is found in the intertidal zone down to a depth of at least 110 m, but is more often found in shallow water in depths of less than 4 m. It is uncommon in the northern part of its range, and records inside the restricted waters of the Salish Sea are extremely rare. There are only three verifiable localities: two in the Strait of Juan de Fuca near Port Renfrew and off Port Angeles, and one in Puget Sound off West Point near Seattle. The closely related walleye surfperch, Hyperprosopon argenteum Gibbons, 1854a, has been removed from the Salish Sea ichthyofauna (see "Comments," p. 72). (Eigenmann and Ulrey, 1894; Gilbert, 1896c; Kincaid, 1919; Schultz and DeLacy, 1936b; Clemens and Wilby, 1946, 1961; Peden, 1966b; Miller and Lea, 1972; Eschmeyer and Herald, 1983; Peden and Hughes, 1986; Love, 2011)

Phanerodon furcatus Girard, 1854c

White seaperch

The white seaperch ranges from British Columbia at Goose Island to central Baja California at San Carlos Bay. It prefers quiet offshore waters in bays and sandy areas, or near rocks, piers, and docks, in depths from 1 to 43 m. It is abundant off the California coast, but rare in the northern part of its range. There are a few records from off Oregon (e.g., Coos and Yaquina bays) and Washington (Willapa Bay) but fewer still inside the restricted waters of the Salish Sea, where it has only been recorded in the Strait of Juan de Fuca in Dungeness Bay, off San Juan Island and in East Sound off Orcas Island, in Bellingham Bay, off Nanaimo, and several localities in Puget Sound including Golden Gardens, Fletcher Bay,

and upper Dabob Bay and off Hood Head in Hood Canal. (Eigenmann and Ulrey, 1894; Jordan and Evermann, 1898a; Starks, 1911; Kincaid, 1919; Schultz and DeLacy, 1936b; Clemens and Wilby, 1946; Roedel, 1953; Turner et al., 1969; Love, 2011)

Bathymasteridae

Ronquils

Ronquilus jordani (Gilbert, 1889) (Fig. 8C)

Northern ronquil

The northern ronquil ranges from the Bering Sea north to Pribilof Canyon, west along the Aleutians to Amchitka Island, and south to Southern California at La Jolla. It generally inhabits rocky bottoms at depths of 3-275 m, but it is more commonly found at depths less than 150 m. Abundant off the coasts of Vancouver Island, Washington, and Oregon, it is common in the Salish Sea as well. First recorded in 1883 by Jordan and Gilbert (as Bathymaster signatus) from Puget Sound, it is now represented by numerous records from throughout the San Juan Islands and the full length of Puget Sound, including Hood Canal. There are additional records from Neah Bay, off Port Angeles, and near Victoria in the Strait of Juan de Fuca, and from Cowichan, English Bay, Burrard Inlet, and Bowen Island in the southern Strait of Georgia. (Jordan and Gilbert, 1883b; Jordan and Starks, 1895; Gilbert, 1896c; Evermann and Goldborough, 1907; Starks, 1911; Shelford et al., 1935; Schultz and DeLacy, 1936b; Smith, 1937; Miller and Borton, 1980; Stevenson and Matarese, 2005)

Zoarcidae

Eelpouts

Lycodapus mandibularis Gilbert, 1915

Pallid eelpout

Extending from the Gulf of Alaska at Prince William Sound to Southern California at La Jolla Canyon, the pallid eelpout is a mesopelagic, mid-water species typically found at depths of 100-800 m, but it has been recorded to a depth of 1237 m. At least some adults appear to migrate vertically into shallower waters at night. It is surprisingly common in open water between Camano Island and the mainland and in mid-channel in the central Sound, extending from Richmond Beach to Blakely Rocks, but it is represented at only a few scattered localities elsewhere in the Salish Sea, including Possession Sound, off Everett, and off the Kitsap Peninsula, as well as Dabob Bay and Chinom Point in Hood Canal. There are a few localities from the southern Strait of Georgia, including Burrard Inlet and Howe Sound, but no known records from the San Juan Archipelago and Strait of Juan de Fuca. (Chapman, 1940; Hubbs and Schultz, 1941; Bayliff, 1959; Grinols, 1965; Peden and Anderson, 1978, 1981; Peden, 1979, 1981b; Anderson, 1980; Love et al., 2005; Love, 2011)

Lycodapus parviceps Gilbert, 1896a

Smallhead eelpout

The smallhead eelpout ranges from the eastern Bering Sea off Unalaska Island to southern Oregon off Coos Bay. It is usually captured by bottom trawls, or non-closing mid-water trawls fishing on or near the bottom, at depths of 80–470 m. Relatively rare throughout its range, it is represented in the Salish Sea by specimens collected off Sheringham Light and Owen and Sombrio points in the Strait of Juan de Fuca and in Howe Sound in the southern Strait of Georgia. There are apparently no records of this species in the San Juan Archipelago and Puget Sound. (Jordan and Evermann, 1896, 1898b; Evermann and Goldsborough, 1907; Gilbert, 1915; Wilimovsky, 1954; Quast and Hall, 1972; Anderson, 1977; Peden and Anderson, 1978, 1981; Love et al., 2005; Maslenikov et al., 2013)

Lycodes beringi Andriashev, 1935 Bering eelpout

Although the western limit of the Bering eelpout is unclear, it appears to range from the Bering Sea and Aleutian Islands to at least the Kamchatka Peninsula at Kronotskiy Bay and perhaps farther south to the Sea of Okhotsk and Kuril Islands. In the east, its southern limit is the Salish Sea. It is most often trawled off muddy bottoms in relatively deep water, at depths ranging from 76 to 760 m, with the vast majority of collections made at depths of 200 m or more. Relatively rare in the Salish Sea, it has been reported from Burrard Inlet, Howe Sound, and Bute Inlet in the Strait of Georgia and from Bellingham Bay. In Puget Sound, localities include off Port Madison, Meadow Point, northwest of Carkeek Park, Golden Gardens, Richmond Beach, and Quilcene Bay in Hood Canal. There is a single known record from off Smith Island in the eastern Strait of Juan de Fuca, but there are no known occurrences in the San Juan Islands. In the past, this species has been confused with Lycodes diapterus Gilbert, 1892 (see "Comments," p. 72). (Chapman and DeLacy, 1933; Bayliff, 1959; Peden and Wilson, 1976; Allen and Smith, 1988; Anderson, 1994; Stevenson and Sheiko, 2009)

Lycodes brevipes Bean, 1890b Shortfin eelpout

The shortfin eelpout extends from the Bering Sea and the Aleutian Islands east of Unalaska to the Sea of Okhotsk in the west, and to Southern California off Lompoc in the east. A benthic species, it is found on sandy or muddy bottoms at depths of 2 m or less to a known maximum of 973 m. In the Salish Sea, it is most abundant in East and West sounds off Orcas Island, and to the east in Bellingham Bay. It has also been taken at widely scattered localities throughout Puget Sound from Skagit Bay and Admiralty Inlet to Elliot Bay, with a number

of collections made between Whiteman Cove and Taylor Bay in Case Inlet, and at other nearby localities in the southern Sound. It is apparently common as well in the southern Strait of Georgia, with localities extending from south of Cherry Point to Burrard Inlet and English Bay. Clemens and Wilby reported a specimen from the stomach of a lingcod caught near Victoria, but no other collections of this species from the Strait of Juan de Fuca have been reported. (Gilbert and Thompson, 1905; Evermann and Goldsborough, 1907; Starks, 1911; Schultz and DeLacy, 1936b; Clemens and Wilby, 1946; Miller and Borton, 1980; Lamb and Edgell, 1986, 2010; Allen and Smith, 1988)

Lycodes cortezianus (Gilbert, 1890) Bigfin eelpout

Extending from southeastern Alaska to Queen Charlotte Sound and Southern California off San Diego, the bigfin eelpout is another deep-dwelling eelpout that prefers muddy, sandy, and gravelly bottoms at depths of 60-1190 m, but it is most often taken at depths between 70 and 400 m. Although common off Oregon and California, it is extremely rare in the Salish Sea, where its presence is indicated by only seven records: single specimens collected near Victoria, in Bellingham Bay, off Orcas Island, and at an unspecified locality in Puget Sound, plus three specimens taken by trawl off Port Madison in 2004. This species was previously known as Aprodon cortezianus. (Brock, 1943; Carl and Wilby, 1945; Clemens and Wilby, 1946; Palmen, 1954; Bali and Bond, 1959; Grinols, 1965; Allen and Smith, 1988; Love, 2011; Essington et al., 2013; Maslenikov et al., 2013)

Lycodes pacificus Collett, 1879 Blackbelly eelpout

The blackbelly eelpout species ranges from the Aleutian Islands and Gulf of Alaska to Baja California. It is usually found on muddy bottoms at depths of 9-400 m. In stark contrast to most other Pacific Northwest eelpouts, it is extremely abundant in the Salish Sea, with numerous records from the San Juan Archipelago, Bellingham Bay, and throughout the full length of Puget Sound, including Hood Canal. It is common as well in the Strait of Georgia, especially in and around Burrard Inlet and English Bay, as far north as Comox. Records in the Strait of Juan de Fuca, however, are very few and restricted to the eastern end, in Discovery Bay and west of McArthur Bank. This species was previously known as Lycodopsis pacificus. (Bayliff, 1959; Grinols, 1965; Levings, 1969; Miller and Borton, 1980; Lamb and Edgell, 1986, 2010; Stein et al., 1992; Love, 2011)

Lycodes palearis Gilbert, 1896a Wattled eelpout

The wattled eelpout extends from the Chukchi and Bering seas and off the Aleutians to the Sea of Okhotsk in

the west, and to Oregon in the east. It prefers muddy or sandy bottoms at depths of 2-925 m, but it is nearly always captured at depths less than 200 m. The earliest record in the Salish Sea was reported in 1911 by Starks from Friday Harbor on San Juan Island. Since then it has been collected at numerous but widely scattered localities throughout the San Juan Archipelago and in Bellingham Bay; from Satellite Channel, Cowichan, Active Pass, Boundary Bay, and Burrard Inlet in the southern Strait of Georgia; and from Point Jefferson to mid-channel between West and Skiff points in central Puget Sound, with two known captures in Hood Canal, off Bangor and Thorndike Bay. There are also a few known reports of this species taken at both ends of the Strait of Juan de Fuca. (Starks, 1911; Kincaid, 1919; Halstead, 1950; Slipp and DeLacy, 1952; Bayliff, 1959; Allen and Smith, 1988; Love et al., 2005; Love 2011)

Stichaeidae Pricklebacks

Anoplarchus insignis Slender cockscomb Gilbert and Burke, 1912 (Fig. 9A)

From the southeastern Bering Sea and Aleutians at Attu Island to northern California at Arena Cove, the slender cockscomb is found among rocks and algae from the inter- and subtidal zones to a depth of about 30 m. Relatively rare throughout its range, there are only a few records from the Salish Sea—from off Sooke in the Strait of Juan de Fuca; in Harris Strait off Mandarte Island; off San Juan Island; and off Cowichan, in Pender Harbour, off New Westminster, in Burrard Inlet, Howe Sound, and Malaspina Strait off the south side of Pearson Island in the southern Strait of Georgia. This species is scarce as well in Puget Sound, where there are less than a half-dozen known individuals, collected in Deception Pass, off Point Defiance, and off Point Fosdick and Dougall Point in the South Sound (as well as an underwater photograph taken at Lagoon Point on Whidbey Island). (Hubbs, 1927; Peppar, 1965; Peden, 1966c; Peden and Wilson, 1976; Horn and Allen, 1978; Miller and Borton, 1980; Lamb and Edgell, 1986, 2010)

Anoplarchus purpurescens High cockscomb Gill, 1861c

Ranging from the Pribilof Islands and the Aleutians at Attu, to Southern California at Santa Rosa Island, the high cockscomb is a stichaeid found among rocks and algae in tidepools, but more often collected in the intertidal zone to a depth of 30 m. It is represented by widely scattered records throughout the Salish Sea, from Neah and Clallam bays to Tongue Point and off the Jordan River, Sooke, and Esquimalt in the Strait of Juan de Fuca; off all the major islands of the San Juan Archipelago; and along the full length of the Strait of Georgia

from Saanich to Bute Inlet. In Puget Sound, it extends from Deception Pass and Admiralty Inlet to Alki, Point Defiance, and Carr Inlet, with several localities at both ends of Hood Canal. (Jordan and Gilbert, 1881c, 1881d; Hubbs, 1927; Schultz and DeLacy, 1936b; Wilimovsky, 1964; Peppar, 1965; Peden, 1966c; Quast and Hall, 1972; Love, 2011)

Chirolophis decoratus Decorated warbonnet (Jordan and Snyder, 1902) (Fig. 9B)

The fantastic decorated warbonnet extends from the eastern Bering Sea and Aleutian Islands to northern California at Humboldt Bay. It is usually found associated with seaweed and sponges on rocky bottoms, often with its head projecting from holes, at subtidal depths to 232 m. Relatively uncommon throughout its range, records in the Salish Sea are few and far between; it has been collected off Admiralty Head in the eastern Strait of Juan de Fuca; off San Juan Island, in East Sound off Orcas, and north of Skipjack Island; and in Bellingham Bay. Puget Sound localities include Saratoga Passage and Port Susan, off Gedney Island in Possession Sound, and off Meadow Point, Carkeek Park, Orchard Point, and Fox Island (as well as underwater photographs taken off Tacoma). Clemens and Wilby cite captures in English Bay, in Burrard Inlet, and off Stuart Island in the Strait of Georgia. This species was previously known as Chirolophis polyactocephalus (Pallas, 1814). (Jordan and Starks, 1895; Evermann and Goldsborough, 1907; Shelford et al., 1935; Clemens and Wilby, 1946, 1961; Quast and Hall, 1972; Schultz and DeLacy, 1936b; Miller and Borton, 1980; Love, 2011)

Chirolophis nugator Mosshead warbonnet (Jordan and Williams, in Jordan and Starks, 1895)

The mosshead warbonnet ranges from the western Aleutians at Agattu Island to Southern California at San Miguel Island. It is found primarily in rocky inter- and subtidal zones, often seeking protection in holes or empty shells, to a depth of 80 m. Like its close relative, the decorated warbonnet, this species is rarely encountered throughout its range. Localities in the Salish Sea include off Waadah Island, Tongue Point, and Sooke in the Strait of Juan de Fuca; off San Juan, Lopez, Bell, and Blakely islands in the San Juan Archipelago; off Cowichan, in False Bay south of Nanaimo, in Departure Bay, in Howe Sound, and off Texada and Pearson islands in the Strait of Georgia; and off Port Ludlow, Carkeek Park, West Point, Orchard Point, Point Defiance, and Colvos Passage in Puget Sound. (Jordan and Starks, 1895; Starks, 1911; Clemens and Wilby, 1946; Hubbard and Reeder, 1965; Quast, 1968; Peden and Wilson, 1976; Miller and Borton, 1980; Love, 2011)




Figure 9

Fishes of the Salish Sea: (A) slender cockscomb (Anoplarchus insignis), (B) decorated warbonnet (Chirolophis decoratus), (C) bluebarred prickleback (Plectobranchus evides), and (D) blackeye goby (Rhinogobiops nicholsii). © Joseph R. Tomelleri.

Leptoclinus maculatus (Fries, 1838)

Daubed shanny

The daubed shanny is widespread in Arctic waters, ranging widely across the North Atlantic and Beaufort and Bering seas, into the Aleutians as far west as Unalaska Island, to the Sea of Okhotsk and Japan in the west, and to the Salish Sea in the east. It prefers soft, low-relief bottoms at depths ranging from 2 to 491 m, but it is found most often at depths less than 170 m. This species is only rarely encountered in the Salish Sea, where collections have been made near Port Renfrew, Sheringham Point, Port Angeles, Sequim, and West Point in the Strait of Juan de Fuca; off San Juan, Lopez, Orcas, Stuart, and Vendovi islands in the San Juan Archipelago; in Bellingham Bay; and off Port Madison, Carkeek Park, and Golden Gardens in Puget Sound. There are no known records in the Strait of Georgia, except for a single specimen trawled in open water about halfway between Sucia Island and Cherry Point, Washington. This species was previously known as Lumpenus maculatus. (Chapman and DeLacy, 1933; Schultz and DeLacy, 1936b; Smith, 1936; Wilimovsky, 1964; Peden, 1966b; Quast and Hall, 1972; Miller and Borton, 1980; Allen and Smith, 1988; McAllister, 1990)

Lumpenella longirostris Longsnout prickleback (Evermann and Goldsborough, 1907)

The longsnout prickleback is widespread, present in the North Atlantic, from the coastal waters of Cape Cod and Greenland to Norway and Sweden, and in the Bering Sea and Aleutian Islands to the Sea of Okhotsk and northern Japan in the west, and to southern British Columbia at Burrard Inlet in the east. It is usually found on soft bottoms at depths of 25–1195 m, but it is more commonly taken at depths between 100 and 200 m. Well represented at Burrard Inlet, Howe Sound, and off New Westminster in the southern Strait of Georgia, it is unknown everywhere else in the Salish Sea. (Clemens and Wilby, 1946; Wilimovsky, 1954; Lamb and Edgell, 1986, 2010; Allen and Smith, 1988; Love et al., 2005; Love, 2011)

Lumpenopsis hypochroma Y-prickleback (Hubbs and Schultz, 1932)

The Y-prickleback is an extremely rare species, known with certainty only from southern British Columbia. It was originally described from a single specimen collected in 1927 off Newcastle Island, in Departure Bay just north of Nanaimo, at a depth of 37 m. Only a few specimens have been discovered since—two from outside the Salish Sea, from Fairfax Inlet in the Queen Charlotte Islands and off Malcolm Island at the mouth of Johnstone Strait, a third from Baker Passage at the extreme northern end

of the Strait of Georgia, and a fourth, perhaps misidentified, larval or juvenile specimen from Saanich Inlet off the southeast end of Vancouver Island. References to its occurrence off Southern California are apparently based on *Lumpenopsis clitella*. The Y-prickleback was previously known as *Allolumpenus hypochromus*. (Schultz and DeLacy, 1936c; Clemens and Wilby, 1946; Barraclough et al.²⁶; McAllister et al., 1985; McAllister, 1990; Hastings and Walker, 2003; Love et al., 2005)

Lumpenus sagitta Wilimovsky, 1956

Snake prickleback

The snake prickleback ranges from the Bering Sea and Aleutian Islands to northern California at Humboldt Bay and to the seas of Okhotsk and Japan. It prefers muddy, sandy, and pebbly bottoms from shore to a depth of 425 m. The species is common off the coasts of Vancouver Island, Washington, and Oregon, and is abundant throughout the Salish Sea, especially in and around the islands of the San Juan Archipelago, Bellingham Bay, the Strait of Georgia as far north as Comox, and the full length and breadth of Puget Sound, including Hood Canal. (Jordan and Gilbert, 1881c, 1881d; Gilbert, 1896c; Schultz and DeLacy, 1936b; Smith, 1936; Clemens and Wilby, 1961; Wilimovsky, 1964; Miller and Borton, 1980; Allen and Smith, 1988; Love, 2011)

Phytichthys chirus Ribbon prickleback (Jordan and Gilbert, 1880d)

The ribbon prickleback ranges from the Aleutian Islands and Gulf of Alaska to Southern California, and is usually found beneath rocks (often associated with algae) in the intertidal zone to a depth of about 12 m. First recorded in the Salish Sea in 1881 by Jordan and Gilbert, it is now well represented by collections made off San Juan Island, with additional scattered localities off nearby Lopez and Orcas islands, but it is much less common elsewhere in our region. Captures have been made off Waadah Island, Port Renfrew, Sooke, Bentinck Island, Victoria, and Smith Island in the Strait of Juan de Fuca; off Cowichan, Departure Bay, Nanaimo, and Texada Island in the Strait of Georgia; and off Port Ludlow, Orchard Point, and Elliot Bay near Seattle in Puget Sound. (Jordan and Gilbert, 1881c, 1881d; Jordan and Starks, 1895; Starks, 1896, 1911; Miles, 1918; Kincaid, 1919; Bean and Weed, 1920; Hubbs, 1927; Schultz and DeLacy, 1936b; Miller and Borton, 1980; Love, 2011)

²⁶Barraclough, W. E., D. G. Robinson, and J. D. Fulton. 1968. Data record: number, size composition, weight, and food of larval and juvenile fish caught with a two-boat surface trawl in Saanich Inlet, April 23–July 21, 1968. Fish. Res. Board Can. Manuscr. Rep. Ser. 1004, 305 p. [Available at http://www.dfo-po.gc.ca/Library/32843.pdf.]

Plectobranchus evides Gilbert, 1890 (Fig. 9C)

Bluebarred prickleback

Ranging from central British Columbia to San Diego, California, the bluebarred prickleback is found on muddy and sandy bottoms at depths of 57-368 m. It was first reported in the Salish Sea by Gilbert and Thompson in 1905, on the basis of a specimen collected in Hood Canal, and later described by Kincaid in 1919 from unspecified localities in Puget Sound as "one of our rare and beautiful fish forms." Since then it has been collected occasionally in the northeastern part of Puget Sound especially in Saratoga Passage, Port Susan, and Possession Sound and off Port Madison and Meadow Point to Duwamish Head and Alki Point-but unreported almost everywhere else in the Salish Sea. In the remaining parts of Puget Sound, there are single records in Carr Inlet and the entrance to Eld Inlet, as well as off Holly in Hood Canal, and a cluster of captures at the mouth of The Great Bend. But there are no known occurrences in the Strait of Juan de Fuca or in the San Juan Archipelago, and there is only a single collection in the Strait of Georgia, where three specimens were taken in November 1951 from Ladysmith Harbour south of Nanaimo. (Gilbert and Thompson, 1905; Gilbert, 1915; Kincaid, 1919; Schultz and DeLacy, 1936b; Smith, 1937; Barraclough, 1959; Clemens and Wilby, 1961; Miller and Borton, 1980; Love at al., 2005)

Poroclinus rothrocki Bean, 1890b

Whitebarred prickleback

The whitebarred prickleback ranges from the southeastern Bering Sea and Aleutian Islands to Southern California at San Diego. It is found on rocky bottoms at depths of 35-160 m. In the Salish Sea it is most common in the northeastern part of Puget Sound, where numerous collections have been made in Saratoga Passage, Port Susan, and Possession Sound; from Port Madison and Port Orchard bays to Meadow Point, Golden Gardens, and Elliot Bay; and from Duwamish Head to Alki Point. Significant collections have been made as well in the southern Strait of Georgia, from off Cowichan and in Satellite Channel, Porlier Pass, and Departure Bay; and from Point Whitehorn to the mouth of the Fraser River, Burrard Inlet, and off Indian Arm. However, it is rare in other parts of the Salish Sea-in the San Juan Islands, there is a single known capture, in East Sound, off Orcas Island; single records in Bellingham Bay, and in Carr Inlet in southern Puget Sound; and three occurrences off Union and the mouth of the Skokomish River Delta in Hood Canal. There are no known collections from the Strait of Juan de Fuca. (Starks and Morris, 1907; Smith, 1936; Clemens and Wilby, 1961; Quast and Hall, 1972; Miller and Borton, 1980; Love at al., 2005)

Xiphister atropurpureus (Kittlitz, 1858)

Black prickleback

Extending from the western Gulf of Alaska at Kodiak Island to northern Baja California at Rio SantoTomas, the black prickleback prefers exposed rocky shorelines where it is usually found beneath rocks and often associated with algae in tidepools and the intertidal zone to a depth of 12 m. It is extremely abundant around the full periphery of San Juan Island and off the southern end of Lopez Island (with a few captures in East Sound off Orcas and one specimen collected to the east off Fidalgo Island), with numerous records as well along the Strait of Juan de Fuca, from Cape Flattery and Neah and Clallam bays to Victoria and Sequim Bay, but rare everywhere else in the Salish Sea. In the southern Strait of Georgia, it has been collected off Saturna Island, in and around Departure Bay, in Burrard Inlet, and Howe Sound. Surprisingly scarce in Puget Sound, it has been recorded only at Port Ludlow by Starks and in the "vicinity of Seattle" by Jordan and Starks. (Jordan and Gilbert, 1881c, 1881d; Bean, 1882a, 1882b; Jordan and Starks, 1895; Starks, 1896; Bean and Weed, 1920; Hubbs, 1927; Batts, 1961; Miller and Borton, 1980; Love at al., 2005)

Xiphister mucosus (Girard, 1858b)

Rock prickleback

Extending from the western Gulf of Alaska at Kodiak Island to Southern California at Santa Cruz Island, the rock prickleback is usually found along open coastlines and under rocks and is often associated with algae from the intertidal zone to a depth of 18 m. Like many of its close relatives, it is especially common in the San Juan Archipelago, around the periphery of San Juan Island and at the southern end of Lopez, with single occurrences off Shaw, Bare, and Sucia islands, and off the northern shore of Orcas Island. It is also well represented along the length of the Strait of Juan de Fuca from Cape Flattery and Neah Bay to Esquimalt and Smith Island. Rare elsewhere in the Salish Sea, it has been documented off Gabriola Island and New Westminster in the southern Strait of Georgia and off Port Townsend, Port Ludlow, Mukilteo, and Manchester Rocks in Puget Sound. (Bean, 1882b, 1884a; Starks, 1896, 1911; Miles, 1918; Hubbs, 1927; Clemens and Wilby, 1946; Miller and Borton, 1980; Cross, 1981; Lamb and Edgell, 1986, 2010; Love et al., 2005; Love, 2011)

Cryptacanthodidae

Wrymouths

Cryptacanthodes aleutensis (Gilbert, 1896a)

Dwarf wrymouth

The dwarf wrymouth ranges from the southeastern Bering Sea and Aleutian Islands as far west as Unalaska to

Eureka, California. It prefers soft muddy bottoms at depths ranging from 21 to 750 m, often observed partially buried. Common throughout the San Juan Archipelago, it is rare elsewhere in the Salish Sea—known localities include off Port Renfrew and near Victoria in the Strait of Juan de Fuca; off Cowichan, Pender Island, New Westminster, and English Bay in the southern Strait of Georgia; off Port Townsend, Port Madison, and the entrance to Eld Inlet near Olympia; and in Dabob Bay, Hood Canal. This species was previously called *Lyconectes aleutensis*. (Gilbert and Thompson, 1905; Starks, 1911; Hubbs, 1928; Schultz, 1930; Clemens and Wilby, 1946; Walker, 1953; Wilimovsky, 1964; Grinols, 1965; Quast and Hall, 1972; Miller and Borton, 1980; Love et al., 2005)

Cryptacanthodes giganteus Giant wrymouth (Kittlitz, 1858)

The giant wrymouth ranges from the southeastern Bering Sea and Aleutian Islands from Unalaska to northern California at Humboldt Bay. It occupies flat or gently sloping muddy bottoms at depths of 6-331 m, but is usually encountered in depths less than 20 m. The species is rare throughout its range, represented in the Salish Sea by fewer than two dozen collections made off Victoria, Port Angeles, and Discovery Bay in the Strait of Juan de Fuca; at San Juan and Orcas islands in the San Juan Archipelago; in Bellingham Bay; off Nanaimo, in English and Semiahmoo bays, in Pender Harbour, and off Comox in the Strait of Georgia; and off Hoypus Point, Penn Cove, Holmes Harbor, North Beach, and Port Orchard in Puget Sound. This species was previously called Delolepis gigantea. (Bean, 1882b, 1884b; Eigenmann and Eigenmann, 1892; Jordan and Starks, 1895; Hubbs, 1928; Schultz and DeLacy, 1936b; Clemens and Wilby, 1946; Wilimovsky, 1954, 1964; Love et al., 2005)

Pholidae Gunnels

Apodichthys flavidus Girard, 1854c Penpoint gunnel

The penpoint gunnel extends from the western Gulf of Alaska and Kodiak Island to Southern California off Palos Verdes Peninsula. It is found in the intertidal zone but more often seen in tidepools, usually associated with eelgrass and algae. Especially abundant in and around the San Juan Islands, it is common as well throughout the Salish Sea, represented at numerous scattered localities in the Strait of Juan de Fuca, from Cape Flattery to Victoria, Port Angeles, and Dungeness and Discovery bays; the Strait of Georgia from off Saturna Island to Bute Inlet; and in Puget Sound from Deception Pass and Admiralty Inlet to Point Defiance and off Steilacoom. There are several records as well in Hood Canal, off Bangor and Big Beef Harbor. (Günther, 1861; Jordan

and Gilbert, 1881c, 1881d; Jordan and Starks, 1895; Evermann and Goldsborough, 1907; Bean and Weed, 1920; Schultz and DeLacy, 1936b; Clemens and Wilby, 1961; Kendall, 1966; Miller and Borton, 1980; Love et al., 2005)

Apodichthys fucorum Rockweed gunnel Jordan and Gilbert, 1880d

Ranging from British Columbia at Banks Island to central Baja California at Punta Escarpada, the rockweed gunnel is found in tidepools and the intertidal zone to a depth of 9 m, often associated with algae. Compared to its close relative, the penpoint gunnel, this species is rare in the northern part of its range and especially in the Salish Sea, where it is represented at only a few localities—off Tatoosh Island, Neah Bay, and Point Renfrew in the Strait of Juan de Fuca; at Deadman Cove on San Juan Island; off Comox in the Strait of Georgia; in Penn Cove on Whidbey Island and off Golden Gardens and Alki Point in Puget Sound. This species has previously been called Xererpes fucorum. (Jordan and Gilbert, 1881c, 1881d; Jordan and Starks, 1895; Kincaid, 1919; Bean and Weed, 1920; Schultz and DeLacy, 1936b; Clemens and Wilby, 1961; Miller and Borton, 1980; Love et al., 2005)

Pholis clemensi Rosenblatt, 1964 Longfin gunnel

Another rare gunnel in the Salish Sea, the longfin gunnel extends from the northern Gulf of Alaska as far west as Prince William Sound to Arena Cove, northern California, and is found on rocky bottoms at depths of 7-64 m. Throughout its range, it appears to be represented in collections by no more than a few dozen specimens, including only about a half-dozen localities in the Salish Sea, most all of which are in the Strait of Georgia—off Bowyer Island in Howe Sound, in Pender Harbour in Malaspina Strait, and at the northern end of Desolation Sound, in Doctor Bay, and in Walsh Cove on the east side of West Redondo Island. There are additional records in the Salish Sea from Protection Island at the mouth of Discovery Bay in the eastern Strait of Juan de Fuca, and off San Juan and Crane islands in the San Juan Archipelago. In Puget Sound it is apparently known only from underwater photographs taken off Port Townsend and in Hood Canal. (Peden and Wilson, 1976; Miller and Borton, 1980; Lamb and Edgell, 1986, 2010; Love et al., 2005; Love, 2011; Maslenikov et al., 2013)

Pholis laeta (Cope, 1873) Crescent gunnel

The crescent gunnel ranges from the Aleutians to the Commander Islands and southeastern Kamchatka in the west, and along the Alaska Peninsula and Gulf of Alaska to northern California at Abalone Beach in the east. It prefers intertidal and shallow subtidal areas, often as-

sociated with eelgrass, algae, and rocks, to a depth of about 75 m (but has been reported to 99 m). Rather common in appropriate habitat along the outer coasts of Vancouver Island, Washington, and Oregon, it is abundant as well in the Salish Sea, especially in and around the San Juan Islands and throughout Puget Sound (including Hood Canal), with fewer and widespread localities along the Strait of Juan de Fuca, from Waadah Island and Neah Bay to Victoria, Port Angeles, and Smith Island; Bellingham Bay; and throughout the southern Strait of Georgia from Saanich Inlet and Saturna Island to Discovery Bay, Howe Sound, and Jervis Inlet. (Jordan and Gilbert, 1881c; Schultz and DeLacy, 1936b; Wilimovsky, 1954, 1964; DeLacy et al., 1972; Miller and Borton, 1980; Peden and Hughes, 1984; Lamb and Edgell, 1986, 2010; Love et al., 2005; Love, 2011)

Pholis ornata (Girard, 1854c) Saddleback gunnel

The saddleback gunnel ranges from Vancouver Island to central California at Carmel Beach. A benthic species inhabiting bays, estuaries, and other quiet waters, it is found in tidepools and the intertidal zone, often associated with eelgrass and algae, to a depth of 37 m, but reported to 60 m. Its distribution and abundance within the Salish Sea is nearly identical to that of its close relative the crescent gunnel described previously: abundant in and around the San Juan Islands and throughout Puget Sound, with fewer and more scattered localities in the Strait of Juan de Fuca and the southern Strait of Georgia. (Jordan and Gilbert, 1881c, 1881d; Evermann and Goldsborough, 1907; Miles, 1918; Bean and Weed, 1920; Schultz and DeLacy, 1936b; Miller and Borton, 1980; Peden and Hughes, 1984; Love et al., 2005; Love, 2011)

Pholis schultzi Schultz, 1931 Red gunnel

Extending from southern British Columbia at Rivers Inlet, Queen Charlotte Sound, to Diablo Cove, central California, the red gunnel is a rock and kelp dweller, found in the intertidal zone down to a depth of 26 m. Uncommon throughout its range, it is exceedingly rare in the Salish Sea, represented at only four known localities—off Lime Kiln Lighthouse and Deadman Bay on the west side of San Juan Island, Balkwill Lake on Texada Island in the Strait of Georgia, and at the entrance to Admiralty Inlet in Puget Sound. (Hubbs, 1928; Schultz and DeLacy, 1936b; Schultz and Hubbs, 1961; Peden, 1966a; Miller and Borton, 1980; Love et al., 2005; Lamb and Edgell, 2010; Love, 2011)

Anarhichadidae Wolffishes

Anarrhichthys ocellatus Ayres, 1855a Wolf-eel

The wolf-eel ranges from the southeastern Bering Sea east to Cape Menshikof, west along the Aleutians to the Krenitzin Islands and Gulf of Alaska, to northern Baja California at Escondido Reef. It is found primarily on rocky reefs and along shorelines, often in caves and crevices, from the intertidal zone to a depth of 226 m. Uncommon in the Salish Sea, there are about two dozen, widely scattered localities throughout the San Juan Islands and Puget Sound-from Skagit Bay and Port Townsend to the Tacoma Narrows and off Steamboat Island at the entrance to Totten Inlet, as well as Hood Canal—with additional records off Cape Flattery, Race Rocks, Saxe Point, and Victoria in the Strait of Juan de Fuca and in Gabriola Pass and Howe Sound in the southern Strait of Georgia. (Jordan and Gilbert, 1881c, 1881d; Jordan and Jouy, 1881; Bean, 1884b; Gill, 1911; Schultz, 1930; Schultz and DeLacy, 1936b; Miller and Borton, 1980; Feeney et al., 2007; Love, 2011)

Ptilichthyidae

Quillfishes

Ptilichthys goodei Bean, 1881b

Quillfish

Ranging from the southern Bering Sea and Aleutians to the Commander Islands and seas of Okhotsk and Japan in the west, and to central Oregon in the east, the snakelike quillfish is secretive and very seldom encountered. It is occasionally seen at night, attracted to the surface by lights, but usually remains buried in soft, muddy bottoms during the day to a maximum recorded depth of 360 m. Known from about two dozen specimens collected primarily by night-light and dip-net off the dock at the University of Washington Friday Harbor Laboratories on San Juan Island, it is extremely rare everywhere else in the Salish Sea. Additional localities are limited to Johns Island in the San Juan Archipelago, Trincomali Channel off Porlier Pass in the southern Gulf Islands, North Lagoon Point on the west side of Whidbey Island, off Manchester, Edmonds (on the basis of underwater photographs), and Scenic Beach Park near Seabeck in Hood Canal. (Gilbert, 1896a; Evermann and Goldsborough, 1907; Schultz, 1929, 1930; Chapman and DeLacy, 1933; Walker, 1953; Grinols, 1965; DeLacy et al., 1972; Lamb and Edgell, 1986, 2010; Love, 2011; Maslenikov et al., 2013)

Zaproridae Prowfishes

Zaprora silenus Jordan, 1896

Prowfish

The prowfish extends from the Bering Sea and Aleutian Islands to the Sea of Okhotsk and Hokkaido, Japan, in the west, and to Southern California at San Miguel Island in the east. Adults are generally found near the bottom at depths of 10–801 m, and the young are often taken near the surface. The earliest known record in our waters, one specimen collected off Nanaimo in October 1895, formed the basis for Jordan's original description

of the species, but since then it has been very rarely seen in the Salish Sea. Although this species is somewhat common off the mouth of the Strait of Juan de Fuca, with several records from off Umatilla Reef and Swiftsure Bank, Tatoosh Island, and Neah Bay, the only inland record is a specimen collected in 1987 off the mouth of the Puyallup River, near Tacoma, in southern Puget Sound. (Kincaid, 1919; Dymond, 1928; Schultz, 1934; Schultz and DeLacy, 1936b; Clemens and Wilby, 1946; Wilimovsky, 1964; Grinols, 1965; Allen and Smith, 1988; Smith et al., 2004; Love et al., 2005)

Scytalinidae

Graveldivers

Scytalina cerdale Jordan and Gilbert, 1880i

Graveldiver

Ranging from the western Aleutian Islands to Diablo Cove, central California, the graveldiver is found on soft bottoms, in tidepools, and the intertidal zone to a depth of 7 m. It was first recorded in 1880 by Jordan and Gilbert at Waadah Island, off Neah Bay, and since then there have been a number of additional collections made in Neah Bay and off Port Renfrew, Tongue Point, and Sooke in the Strait of Juan de Fuca and from San Juan and Lopez islands in the San Juan Archipelago. It has apparently not been collected in the Strait of Georgia or in Puget Sound. (Jordan and Gilbert, 1881c, 1881d; Kincaid, 1919; Hubbs, 1927; Schultz, 1930; Schultz and DeLacy, 1936b; Miller and Borton, 1980; Love et al., 2005; Hilton, 2009)

Trichodontidae

Sandfishes

Trichodon trichodon (Tilesius, 1813)

Pacific sandfish

The Pacific sandfish extends from the southeastern Bering Sea and Pribilof and Aleutian islands to the Commander Islands, southeastern Kamchatka, Kuril Islands, and Japan in the west, and to northern California at San Francisco in the east. It prefers intertidal areas, where it is often found buried in the sand after a receding tide but has been reported also to a depth of 375 m. In the Salish Sea, it is relatively common in and around the San Juan Islands (especially in East and West sounds off Orcas Island) and in Bellingham Bay. But it appears to be extremely rare or absent everywhere else in the Salish Sea, except for a specimen said to have been collected near Victoria in 1892, another trawled off Birch Bay in the southern Strait of Georgia in 2006, and a specimen each from the Whidbey Basin and central Puget Sound. (Schultz and DeLacy, 1936a; Clemens and Wilby, 1946; Wilimovsky, 1954, 1964; High, 1966; Miller and Borton, 1980; Lamb and Edgell, 1986, 2010; Allen and Smith, 1988; Okiyama, 1990; Love, 2011)

Ammodytidae Ammodytes personatus Girard, 1856

Sand lances
Pacific sand lance

An epipelagic schooling species often also found buried in soft substrate, from the intertidal zone near the surface to a depth of 100 m (but reported to 172 m), the Pacific sand lance ranges from the Bering Sea and Aleutian Islands to the Sea of Japan in the west, and to Southern California at Balboa Island in the east. First described from specimens collected off Cape Flattery by Lieutenant William Trowbridge during the Pacific Railroad Surveys of 1853-1855, it occurs in large schools along sandy shores everywhere off the coasts of Vancouver Island, Washington, and Oregon, as well as throughout the Strait of Juan de Fuca, from Neah Bay, Port Renfrew, and Pillar Point to Sooke, Victoria, Port Angeles, and Dungeness Bay; in and around the San Juan Archipelago and in Bellingham Bay; and in Puget Sound from Similk Bay and Admiralty Inlet to southern Hood Canal in the west and to Alki Point in the east, with a few scattered localities as far south as Henderson Bay, Carr Inlet, and the entrance to Eld Inlet. In the southern Strait of Georgia it extends at least as far north as Porlier Pass in the west and Sand Heads Light off the mouth of the Fraser River in the east. This species was recently distinguished from Ammodytes hexapterus Pallas, 1814, which appears to be restricted to northern Alaska and the Arctic and western Pacific oceans, and is, therefore, more appropriately referred to as the Arctic sand lance. The common name Pacific sand lance is hereby reassigned to A. personatus to more accurately reflect its distribution. (Jordan and Gilbert, 1881c, 1881d; Bean, 1883; Starks, 1896, 1911; Schultz and DeLacy, 1936b; Clemens and Wilby, 1946; Barraclough^{27, 28, 29}; Love et al., 2005; Love, 2011; Mecklenburg et al., 2011; Orr et al., 2015)

Icosteidae Ragfishes

Icosteus aenigmaticus Lockington, 1880d

Ragfish

Originally described by Lockington as lacking "firmness"—"it can be doubled up as readily as a piece

²⁷Barraclough, W. E. 1967. Data record: number, size and food of larval and juvenile fish caught with a two boat surface trawl in the Strait of Georgia, April 25–29, 1966. Fish. Res. Board Can. Manuscr. Rep. Ser. 922, 54 p. [Available at http://www.dfo-mpo.gc.ca/Library/12655.pdf.]

²⁸Barraclough, W. E. 1967. Data record: number, size, and food of larval and juvenile fish caught with an Isaacs-Kidd trawl in the surface waters of the Strait of Georgia, April 25–29, 1966. Fish. Res. Board Can. Manuscr. Rep., Ser. 926, 79 p. [Available at http://www.dfo-mpo.gc.ca/Library/30481.pdf.]

²⁹Barraclough, W. E. 1967. Data record: number, size and food of larval and juvenile fish caught with a two-boat surface trawl in the Strait of Georgia, June 6–8, 1966. Fish. Res. Board Can. Manuscr. Rep. Ser. 928, 58 p. [Available at http://www.dfo-mpo. gc.ca/Library/31897.pdf.]

of soft, thick rag"—the ragfish ranges from the Bering Sea to the Pacific coast of southern Honshu, Japan, in the west, and to the Gulf of Alaska and Southern California at Point Loma in the east. It occupies the surf zone to a depth of 1420 m. The young are often found in shallow water or offshore near the surface, and the adults are more often seen near the bottom in deeper water. Rare in the Salish Sea, it is known from only a few widely scattered records—near Victoria in the Strait of Juan de Fuca; off San Juan and Lopez islands; and off Port Townsend, Mutiny Bay, Colvos Passage (west side of Vashon Island), Gig Harbor, Point Defiance, Commencement Bay, and Budd Inlet near Olympia. (Bean, 1888; Goode and Bean, 1896; Bean, 1899; Kincaid, 1919; Crawford, 1927b; Pritchard, 1929; Schultz, 1930; Schultz et al., 1932; Schultz and DeLacy, 1936a; Cowan, 1938; Miller and Borton, 1980; Allen, 2001)

Gobiesocidae

Clingfishes

Gobiesox maeandricus (Girard, 1858b)

Northern clingfish

The northern clingfish ranges from southeastern Alaska at Noves Island to central Baja California, where it prefers tidepools and the intertidal zone to a depth of 140 m. It is common in and around the San Juan Archipelago (especially off San Juan Island and the southernmost tip of Lopez Island) and in central Puget Sound, from Port Ludlow to Alki Point and Lincoln Park Beach, but rarely encountered elsewhere in the Salish Sea. In the Strait of Juan de Fuca it has been collected in Neah and Clallam bays, off Port Renfrew, Tongue Point, Sooke, Esquimalt, and Victoria, east of Port Angeles near the mouth of Morse Creek, and in Sequim and Discovery bays; and in the Strait of Georgia it has been found off Nanaimo, in Departure Bay, south of Cherry Point, and off New Westminster, Burrard Inlet, Popham Island, and Comox. (Jordan and Starks, 1895; Starks, 1896, 1905, 1911; Bean and Weed, 1920; Shelford et al., 1935; Clemens and Wilby, 1946; Batts, 1961; Miller and Borton, 1980; Cross, 1981; Love, 2011)

Gobiidae

Gobies

Clevelandia ios (Jordan and Gilbert, 1882b)

Arrow goby

Extending from Rivers Inlet, British Columbia, to southern Baja California at San Bartolome Bay and the Gulf of California, the arrow goby is found in estuaries, lagoons, and tidal sloughs, usually at depths less than 10 m, but recorded to a depth of 45 m. It was first collected in June 1880 from Saanich Arm by Jordan and Gilbert, who retrieved a single specimen from

the stomach of a whitespotted greenling. Since then it has been recorded from numerous but widely scattered localities throughout most of the Salish Sea-off Port Renfrew, Maple Grove, and Victoria in the Strait of Juan de Fuca; off San Juan, Shaw, and Blakely islands in the San Juan Archipelago and in Chuckanut Bay near Bellingham; in the Strait of Georgia, from Saanich Arm, Pender Harbour, Departure and Boundary bays, New Westminster, Whytecliff Park, Taylor Bay on Gabriola Island, and Comox Harbour; in Puget Sound, off Fidalgo Island in Skagit Bay, Holmes Harbor on Whidbey Island, off Everett, Port Madison, Elliott Bay, Eld Inlet, and Oyster Bay at the extreme southern end of Totten Inlet; and in Anderson Cove and Bywater and Quilcene bays in Hood Canal. (Jordan and Starks, 1895; Gilbert, 1904; Kincaid, 1919; Shelford et al., 1935; Schultz and DeLacy, 1936b; Carter, 1965; Miller and Borton, 1980; Love, 2011)

Lepidogobius lepidus (Girard, 1858b)

Bay goby

The bay goby ranges from southeastern Alaska at Kegan Cove to central Baja California at Cedros Island and Sebastian Vizcaino Bay. It inhabits the intertidal zone to a depth of 305 m. The species is abundant throughout most of the San Juan Archipelago (especially in East and West sounds off Orcas Island), in Bellingham and Padilla bays, and throughout Puget Sound from Skagit Bay and off Port Townsend to Eld Inlet, including Hood Canal, from Dabob Bay to the mouth of The Great Bend. It is common as well in the Strait of Georgia, extending at least as far north as Comox, but less well known in the Strait of Juan de Fuca where known localities are limited to Esquimalt and Victoria. (Jordan and Gilbert, 1881c, 1881d; Jordan and Starks, 1895; Kincaid, 1919; Schultz and DeLacy, 1936b; Clemens and Wilby, 1946; DeLacy et al., 1972; Miller and Borton, 1980; Love, 2011)

Rhinogobiops nicholsii (Bean, 1882b) (Fig. 9D)

Blackeye goby

Ranging from southeastern Alaska near Sitka to central Baja California at least as far south as Punta Rompiente (as well as Guadalupe and Cedros islands), the blackeye goby is found in the intertidal zone to a depth of more than 640 m. It was originally described in 1882 from a single specimen collected in Departure Bay. Since then it has been recorded from off Port Renfrew, Port Angeles, Sooke, Saxe Point, and Victoria in the Strait of Juan de Fuca; from San Juan, Orcas, and Brown islands in the San Juan Archipelago; and from scattered localities in Puget Sound, including off Edmonds, Golden Gardens to Meadow Point, off Port Madison and Port Orchard, off the mouth of the Duwamish River, and in Case Inlet. In Hood Canal it has been collected in Dabob Bay, off Seal Rock, Holly, and at the mouth of The Great Bend. This

goby is apparently more common in the southern Strait of Georgia, and numerous specimens have been taken in Departure, English, and Horseshoe bays, in Pender Harbour, in Burrard Inlet and Howe Sound, off Popham Island, and farther north to Jervis Inlet. This species was earlier known as *Coryphopterus nicholsi*. (Kincaid, 1919; Wismer and Swanson, 1935; Clemens and Wilby, 1946; Barraclough²⁸; Miller and Borton, 1980; Cole, 1984; Csepp and Wing, 2000; Love et al., 2005; Love, 2011)

Sphyraenidae

Barracudas

Sphyraena argentea Girard, 1854c

Pacific barracuda

Ranging from Kodiak Island and the Gulf of Alaska to Cape San Lucas, southern Baja California, the southwestern Gulf of California, and the Revillagigedo Islands, the Pacific barracuda is a nearshore, epipelagic, schooling species, found near the surface to a depth of 38 m. Although considered rare north of Point Conception, California, individuals are occasionally taken off the Washington coast and some venture into the Salish Sea. The earliest known occurrence in our waters was reported in 1878 by Franz Steindachner on the basis of a specimen collected in Gig Harbor in central Puget Sound. A second individual was captured in 1904 in a fish trap at Otter Point near Sooke in the Strait of Juan de Fuca, and additional material has since been taken in San Juan Channel, off West Beach at the northwestern tip of Whidbey Island, and off Port Madison. (Steindachner, 1878; Starks, 1896; Kincaid, 1919; Cowan, 1938; Van Cleve and Thompson, 1938; Miller and Borton, 1980; Love et al., 2005; Love, 2011)

Trichiuridae

Cutlassfishes

Benthodesmus pacificus Parin and Becker, 1970

North Pacific frostfish

The North Pacific frostfish has been collected from the Kyushu-Palau Ridge and Ryukyu Islands, Japan, and from the Strait of Juan de Fuca to central California at Monterey Bay. It is a benthopelagic species that extends to a depth of at least 380 m but sometimes migrates to the surface; juveniles are mesopelagic. Extremely rare in the Salish Sea, the only two known records are a specimen captured in May 1916 off Bentinck Island near Victoria (reported by Gilbert as Benthodesmus atlanticus) and another in March 1949 from Skunk Bay near Point No Point in central Puget Sound (reported by Peden and Hughes as Benthodesmus tenuis and confused by others with Benthodesmus simonyi). (Gilbert, 1917; Clemens and Nowell, 1963; Anderson and Cailliet, 1975; Peden, 1980; Peden and Hughes, 1986; Nakamura and Parin, 1993; Miller and Borton, 1980; McAllister, 1990; Love et al., 2005)

Scombridae

Mackerels

Sarda chiliensis (Cuvier, 1832)

Pacific bonito

The Pacific bonito has an antitropical distribution, with a northern population ranging from the northeastern Gulf of Alaska to southern Baja California off Cape San Lucas and the Revillagigedo Islands and a southern population extending from Máncora, Peru, to Talcahuano, Chile. A nearshore schooling species, it is found at the surface to depths as great as 110 m. Although considered rare north of California, it is relatively common off the west coast of Vancouver Island and Washington State but seldom seen in the restricted waters of the Salish Sea. A number of occurrences in central Puget Sound, off Richmond Beach, in Rolling Bay (Bainbridge Island), and near Seattle, were reported in the Fisherman's News in 1963, with titles "Unusual catch" and "Sound gillnets take bonito." Additional localities in the Salish Sea include Sooke and Victoria in the Strait of Juan de Fuca, off Yellow Point in the southern Strait of Georgia, and Kingston and Elliott Bay in Puget Sound. (Kincaid, 1919; Quast, 1964; Manzer, 1965; Patten et al., 1965; Miller and Borton, 1980; Collette and Nauen, 1983; Love et al., 2005; Love 2011)

Scomber japonicus Houttuyn, 1782

Pacific chub mackerel

The Pacific chub mackerel is widely distributed throughout temperate and tropical seas around the world. In the eastern Pacific it ranges from the Gulf of Alaska to the Gulf of California and from Panama to Chile, including the Galapagos Islands. It is apparently absent in the intervening waters between southern Mexico and northern Panama. A coastal pelagic species, it forms large schools, primarily over the continental slope, and in surf zones as well, from the surface to a depth of about 300 m, reaching greatest depths during the day. It is common off the outer coasts of Vancouver Island and Washington State but extremely rare in the Salish Sea. Known localities include Point No Point in the Strait of Juan de Fuca, Nanaimo Harbour in the southern Strait of Georgia, and off Everett, Edmonds, and Maury Island in Puget Sound. (Kincaid, 1919; Fowler, 1923; Hubbs and Schultz, 1929; Miller and Borton, 1980; Collette and Nauen, 1983; Eschmeyer and Herald, 1983; Love et al., 2005; Love, 2011)

Stromateidae

Butterfishes

Peprilus simillimus (Ayres, 1860b)

Pacific pompano

Ranging from Queen Charlotte Sound, British Columbia, to southern Baja California at Magdalena Bay and the Gulf of California, the Pacific pompano is a pelagic, schooling species found in surf zones and common over

sandy bottoms along exposed coasts, to a depth of about 90 m (but reported to 311 m). Rather common off the coast of Vancouver Island, but rare in the Salish Sea, it is known from off Sooke and Victoria in the Strait of Juan de Fuca; in East Sound off Orcas Island in the San Juan Archipelago; in Bellingham Bay; in the southern Strait of Georgia off the mouth of the Fraser River, in Pender Harbour, and off Denman Island; and in Puget Sound in the Whidbey Basin, off La Conner, at Lagoon Point, in Port Ludlow, Port Madison, Golden Gardens, off Myrtle Edwards Park, Port Orchard, Fletcher Bay, Tacoma, and in Dabob Bay. (Jordan and Gilbert, 1881c, 1881d; Starks, 1896; Kermode, 1909; Kincaid, 1919; Roedel, 1953; Batts, 1960; Clemens and Wilby, 1961; High, 1966; Miller and Borton, 1980; Love, 2011; Essington et al., 2013).

PLEURONECTIFORMES

FLATFISHES

Paralichthyidae

Sand flounders

Citharichthys sordidus (Girard, 1854b)

Pacific sanddab

The Pacific sanddab is common in shallow waters along the west coast of North America, extending from the western Gulf of Alaska to southern Baja California at Cape San Lucas. Typically collected off muddy and sandy bottoms at depths of 10–150 m and occasionally as deep as 549 m, it is exceedingly abundant everywhere throughout the Salish Sea. (Jordan and Gilbert, 1881c, 1881d; Jordan, 1884; Tanner, 1894; Gilbert, 1896c; Jordan and Starks, 1895; Evermann and Goldsborough, 1907; Kincaid, 1919; Miller and Borton, 1980; Kramer et al., 1995; Love et al., 2005; Love, 2011)

Citharichthys stigmaeus Speckled sanddab Jordan and Gilbert, 1882a

Nearly sympatric with its close relative, the Pacific sanddab (described previously), the speckled sanddab ranges from the northern Gulf of Alaska in Prince William Sound to southern Baja California at Magdalena Bay and in Concepcion Bay in the Gulf of California (and perhaps also to Ecuador and Peru). It is usually found on soft bottoms at depths less than 60 m, and rarely recorded as deep as 366 m. In the Salish Sea, it is very abundant everywhere in appropriate habitat. (Evermann and Goldsborough, 1907; Starks and Morris, 1907; Starks, 1911; Kincaid, 1919; Bean and Weed, 1920; Miller and Borton, 1980; Kramer et al., 1995; Love et al., 2005; Love, 2011)

Pleuronectidae

Righteye flounders

Atheresthes stomias (Jordan and Gilbert, 1880l)

Arrowtooth flounder

The arrowtooth flounder is abundant and commercially fished in the Bering Sea, off the Aleutian Islands, off Ka-

mchatka, and in the Gulf of Alaska. Although not as common farther south, it ranges to Southern California off Santa Barbara where it inhabits soft bottoms at depths of 9–1145 m and more often between 100 and 500 m. It is found throughout the Salish Sea. (Tanner, 1890, 1894; Rathbun, 1894; Gilbert, 1896c; Schmitt et al., 1915; Fowler, 1923; Miller and Borton, 1980; Kramer et al., 1995; Love et al., 2005; Love, 2011)

Eopsetta jordani (Lockington, 1879a)

Petrale sole

Known from scattered records in the eastern Aleutian Islands and western Gulf of Alaska, the petrale sole is more commonly found in the eastern Gulf of Alaska at Yakutat Bay, through Southeast Alaska, to the Coronado Islands of northern Baja California. It occurs from the surface to a depth of 550 m. In the Salish Sea, it has been recorded throughout the area, in both straits to southern Puget Sound (including Hood Canal), although it is uncommon in the San Juan Archipelago. (Jordan and Gilbert, 1881c, 1881d; Jordan, 1884; Rathbun, 1894; Evermann and Goldsborough, 1907; Schmitt et al., 1915; Johnston, 1917; Kincaid, 1919; Miller and Borton, 1980; Kramer et al., 1995; Love et al., 2005; Love, 2011)

Glyptocephalus zachirus Lockington, 1879c

Rex sole

The rex sole is widespread across the North Pacific, extending from the northern Bering Sea and Aleutians to the northern Kuril Islands in the west, and to central Baja California in the east. It occurs at the surface to a maximum known depth of 1145 m, but is more often found between 100 and 500 m. It is exceedingly abundant throughout the Salish Sea. (Tanner, 1890, 1894; Rathbun, 1894; Gilbert, 1896c; Starks, 1911; Schmitt et al., 1915; Kincaid, 1919; Schmidt, 1929; Clemens and Wilby, 1961; Miller and Borton, 1980; Kramer et al., 1995; Love et al., 2005; Love, 2011)

Hippoglossoides elassodon Jordan and Gilbert, 1880k

Flathead sole

Occurring throughout the Bering Sea and Aleutians to the northern Kuril Islands in the west, and to Monterey, California, in the east, the flathead sole is found near the surface to a maximum known depth of about 800 m, although it is considerably more common in moderately shallow waters. Like nearly all our local flatfishes, it is widespread and exceedingly abundant in the Salish Sea. (Jordan and Gilbert, 1881c, 1881d; Jordan, 1884, 1887; Jordan and Starks, 1895; Evermann and Goldsborough, 1907; Starks, 1911; Kincaid, 1919; Miller and Borton, 1980; Kramer et al., 1995; Love et al., 2005; Love, 2011)

Hippoglossus stenolepis Schmidt, 1904

Pacific halibut

The Pacific halibut is the most important commercially harvested flatfish in the North Pacific Ocean and, arguably, in the world. It ranges from the northern Bering Sea, Aleutian Islands, and across the North Pacific to the seas of Okhotsk and Japan in the west, and to northern Baja California in the east, occupying depths of 5 to 2000 m. Abundant off the outer coasts of British Columbia, Washington, and Oregon, it is common as well throughout the Salish Sea, although most often taken in the Strait of Juan de Fuca and in northern and central Puget Sound. (Jordan and Gilbert, 1881c, 1881d; Hammond, 1887; Jordan, 1887; Collins, 1892; Kincaid, 1919; Fowler, 1923; Thompson and Freeman, 1930; Miller and Borton, 1980; Kramer et al., 1995; Love et al., 2005; Love, 2011)

Parophrys vetulus (Girard, 1854a) × Forkline sole Platichthys stellatus (Pallas, 1787)

Confirmed as an intergeneric hybrid between the English sole and the starry flounder, the forkline sole remains poorly understood geographically. Jordan and others proposed a range northward to Alaska, and Clemens and Wilby reported it from the west coast of Vancouver Island, but voucher specimens for these records no longer exist. Reports by Herald and Reed of specimens taken off Oregon and northern California have been validated, but over the past century the Salish Sea is the only region where the forkline sole has been consistently collected. Known localities in the Salish Sea include Drayton Harbor near Blaine, Point Roberts, Padilla Bay near Anacortes, Oak Harbor, Saratoga Passage near Coupeville, Possession Bay, Port Orchard, and Carr Inlet. (Jordan and Gilbert, 1880k, 1881c, 1881d; Jordan, 1884; Kincaid, 1919; Villadolid, 1927; Jordan et al., 1930; Schultz and Smith, 1936; Herald, 1941; Clemens and Wilby, 1961; Reed, 1964; Garrett et al., 2007)

Isopsetta isolepis (Lockington, 1880a)

Butter sole

Ranging from the southeastern Bering Sea and the central Aleutians at Amchitka Island to Southern California at Ventura, the butter sole is found on soft, muddy, or silty bottoms at depths of 2–425 m, but it is more commonly seen at depths between 18 and 100 m. In the Salish Sea, it is common everywhere in appropriate habitat, except in the Strait of Juan de Fuca where it is known from only a few scattered records in Neah and Discovery bays. (Jordan and Gilbert, 1881c, 1881d; Jordan, 1884; Tanner, 1890; Rathbun, 1894; Evermann and Goldsborough, 1907; Starks, 1911; Clemens and Wilby, 1961; Miller and Borton, 1980; Kramer et al., 1995; Love et al., 2005; Love, 2011)

Lepidopsetta bilineata (Ayres, 1855a) (Fig. 10A)

Rock sole

The rock sole has been recorded from the Pribilof Islands in the Bering Sea, the western Aleutian Islands near Buldir Island, the Gulf of Alaska, and British Columbia to southern California at Tanner Bank. It is usually found on sandy bottoms at depths of 13–339 m. The species is widespread and exceedingly abundant in appropriate habitat throughout the Salish Sea. (Jordan and Gilbert, 1881c, 1881d; Jordan, 1884, 1887; Rathbun, 1894; Jordan and Starks, 1895; Starks, 1896, 1911; Evermann and Goldsborough, 1907; Kincaid, 1919; Miller and Borton, 1980; Kramer et al., 1995; Orr and Matarese, 2000; Love et al., 2005; Love, 2011; Maslenikov et al., 2013)

Lepidopsetta polyxystra Orr and Matarese, 2000

Northern rockfish

Recently described and distinguished from its congener, the rock sole (described previously), the northern rockfish is abundant throughout the eastern North Pacific from the Bering Sea (where it is the target of significant commercial fisheries) to the Sea of Okhotsk, the Kuril Islands, and northern Hokkaido, and from the Aleutian Islands and Gulf of Alaska to its southernmost extent in Puget Sound. This flatfish is present in Hecate Strait off the coast of British Columbia but so far has not been taken along the outer coast of Vancouver Island. On sandy bottoms at depths of 3–517 m, it is abundant everywhere throughout the Salish Sea. (Miller and Borton, 1980; Kramer et al., 1995; Love et al., 2005; Love, 2011)

Limanda aspera (Pallas, 1814)

Yellowfin sole

The yellowfin sole ranges from the Beaufort Sea off Point Barrow, and possibly farther east, to the Okhotsk Sea and Sea of Japan off Korea in the west, and to Atka Island in the Aleutians, from the Gulf of Alaska to British Columbia at Barkley Sound, and the Salish Sea in the east. It is said to be found on soft bottoms at depths of 5-600 m, but this lower limit, now well-fixed in the scientific literature, is probably in error as the yellowfin sole is generally a shallow-water flatfish, especially during the summer months, and is very rarely (if ever) taken below a depth of 250 m. In the Salish Sea it is represented by only two known specimens collected on 20 June 1963 in East Sound, Orcas Island, in the San Juan Archipelago and trawled at a depth of 20-37 m. Henry Fowler recorded this species from "the fish markets and about the wharves of Seattle," but Schultz and DeLacy thought these specimens were "probably taken by commercial fisherman in Alaska." (Hubbs, 1915; Fowler, 1923; Schultz and DeLacy, 1936a; Clemens and Wilby, 1961; Wilimovsky, 1964;




Figure 10

Fishes of the Salish Sea: (A) rock sole (Lepidopsetta bilineata) and (B) starry flounder (Platichthys stellatus). © Joseph R. Tomelleri.

Allen and Smith, 1988; Kramer et al., 1995; Barber et al., 1997; Love et al., 2005; Love, 2011)

Lyopsetta exilis Slender sole (Jordan and Gilbert, 1880g)

Ranging from the eastern Bering Sea, the western Gulf of Alaska, and Unalaska Island to southern Baja California, the slender sole is widespread and extremely abundant almost everywhere in the Salish Sea at depths of 9–1145 m, but it is most commonly found at depths between 40 and 110 m. (Jordan and Gilbert, 1881c, 1881d; Jordan, 1884; Rathbun, 1894; Jordan and Starks, 1895; Evermann and Goldsborough, 1907; Starks, 1911; Gilbert, 1915; Kincaid, 1919; Miller and Borton, 1980; Kramer et al., 1995; Love et al., 2005; Love, 2011; Maslenikov et al., 2013)

Microstomus pacificus (Lockington, 1879b)

Dover sole

An abundant, deep-dwelling, commercially important species common on the outer continental shelf and upper slope waters of the northern Bering Sea and Aleutian Islands that extends south to southern Baja California at Punta San Juanico, the Dover sole has been captured on muddy bottoms at depths of 2–1400 m. It is widespread and abundant throughout the Salish Sea. (Jordan and Gilbert, 1881c, 1881d; Jordan, 1884; Rathbun, 1894; Jordan and Starks, 1895; Evermann and Goldsborough, 1907; Starks, 1911; Kincaid, 1919; Schultz, 1930; Miller and Borton, 1980; Kramer et al., 1995; Love et al., 2005; Love, 2011)

Parophrys vetulus Girard, 1854a

English sole

One of the most common flatfishes in the Salish Sea and found in great abundance almost everywhere in appropriate habitat, the English sole ranges from the northern Bering Sea and western Aleutian Islands to central Baja California at San Cristobal Bay. It is usually found in the intertidal and shallow subtidal zones, but it has been reported to a maximum known depth of 550 m. (Jordan and Gilbert, 1881c, 1881d; Jordan, 1887; Tanner, 1890, 1894; Rathbun, 1894; Jordan and Starks, 1895; Evermann and Goldsborough, 1907; Starks, 1911; Kincaid, 1919; Miller and Borton, 1980; Kramer et al., 1995; Love et al., 2005; Love, 2011)

Platichthys stellatus Starry flounder (Pallas, 1787) (Fig. 10B)

The starry flounder is common and widespread throughout the North Pacific, ranging from the Chukchi and Beaufort seas in the Canadian Arctic, south through the Bering Sea and Aleutian Islands, to the seas of Okhotsk and Japan in the west, and to Southern California off Los Angeles in the east. Although usually found in the intertidal zone, and often venturing into brackish- and freshwaters, it has been collected as deep as 600 m. It is common in shallow waters and estuaries throughout the Salish Sea, and often taken as juveniles in freshwater. (Suckley, 1860; Hallock, 1877; Jordan and Gilbert, 1881c, 1881d; Jordan, 1887; Tanner, 1890; Rathbun, 1894; Jordan and Starks, 1895; Starks, 1896, 1911; Evermann and Goldsborough, 1907; Kincaid, 1919; Fowler, 1923; Miller and Borton, 1980; Kramer et al., 1995; Love et al., 2005; Love, 2011; Orr, in press)

Pleuronichthys coenosus Girard, 1854a

C-O sole

Ranging from southeastern Alaska at Sitka to southern Baja California at Punta Abreojos, on soft bottoms near the surface to a depth of 350 m (but usually in less than 20 m), the C-O sole is common in the San Juan Islands, the Strait of Georgia, and throughout Puget Sound (especially in the central and southern parts of the Sound), but apparently it is much less abundant in the Strait of Juan de Fuca where known localities include Port Angeles and Sequim and Discovery bays. (Jordan and Gilbert, 1881c, 1881d; Jordan, 1884, 1887; Jordan and Starks, 1895; Evermann and Goldsborough, 1907; Starks, 1911; Starks and Thompson, 1911; Kincaid, 1919; Fowler, 1923; Miller and Borton, 1980; Kramer et al., 1995; Love et al., 2005; Love, 2011)

Pleuronichthys decurrens Jordan and Gilbert, 1881c

Curlfin sole

Ranging from the Aleutians off the northwest coast of Unimak Island, through the Gulf of Alaska, to southern Baja California at Punta San Juanico, the curlfin solein rather stark contrast to other flatfishes of our region, which are all widespread and extremely abundant in the Salish Sea—is rarely seen in our waters. Records are limited to Port Angeles in the eastern Strait of Juan de Fuca and off Edmonds, Meadow Point, Point Defiance, and Case Inlet in Puget Sound. It is usually found in estuaries and other protected waters along the open coast, on soft bottoms and along rock-sand interfaces, from the intertidal zone to a maximum recorded depth of 349 m. (Starks and Thompson, 1911; Walford, 1931; Schultz and DeLacy, 1936b; Clemens and Wilby, 1961; Miller and Lea, 1972; Kramer et al., 1995; Love et al., 2005; Love, 2011)

Psettichthys melanostictus Girard, 1854a

Sand sole

The sand sole ranges from the southeastern Bering Sea and eastern Aleutian Islands to Southern California at

La Jolla. Widespread and extremely abundant throughout the Salish Sea, it is found on sandy bottoms in the intertidal zone to a depth of 325 m. (Jordan and Gilbert, 1881c, 1881d; Rathbun, 1894; Jordan and Starks, 1895; Evermann and Goldsborough, 1907; Starks, 1911; Kincaid, 1919; Fowler, 1923; Miller and Borton, 1980; Kramer et al., 1995; Love et al., 2005; Love, 2011)

Cynoglossidae

Tonguefishes

Symphurus atricaudus (Jordan and Gilbert, 1880a)

California tonguefish

Although common off Southern California and extending south to Panama, the California tonguefish is rare north of Point Conception, with scattered records in shallow coastal waters. The northern extent of its range is the Salish Sea, where it is known from a single specimen collected in Samish Bay, south of Bellingham. It is found on sand and mud bottoms at depths of 2–55 m. (Dinnel and Rogers, 1986; Kramer et al., 1995; Love et al., 2005; Love, 2011)

TETRAODONTIFORMES

PLECTOGNATHS

Molidae

Molas

Mola mola (Linnaeus, 1758)

Ocean sunfish

The ocean sunfish has a circumglobal distribution in temperate and tropical waters. In the Pacific it ranges from the Gulf of Alaska to the southern Kuril Islands and Japan in the west, and to Las Cruces, central Chile, in the east, including the Gulf of California and the Galapagos Islands. A pelagic species, it is found on the surface to a depth of 644 m; the deepest known occurrence off eastern North Pacific coasts is 392 m. It is often observed along the coasts of British Columbia, Washington, and Oregon, but it very rarely ventures into the restricted waters of the Salish Sea. The few known records in the Salish Sea include at Cape Flattery and in Neah Bay at the mouth of the Strait of Juan de Fuca, in San Juan Harbor and at Quathiaski Cove at the northern end of the Strait of Georgia, and in Puget Sound off Duwamish Head and at Blakely Rock on the east side of Bainbridge Island. (Kincaid, 1919; Hubbs and Schultz, 1929; Schultz and DeLacy, 1936c; Clemens and Wilby, 1961; Grove and Lavenberg, 1997; Cartamil and Lowe, 2004; Love et al., 2005; Yoshita et al., 2009; Love, 2011)

Comments

While 37 species (plus the forkline sole) appear on the checklist of Salish Sea fishes for the first time (see Table 1), the following five species have been removed:

Raja stellulata Jordan and Gilbert, 1880c (starry skate): This species ranges from off Eugene, Oregon, to central Baja California at Cedros Island and Sebastian Vizcaino Bay and is found on soft bottoms at depths of 2–732 m. There is no credible evidence that this species occurs in the Salish Sea. Material reported by Gilbert in 1896 from collections made by the Albatross off Cape Flattery and in the Strait of Juan de Fuca was reidentified by Evermann and Goldsborough as Raja binoculata. A specimen identified as Raja stellulata, collected in 1906 from Upright Channel in the San Juan Islands, was originally archived in the University of Washington Burke Museum Fish Collection, but it has long since disappeared. Most vouchered records from Alaska are misidentified specimens of the Alaska skate, Bathyraja parmifera (Bean, 1881b), and no vouchers are available to support records from the Queen Charlotte Islands, which are most likely misidentifications as well. Illustrations published by Hart, and probably those by Clemens and Wilby, are based on Alaskan examples of Bathyraja parmifera. (Gilbert, 1896c; Starks, 1911; Kincaid, 1919; Schultz and DeLacy, 1935; Clemens and Wilby, 1946, 1961; Hart, 1973; Ebert, 2003; Love et al., 2005; Orr et al., 2011)

Artedius corallinus (Hubbs, 1926a) (coralline sculpin): All the recent literature indicates that this species ranges from Washington State to central Baja California at San Martin Island, but the sole Washington record, from off Orcas Island in the San Juan Archipelago (collected by dredge in summer 1963), is based on a misidentified specimen of A. harringtoni. In addition to the lack of valid Washington records, the coralline sculpin is unknown off coastal Oregon. The northernmost limit of this species is probably Arena Cove on the Mendocino Coast, north of San Francisco. (Miller and Lea, 1972; Eschmeyer and Herald, 1983; Ragland and Fischer, 1987; Gilbert and Williams, 2002; Love, 2011)

Lycodes diapterus Gilbert, 1892 (black eelpout): This species ranges from off the outer coast of Vancouver Island to Southern California as far south as San Diego at depths of 146–844 m. There is no evidence that it occurs in our waters. Former inclusion in the Salish Sea ichthyofauna was based solely on Gilbert's type series of six specimens, one of which was collected in Puget Sound, but subsequently reidentified by Stevenson and Sheiko as Lycodes beringi Andriashev, 1935. (Jordan and Evermann, 1896, 1898b; Bayliff, 1959; Miller and Lea, 1972; Stevenson and Sheiko, 2009)

Liparis beringianus (Gilbert and Burke, 1912) (Bering snailfish): This species was originally described as Cyclogaster beringianus and referenced in earlier Puget Sound checklists as Polypera beringianus, based in part on a specimen collected at Port Townsend. Since that time, several authors, beginning with Charles Burke in 1930, have suggested that it represents the juveniles of

Liparis greeni. Agreeing with this opinion, we hereby remove the name Liparis beringianus from the Salish Sea ichthyofauna. (Burke, 1930; DeLacy et al., 1972; Miller and Borton, 1980; Mecklenburg et al., 2002; Chernova et al., 2004; Love et al., 2005)

Hyperprosopon argenteum Gibbons, 1854a (walleye surfperch): All the recent literature indicates that this species ranges from Vancouver Island to central Baja California at Punta San Rosarito, but the Vancouver Island record (four specimens collected in Esquimalt Harbour, well inside the Strait of Juan de Fuca)—which, if valid, would constitute the only known occurrence of this species north of Willapa Bay, Washington-is erroneous. Schultz and DeLacy (followed by Clemens and Wilby) cited Günther as the source for the Esquimalt record, but Günther (1862:248) referred these four specimens ("i-l. Adult: skins. Esquimalt Harbour, Vancouver Islands") not to Hyperprosopon argenteum but to Ditrema aggregatum, a synonym of Cymatogaster aggregata. On this evidence, Hyperprosopon argenteum is hereby removed from the Salish Sea ichthyofauna. (Günther, 1862; Schultz and DeLacy, 1936b; Clemens and Wilby, 1946, 1961; Peden, 1966b; Miller and Lea, 1972; Eschmeyer and Herald, 1983; Peden and Hughes, 1986; Love, 2011)

Acknowledgments

Grateful appreciation is extended to J. Gaydos for his initial encouragement to prepare this checklist and for securing financial support made available to us by way of a generous private donation by B. and L. Hoglund through the SeaDoc Society, a program of the Wildlife Health Center, and a center of excellence at the School of Veterinary Medicine, University of California at Davis. We thank the following individuals and their institutions for providing data and loans of specimens: H. Bart and J. Mann (Tulane University, New Orleans), D. Buth (University of California, Los Angeles), D. Catania and R. Lea (California Academy of Sciences, San Francisco), B. Coad and N. Alfonso (Canadian Museum of Nature, Ottawa), W. Eschmeyer (Florida Museum of Natural History, Gainesville), R. Feeney (Los Angeles County Museum of Natural History), G. Gillespie (Fisheries and Oceans Canada, Nanaimo), G. Hanke, H. Gartner, K. Sendall, and L. Kennes (Royal British Columbia Museum, Victoria), M. Love (University of California, Santa Barbara), K. Maslenikov (University of Washington, Seattle), W. Palsson (formerly Washington Department of Fish and Wildlife, now Alaska Fisheries Science Center, Seattle), B. Sidlauskas and T. Lyman (Oregon State University, Corvallis), W. Starnes and G. Hogue (North Carolina State Museum of Natural Sciences, Raleigh), E. Taylor (University of British Columbia, Vancouver), and H. Walker (Scripps Institution of Oceanography, La Jolla). Early drafts of the manuscript were critically read by M. Busby, J. Gaydos, M. Love, K. Maslenikov, C. Mecklenburg, W. Palsson, D. Stevenson, E. Taylor, and three anonymous reviewers, all of whom helped to improve the final version. Finally, we give special thanks to S. Freelan for use of his map of the Salish Sea; and to J. Tomelleri for use of his wonderful drawings of Salish Sea fishes, a full set of which will be used to illustrate a forthcoming book on the fishes of the Salish Sea. A portion of the drawings reproduced here were made possible with financial assistance provided by The Eppley Foundation for Research, New York; we sincerely thank I. Eisenstadter, H. Held, and members of the board of this foundation for their generosity.

Literature cited

Abookire, A. A., J. F. Piatt, and S. G. Speckman.

2002. A near surface, daytime occurrence of two mesopelagic fish species (*Stenobrachius leucopsarus* and *Leuroglossus schmidti*) in a glacial fjord. Fish. Bull. 100:376–380.

Ackerman, J. T., M. C. Kondratieff, S. A. Matern, and J. J. Cech.

2000. Tidal influence on spatial dynamics of leopard sharks, *Triakis semifasciata*, in Tomales Bay, California. Environ. Biol. Fish. 58:33–43.

Adams, P., C. Grimes, J. Hightower, S. Lindley, M. Moser, and M. Parsley.

2007. Population status of North American green sturgeon *Acipenser medirostris*. Environ. Biol. Fish. 79:339–356.

Agassiz, L.

1854. Additional notes on the Holconoti. Amer. J. Sci. Arts, Ser. 2, 17:365–369.

Ahlstrom, E. H., and O. P. Ball.

1957. Description of eggs and larvae of jack mackerel (*Trachurus symmetricus*) and distribution and abundance of larvae in 1950 and 1951. Fish. Bull. 56:209–245.

Ahlstrom, E. H., and D. Kramer.

1957. Sardine eggs and larvae and other fish larvae, Pacific coast, 1955. U.S. Fish Wildl. Serv., Spec. Sci. Rep. Fish. 224, 90 p.

Allen, G. H.

2001. The ragfish, *Icosteus aenigmaticus* Lockington, 1880: a synthesis of historical and recent records from the North Pacific Ocean and the Bering Sea. Mar. Fish. Rev. 63:1–31.

Allen, M. A., and T. J. Hassler.

1986. Chinook salmon. Species profiles: life histories and environmental requirements of coastal fishes and invertebrates (Pacific southwest). U.S. Dep. Inter., Fish Wildl. Serv., Biol. Rep. 82(11.49), 26 p.

Allen, M. J., and G. B. Smith.

1988. Atlas and zoogeography of common fishes in the Bering Sea and Northeastern Pacific. NOAA Tech. Rep., NMFS 66, 151 p.

Alofs, K. M.

2004. Microhabitat-scale influences of resources and refuge on habitat selection by an estuarine opportunist fish. Mar. Ecol. Prog. Ser. 271:297–306.

Alverson, D. L., and A. D. Welander.

1952. Notes on the scorpaenid fishes of Washington and adjacent areas, with a key for their identification. Copeia 1952:138–143.

Ambrose, D. A.

1996. Ophidiidae: Cusk-eels. *In* The early stages of fishes in the California Current region (H. G. Moser, ed.), p. 513–531. CALCOFI (California Cooperative Oceanic Fisheries Investigations) Atlas No. 33.

Anderson, M. E.

1977. Systematics and natural history of *Lycodapus mandibularis* in California waters. M.S. thesis, 178 p. California State Univ., Hayward.

1980. Aspects of the natural history of the midwater fish *Lycodapus mandibularis* (Zoarcidae) in Monterey Bay, California. Pac. Sci. 34:181–194.

1994. Systematics and osteology of the Zoarcidae (Teleostei: Perciformes). J. L. B. Smith Institute of Ichthyology, Ichthyol. Bull. 60:1–120.

Anderson, M. E., and G. M. Cailliet.

1975. Occurrence of the rare North Pacific frostfish, *Benthodesmus elongatus pacificus* Parin and Becker, 1970, in Monterey, California. Calif. Fish Game 61:149–153.

Anderson, R. D., and K. K. Chew.

1972. Preliminary study on the transient species of fish in Big Beef Harbor. Trans. Amer. Fish. Soc. 101:726–729.

Andriashev, A. P.

1935. New data on deep-water fishes of the Bering Sea. C. R. (Doklady) Acad. Sci. URSS 4:113-116.

Andrich, D., and G. Smaldino.

1971. Steelhead, steelheaders, steel-heading. Washington Edition. Northwest Label and Printing Co., Seattle, WA, 44 p.

Armstrong, J. L., D. A. Armstrong, and S. B. Mathews.

1995. Food habits of estuarine staghorn sculpin, *Leptocottus armatus*, with focus on consumption of juvenile Dungeness crab, *Cancer magister*. Fish. Bull. 93:456–470.

Ayres, W. O.

1854. Descriptions of new species of California fishes. The Pacific, 8 December 1854, 4:6 (also published 25 December 1854, in Proc. Calif. Acad. Nat. Sci. 1:17–18).

1855a. Description of new fishes from California. The Pacific 4(7–22):2, 24, 26.

1855b. Descriptions of new species of Californian fishes. Proc. Calif. Acad. Nat. Sci. 1:23–77.

1855c. Remarks concerning a collection of fishes made by Lieut. W. P. Trowbridge, at or near Cape Flattery, W.T. Proc. Calif. Acad. Nat. Sci. 1:78–79.

1855d. Remarks on two species of fishes previously allocated to the genus *Hemilepidotus*. Proc. Calif. Acad. Nat. Sci. 1:81–82.

1859. Descriptions of fishes. Proc. Calif. Acad. Sci. 2:25–27, 28, 31–32.

1860a. Descriptions of new species of fishes. Proc. Calif. Acad. Sci. 2:60-64.

1860b. Descriptions of fishes. Proc. Calif. Acad. Sci. 2:77–81, 81–86.

1862. Descriptions of fishes believed to be new. Proc. Calif. Acad. Sci. 2:206, 208–218.

Baduini, C. L.

1995. Feeding ecology of the basking shark (*Cetorhinus maximus*) relative to distribution and abundance of prey. M.S. thesis, 108 p. San Jose State Univ., San Jose, CA.

Bailey, R. M., and C. G. Gruchy.

1970. Occella to replace Occa for a genus of agonid fishes. J. Fish. Res. Bd. Can. 27:981–983.

Baird, R. C.

1971. The systematics, distribution, and zoogeography of the marine hatchetfishes (family Sternoptychidae). Bull. Mus. Comp. Zool. 142:1–128.

Baker, J. D., P. Moran, and R. Ladley.

2003. Nuclear DNA identification of migrating bull trout captured at the Puget Sound energy diversion dam on the White River, Washington State. Molec. Ecol. 12:557–561.

Bakkala, R. C.

1970. Synopsis of the biological data on the chum salmon, *Oncorhynchus keta* (Walbaum), 89 p. U.S. Dep. Int., Fish Wildl. Serv., Circ. 315.

Balanov, A. A.

1992. New discoveries of deep-water fishes in pelagic waters of the Bering Sea. J. Ichthyol. 32:133–137.

Balanov, A. A., E. N. Il'inskiy, and O. A. Ivanov.

1995. Rare mesopelagic fishes, Scopelosaurus harryi, Arctozenus rissoi, Magnisudis atlantica, and Tactostoma macropus in the northwest Pacific Ocean. 1. Taxonomic descriptions. J. Ichthyol. 35:88–96.

Balart, E. F., J. L. Castro-Aguirre, D. Aurioles-Gamboa, F. García-Rodriguez, and C. Villavicencio-Garayzar.

1995. Adiciones a la ictiofauna de Bahía de la Paz, Baja California Sur, México. Hidrobiologica 5:79–85.

Bali, J. B., and C. E. Bond.

1959. The bigfin eelpout, *Aprodon cortezianus* Gilbert, common in waters off Oregon. Copeia 1959:74–76.

Balon, E. K.

1995. Origin and domestication of the wild carp, *Cyprinus carpio*: from Roman gourmets to the swimming flowers. Aquaculture 129:3–48.

Barber, W. E., R. L. Smith, M. Vallarino, and R. M. Meyer. 1997. Demersal fish assemblages of the northeastern Chukchi Sea, Alaska. Fish. Bull. 95:195–209.

Barraclough, W. E.

1947. A new record of a species of agonid fish, *Occa verrucosa* (Lockington) from the west coast of Vancouver Island, British Columbia. Can. Field-Natur. 61:39.

1948. The hag-fish (*Polistotrema stouti*) in British Columbia. Fish. Res. Bd. Can., Pac. Progr. Rep. 77:57–58.

1950. An inshore record of the bathypelagic fish, *Chauliodus macouni* Bean, from British Columbia. Copeia 1950:241-242.

1954. A second inshore record of the bathypelagic viperfish *Chauliodus macouni* from British Columbia. Copeia 1954:75.

1956. The occurrence of the two-pronged hatchetfish *Argyropelecus sladeni*, in British Columbia. Copeia 1956:109-110.

1959. First record of a northern blennioid fish, *Plectobran-chus evides* Gilbert (family Stichaeidae), in British Columbia waters. J. Fish. Res. Bd. Can. 16:759–760.

Barraclough, W. E., and T. H. Butler.

1965. First record of the dusky sculpin (*Icelinus burchami*) in British Columbia waters. J. Fish. Res. Bd. Can. 22:1305–1307.

Barraclough, W. E., and D. G. Ketchen.

1963. First record of the thornback sculpin, *Paricelinus hopliticus*, Eigenmann and Eigenmann, in British Columbia waters. J. Fish. Res. Bd. Can. 20:851–852.

Barraclough, W. E., and A. E. Peden.

1977. First records of the pricklebreast poacher (*Stellerina xyosterna*), and the cutthroat poacher (*Xeneretmus leiops*) from British Columbia, with keys to the poachers (Agonidae) of the province. Syesis 9:19–23.

Barraclough, W. E., and D. G. Robinson.

1971. Anomalous occurrence of carp (*Cyprinus car-pio*) in the marine environment. J. Fish. Res. Bd. Can. 28:1345–1347.

Barraclough, W. E., and M. Waldichuk.

1954. Offshore characteristics in the deep waters of the Strait of Georgia as indicated by bathypelagic fish. J. Fish. Res. Bd. Can. 11:501–506.

Batts, B. S.

1960. Further occurrence of the California pompano, *Palometa simillima* (Ayres) in Puget Sound, Washington. Copeia 1960:146–147.

1961. Intertidal fishes as food for the common garter snake. Copeia 1961:350-351.

Baxter, C. V., C. A. Frissell, and F. R. Hauer.

1999. Geomorphology, logging roads, and the distribution of bull trout spawning in a forested river basin: implications for management and conservation. Trans. Amer. Fish. Soc. 128:854–867.

Baxter, J. S., E. B. Taylor, R. H. Devlin, J. Hagen, and J. D. McPhail.

1997. Evidence for natural hybridization between Dolly Varden (*Salvelinus malma*) and bull trout (*Salvelinus confluentus*) in a north-central British Columbia watershed. Can. J. Fish, Aquat. Sci. 54:431–29.

Bayliff, W. H.

1959. Notes on the taxonomy and distribution of certain zoarcid fishes in the northeastern Pacific. Copeia 1959:78–80.

Beamish, R. J.

1980. Adult biology of river lamprey (*Lampetra ayresi*) and Pacific lamprey (*Lampetra tridentata*) from the Pacific coast of Canada. Can. J. Fish. Aquat. Sci. 37:1906–1923.

Beamish, R. J., and C. D. Levings.

1991. Abundance and freshwater migrations of the anadromous parasitic lamprey, *Lampetra tridentata*, in a tributary of the Fraser River, British Columbia. Can. J. Fish. Aquat. Sci. 48:1250–1263.

Beamish, R. J., and C. E. M. Neville.

1995. Pacific salmon and Pacific herring mortalities in the Fraser River plume caused by river lamprey (*Lampetra ayresi*). Can. J. Fish. Aquat. Sci. 52:644–650.

Beamish, R. J., and J. H. Youson.

1987. Life history and abundance of young adult *Lampetra ayresi* in the Fraser River and their possible impact on salmon and herring stocks in the Strait of Georgia. Can. J. Fish. Aquat Sci. 44:525–537.

Bean, B. A.

1899. Notes on the capture of rare fishes. Proc. U.S. Nat. Mus. 21:639-640.

Bean, B. A., and A. C. Weed.

1920. Notes on a collection of fishes from Vancouver Island, B. C. Trans. Royal Soc. Can., Ser. 3, 13:69–83.

Bean, T. H.

1881a. Description of new species of fishes (*Uranidea marginata*, *Potamocottus bendirei*) and of *Myctophum crenulare* J. and G. Proc. U.S. Nat. Mus. 4:26–69.

1881b. Description of new fishes from Alaska and Siberia. Proc. U.S. Nat. Mus. 4:144–159.

1882a. A preliminary catalogue of the fishes of Alaskan and adjacent waters. Proc. U.S. Nat. Mus. 4:239–272.

1882b. Notes on a collection of fishes made in 1882 and 1883 by Captain Henry E. Nichols, U. S. N., in British Columbia and southern Alaska, with descriptions of a new species and a new genus (*Delolepis*). Proc. U.S. Nat. Mus. 4:463–474.

1883. Notes on fishes collected by Capt. Chas. Bendire, U.S.A., in Washington Territory and Oregon, May to October, 1881. Proc. U.S. Nat. Mus. 5:89–93.

1884a. Notes on a collection of fishes made in 1882 and 1883 by Capt. Henry E. Nichols, U.S.N., in Alaska and British Columbia, with a description of a new genus and species, *Prionistius macellus*. Proc. U.S. Nat. Mus. 6:353–361.

1884b. Notes on some fishes collected by James G. Swan in Washington Territory, including a new species of *Macrurus*. Proc. U.S. Nat. Mus. 6:362–364.

1888. Description of a new genus and species of fish, *Acrotus willoughbyi*, from Washington Territory. Proc. U.S. Nat. Mus. 10:631–632.

1890a. Scientific results of explorations by the U.S. Fish Commission steamer *Albatross*. No. VIII. Description of a new cottoid fish from British Columbia. Proc. U.S. Nat. Mus. 12:641–642.

1890b. Scientific results of explorations by the U.S. Fish Commission steamer *Albatross*. No. XI. New fishes collected off the coast of Alaska and the adjacent region southward. Proc. U.S. Nat. Mus. 13:37–45.

Becker, V. E.

1983. Myctophid fishes of the world oceans. Nauka, Moscow [In Russian], 248 p.

Beckmann, A. T., D. R. Gunderson, B. S. Miller, R. M. Buckley, and B. Goetz.

1998. Reproductive biology, growth, and natural mortality of Puget Sound rockfish, *Sebastes emphaeus* (Starks, 1911). Fish. Bull. 96:352–356.

Bedford, D. W.

1992. Thresher shark. *In* California's living marine resources and their utilization (W. S. Leet, C. M. Dewees, and C. W. Haugen, eds.), p. 49–51. Sea Grant Extension Publ., Davis, CA.

Begle, D. P.

1989. Phylogenetic analysis of the cottid genus *Artedius* (Teleostei: Scorpaeniformes). Copeia 1989:642–652.

Behnke, R. J.

1992. Native trout of western North America. Amer. Fish. Soc. Monogr. 6, 275 p

2002. Trout and salmon of North America. The Free Press, New York, NY, 359 p.

Bell, E., S. M. Albers, J. M. Krug, and R. Dagit.

2011. Juvenile growth in a population of Southern California steelhead (Oncorhynchus mykiss). Calif. Fish Game 97:25–35.

Bell, F. H., and J. L. Kask.

1936. Lampris regius (Bonnaterre), the opah or moonfish from the North Pacific. Copeia 1936:54–56.

Bell, M. A., and S. A. Foster.

1994. The evolutionary biology of the threespine stickle-back. Oxford Univ. Press, Oxford, England, 555 p.

Benson, R. L., S. Turo, and B. W. J. McCovey.

2007. Migration and movement patterns of green sturgeon (*Acipenser medirostris*) in the Klamath and Trinity rivers, California, USA. Environ. Biol. Fish. 79:269–279.

Bigelow, H. B., and W. C. Schroeder.

1944. New sharks from the western North Atlantic. Proc. New Engl. Zool. Club 23:21–36.

1948. Sharks. *In* Fishes of the Western North Atlantic (J. Tee-Van, C. M. Breder, S. F. Hildebrand, A. E. Parr, and W. C. Schroeder, eds.), Memoir 1, Pt. 1, p. 59–546. Sears Foundation for Marine Research, Yale University, New Haven, CT.

Bilecenoglu, M., M. Kaya, and E. Irmak.

2006. First records of the slender snipe eel, *Nemichthys scolopaceus* (Nemichthyidae), and the robust cusk-eel, *Benthocometes robustus* (Ophidiidae), from the Aegean Sea. Acta Ichthyol. Piscat. 36:85–88.

Bolin, R. L.

1936. A revision of the genus *Icelinus* Jordan. Copeia 1936:151-159.

1937. Notes on California fishes. Copeia 1937:63-64.

1939. A review of the myctophid fishes of the Pacific coast of the United States and of Lower California. Stanf. Ichthyol. Bull. 1(4):89–156.

1944. A review of the marine cottid fishes of California. Stanf. Ichthyol. Bull. 3:1–135.

Bonaparte, C. L.

1840. Iconografia della fauna Italica per le quattro classi degli animali vertebrati. Vol. 3, Pesci, Roma, fasc. 27–29, puntata 136–154.

Bond, C. E.

1959. Records of agonid fishes from Oregon. Oreg. Fish. Comm. Res. Briefs 7:79–80.

1963. Distribution and ecology of the freshwater sculpins, genus *Cottus*, in Oregon. Ph.D. diss., 185 p. Univ. Michigan, Ann Arbor, MI.

Bond, C. E., T. T. Kan, and K. W. Myers.

1983. Notes on the marine life of the river lamprey, *Lampetra ayresi*, in Yaquina Bay, Oregon, U.S.A., and Columbia River estuary. Fish. Bull. 81:165–167.

Bonham, K., and P. R. Olson.

1956. The white sea bass, *Cynoscion nobilis*, in Puget Sound. Copeia 1956:64–65.

Bonnaterre, P.-J.

1788. Tableau encyclopédique et méthodique des trois règnes de la nature. Ichthyologie. Panckoucke, Paris, France, 215 p.

Borodulina, O. D.

1968. Taxonomy and distribution of the genus *Leuroglossus* (Bathylagidae, Pisces). Prob. Ichthyol. 8:1–10.

Bradburn, M. J., A. A. Keller, and B. H. Horness.

2011. The 2003 to 2008 U.S. West Coast bottom trawl surveys of groundfish resources off Washington, Oregon, and California: Estimates of distribution, abundance, length, and age composition. NOAA Tech. Memo. NMFS-NWFSC-114, 323 p.

Bray, R. N., and M. Hixson.

1978. Night shocker: predatory behavior of the Pacific electric ray (*Torpedo californica*). Science 200:333–334.

Brevoort, J. C.

1856. Notes on some figures of Japanese fish taken from recent specimens by the artists of the U.S. Japan Expedition. *In* Narrative of the expedition of an American squadron to the China Seas and Japan, performed in the years 1852, 1853, and 1854 under the command of Commodore M. C. Perry, United States Navy, by order of the Government of the United States (M. C. Perry, ed.), vol. 2, p. 253–288, pls. 3–12. U.S. Senate Ex. Doc. No. 79, 33rd Congress, 2nd Session, Beverley Tucker, Washington, D.C.

Brock, V. E.

1943. A northern record of *Aprodon cortezianus* Gilbert. Copeia 1943:186.

Brodeur, R. D.

1988. Zoogeography and trophic ecology of the dominant epipelagic fishes in the northern North Pacific. Bull. Ocean Res. Inst., Univ. Tokyo, 26:1–27.

Brodeur, R. D., and W. C. Rugen.

1994. Diel vertical distribution of ichthyoplankton in the northern Gulf of Alaska. Fish. Bull. 92:223–235.

Brodeur, R. D., M. T. Wilson, G. E. Walters, and I. V. Melnikov.

1999. Forage fishes in the Bering Sea: distributions, species associations, and biomass trends. *In* Dynamics of the Bering Sea (T. R. Loughlin and K. Ohtani, eds.), p. 509–536. Univ. Alaska Sea Grant, AK-SG-99-03, Fairbanks.

Brown, E. D.

2002. Life history, distribution, and size structure of Pacific capelin in Prince William Sound and the northern Gulf of Alaska. ICES J. Mar. Sci. 59:983–996.

Brown, L. G.

1992. The zoogeography and life history of Washington's native charr: Dolly Varden *Salvelinus malma* (Walbaum) and bull trout *Salvelinus confluentus* (Suckley). Wash. Dep. Wildl., Rep. 94-04, 47 p.

Brünnich, M. T.

1788. Om en ny fiskart, den draabeplettede pladefish, fanget ved Helsingör i Nordsöen 1786. Kongel. Danske Vidensk. Selsk. Skri., Nye Samling af det 3:398–407.

Buckley, R. M., and F. Haw.

1978. Enhancement of Puget Sound populations of resident coho salmon, *Oncorhynchus kisutch* (Walbaum). *In* Proceedings of the Northeast Pacific chinook and coho salmon workshop, March 1978, Vancouver, B.C., p. 93–103. Fish. Mar. Serv. Can., Vancouver, Canada.

Bueckert, D.

2007. Basking shark is disappearing: eradication of Canada's biggest fish started decades ago to save the fishing industry. Globe and Mail, 1 May 2007. [Available at http://www.theglobeandmail.com/technology/science/basking-shark-is-disappearing/article1074163/, accessed March 2015.]

Buonaccorsi, V. P., C. Kimbrell, E. Lynn, and R. Vetter.

2005. Limited realized dispersal and introgressive hybridization influence genetic structure and conservation strategies for brown rockfish, *Sebastes auriculatus*. Conserv. Genet. 6:697–713.

Burgner, R. L.

1991. Life history of sockeye salmon (*Oncorhynchus nerka*). *In* Pacific salmon life histories (C. Groot and L. Margolis, eds.), p. 1–117. Univ. British Columbia Press, Vancouver, Canada.

Burke, C. V.

1930. Revision of the fishes of the family Liparidae. Bull. U.S. Nat. Mus. 150, 204 p.

Burridge, C. P.

2002. Antitropicality of Pacific fishes: molecular insights. Environ. Biol. Fish. 65:151–164.

Busby, M. S., and D. A. Ambrose.

1993. Development of larval and early juvenile pygmy poacher, *Odontopyxis trispinosa*, and blacktip poacher, *Xeneretmus latifrons* (Scorpaeniformes: Agonidae). Fish. Bull. 91:397–413.

Busby, P. J., T. C. Wainwright, and G. J. Bryant.

1996. Status review of west coast steelhead from Washington, Oregon, and California. NOAA Tech. Memo. NMFS-NWFSC-27, 261 p.

Bussing, W. A., and M. I. López.

1994. Demersal and pelagic inshore fishes of the Pacific coast of lower Central America: an illustrated guide. Rev. Biol. Trop. Spec. Publ., 164 p

Cailliet, G. M.

1992. Demography of the central California population of the leopard shark (*Triakis semifasciata*). Aust. J. Mar. Freshwater Res. 43:183–193.

Cailliet, G. M., and D. W. Bedford.

1983. The biology of three pelagic sharks from California waters and their emerging fisheries: a review. CalCOFI Rep. 24:57–69.

Cailliet, G. M., H. F. Mollet, G. G. Pittenger, D. Bedford, and L. I. Natanson.

1992. Growth and demography of the Pacific angel shark (*Squatina californica*), based on tag returns off California. Aust. J. Mar. Freshwater Res. 43:1313–1330.

Carl, G. C., and G. V. Wilby.

1945. Some marine fish records for British Columbia. Can. Field-Nat. 59:28–30.

Carl, G. C., W. A. Clemens, and C. C. Lindsey.

1959. The freshwater fishes of British Columbia, third edition, revised. British Columbia Provincial Museum, Handbook 5, 192 p.

1967. The freshwater fishes of British Columbia, fourth edition. British Columbia Provincial Museum, Handbook 5, 192 p.

Carlton, J. T.

1985. Transoceanic and interoceanic dispersal of coastal marine organisms: the biology of ballast water. Oceanogr. Mar. Biol. Ann. Rev. 23:313–371.

Carr, S. M., and H. D. Marshall.

2008. Intraspecific phylogeographic genomics from multiple complete mtDNA genomes in Atlantic Cod (*Gadus morhua*): origins of the "Codmother," trans-Atlantic vicariance, and mid-glacial population expansion. Genetics 180:381–389.

Carscadden, J., B. Nakashima, and D. S. Miller.

1994. An evaluation of trends in abundance of capelin (*Mallotus villosus*) from acoustics, aerial surveys and catch rates in NAFO division 3L, 1982–89. J. Northw. Atlan. Fish. Sci. 17:45–57.

Cartamil, D., and C. G. Lowe.

2004. Diel movement patterns of ocean sunfish *Mola mola* off Southern California. Mar. Ecol. Prog. Ser. 266:245–253.

Carter, W. R.

1965. Racial variation of the arrow goby, *Clevelandia ios* (Jordan and Gilbert) 1882 in Puget Sound and on the coast of Washington State. M.S. thesis, 91 p. Univ. Washington, Seattle.

Castro, J. I.

1983. The sharks of North American waters, 180 p. Texas A & M Univ. Press, College Station, TX.

Cavender, T. M.

1978. Taxonomy and distribution of the bull trout, *Salvelinus confluentus* (Suckley), from the American Northwest. Calif. Fish Game 64:139–174.

Chapman, W. M.

1939. Eleven new species and three new genera of oceanic fishes collected by the International Fisheries Commission from the northeastern Pacific Ocean. Proc. U.S. Nat. Mus. 86:501–542.

1940. Oceanic fishes from the northeast Pacific Ocean. Occ. Pap. B.C. Prov. Mus. 2:1–40.

1944. A new name for Myctophum oculeum Chapman. Copeia 1944:54–55.

Chapman, W. M., and A. C. DeLacy.

1933. Notes on the fishes of the state of Washington. Copeia 1933:102–103.

Cheek, R. P.

1968. The American shad, 13 p. U.S. Fish Wildlife Serv., Bur. Comm. Fish., Fishery Leaflet 614.

Chernova, N. V., D. L. Stein, and A. P. Andriashev.

2004. Family Liparidae Scopoli 1777—snailfishes. Calif. Acad. Sci., Annot. Checkl. Fishes 31:1–72.

Chigbu, P., and T. H. Sibley.

1994. Relationship between abundance, growth, fecundity, and egg size in a land-locked population of longfin smelt (*Spirinchus thaleichthys*). J. Fish Biol. 45:1–15.

1998. Feeding ecology of longfin smelt (*Spirinchus thaleichthys* Ayres) in Lake Washington. Fish. Res. 38:109–119.

Clark, F. N.

1935. A summary of the life history of the California sardine and its influence on the fishery. Calif. Fish Game 21:109.

Clemens, H. B., and J. C. Nowell.

1963. Fishes collected in the Eastern Pacific during tuna cruises, 1952 through 1959. Calif. Fish Game 49:240–264.

Clemens, W. A., and G. V. Wilby.

1946. Fishes of the Pacific coast of Canada, 443 p. Bull. Fish. Res. Bd. Can. 68 [revised edition 1949].

1961. Fishes of the Pacific coast of Canada, second edition, 443 p. Bull. Fish. Res. Bd. Can. 68.

Coad, B. W.

1981. A bibliography of the sticklebacks (Gasterosteidae: Osteichthyes), 142 p. Syllogeus 35.

1995. Encyclopedia of Canadian fishes, viii + 928 p. Canadian Museum of Nature, Ottawa, and Canadian Sportfishing Productions, Waterdown, Ontario, Canada.

Coffie, P. A.

1998. Status of the spinynose sculpin, *Asemichthys taylori*, in Canada, Can. Field-Nat. 112:130–132.

Cohen, D. M., T. Inada, T. Iwamoto, and N. Scialabba.

1990. Gadiform fishes of the world (Order Gadiformes): an annotated and illustrated catalogue of cods, hakes, grenadiers, and other gadiform fishes known to date. FAO Species Catalogue 10, FAO, Rome, Italy, 442 p.

Cole, K. S.

1984. Social spacing in the temperate marine goby *Coryphopterus nicholsi*. Mar. Biol. 80:307–314.

Collard, S. N.

1970. Forage of some eastern Pacific midwater fishes. Copeia 1970:348–354.

Collett, R.

1879. On a new fish of the genus *Lycodes* from the Pacific. Proc. Zool. Soc. Lond. 1879:381–382.

Collette, B. B., and C. E. Nauen.

1983. Scombrids of the world: an annotated and illustrated catalogue of tunas, mackerels, bonitos, and related species known to date, FAO Fisheries Synopsis 125(2), 137 p.

Collins, J. W.

1892. Report on the fisheries of the Pacific coast of the United States. Rep. U.S. Fish Comm. 16:3–269.

Colway, C., and D. E. Stevenson.

2007. Confirmed records of two green sturgeons from the Bering Sea and Gulf of Alaska. Northw. Natur. 88:188–192.

Compagno, L. J. V.

1984. Sharks of the world: an annotated and illustrated catalogue of shark species known to date, Part 1, Hexanchiformes to Lamniformes, 250 p.; Part 2, Carcharhiniformes, 405 p. FAO Species Catalogue 4, FAO, Rome, Italy.

2001. Sharks of the world. An annotated and illustrated catalogue of shark species known to date. Volume 2. Bullhead, mackerel, and carpet sharks (Heterodontiformes, Lamniformes and Orectolobiformes). FAO Species Catalogue for Fishery Purposes 1(2), FAO, Rome, Italy, 269 p.

Cope, E. D.

1873. A contribution to the ichthyology of Alaska. Proc. Amer. Philos. Soc. 13:24–32.

Coulson, M. W., H. D. Marshall, P. Pepin, and S. M. Carr.

2006. Mitochondrial genomics of gadine fishes: implications for taxonomy and biogeographic origins from whole-genome data sets. Genome 49:1115–1130.

Cowan, I. M.

1938. Some fish records from the coast of British Columbia. Copeia 1938:97.

Craig, P., and L. Haldorson.

1986. Pacific salmon in the North American Arctic. Arctic 39:2-7.

Cramer, F.

1895. On the cranial characters of the genus *Sebastodes*. Proc. Calif. Acad. Sci., Ser. 2, 5:573–610.

Crawford, D. R.

1925. Another record of Alepisaurus. Copeia 147:73-75.

1927a. Extension of the range of *Cottus aleuticus*. Copeia 160:177–178.

1927b. Records of rare fishes from the North Pacific during 1925. Copeia 160:182–184.

Creaser, C. W., and C. L. Hubbs.

1922. A revision of the Holarctic lampreys, 14 p. Occ. Pap. Mus. Zool., Univ. Mich., 120.

Cross, J. N.

1981. Structure of a rocky intertidal fish assemblage. Ph.D. diss., 259 p. Univ. Washington, Seattle.

Csepp, D. J., and B. L. Wing.

2000. Northern range extensions and habitat observations for blackeye goby *Rhinogobiops nicholsii* and kelp perch *Brachyistius frenatus* in southeastern Alaska. Alaska Fish. Res. Bull. 6:78–84.

Cuvier, G.

1829. Le règne animal, distribué d'après son organisation, pour servir de base à l'histoire naturelle des animaux et d'introduction à l'anatomie comparée, nouvelle édition, Poissons, vol. 2, xv + 406. Deterville, Paris, France.

1832. Des Scombéroïdes. *In* Histoire naturelle des poissons (G. Cuvier and A. Valenciennes), vol. 8, p. 163. Levrault, Paris and Strasbourg, France.

Dawson, C. E.

1985. Indo-Pacific pipefishes (Red Sea to the Americas), vi + 230 p. Gulf Coast Research Laboratory, Ocean Springs, MS.

Day, D. S.

1967. Distribution of benthic fishes on the continental shelf and slope of the Oregon coast. M.S. thesis, 69 p. Oregon State Univ., Corvallis.

DeLacy, A. C., and W. M. Chapman.

1935. Notes on some elasmobranchs of Puget Sound, with descriptions of their egg cases. Copeia 1935:63–67.

DeLacy, A. C., B. S. Miller, and S. F. Borton.

1972. Checklist of Puget Sound fishes, 43 p. Washington Sea Grant Program, WSG 72-3, Seattle.

DeMartini, E. E.

1991. Annual variations in fecundity, egg size, and the gonadal and somatic conditions of queenfish *Seriphus politus* (Sciaenidae). Fish. Bull. 89:9–18.

Didier, D. A., and L. J. Rosenberger.

2002. The spotted ratfish, *Hydrolagus colliei*: notes on its biology with a redescription of the species (Holocephali: Chimaeridae). Calif. Fish Game 88:112–125.

Dinnel, P. A., and C. W. Rogers.

1986. Northern range extension for California tonguefish, *Symphurus atricauda*, to Washington State. Calif. Fish Game 72:119–121.

Dodson, J. J., W. C. Leggett, and R. A. Jones.

1972. The behavior of adult American shad (*Alosa sapidissima*) during migration from salt to fresh water as observed by ultrasound tracking techniques. J. Fish. Res. Bd. Can. 29:1445–1449.

Doyle, M. J., M. S. Busby, J. T. Duffy-Anderson, S. J. Picquelle, and A. C. Matarese.

2002. Early life history of capelin (*Mallotus villosus*) in the northeastern Gulf of Alaska: a historical perspective based on larval collections, October 1977–March 1979. ICES J. Mar. Sci. 59:997–1005.

Dryfoos, R. L.

1961. Four range extensions of fishes from the northeastern Pacific. Copeia 1961:476–477.

1965. The life history and ecology of the longfin smelt in Lake Washington. Ph.D. diss., 229 p. Univ. Washington, Seattle.

Dunn, J. R.

1983. Development and distribution of the young of northern smoothtongue, *Leuroglossus schmidti* (Bathylagidae), in the Northeast Pacific, with comments on the systematics of the genus *Leuroglossus* Gilbert. Fish. Bull. 81:23–40.

Dymond, J. R.

1928. Another prowfish (*Zaprora silenus*) record. Copeia 169:88-89.

Ebert, D. A.

1986a. Biological aspects of the sixgill shark, *Hexanchus griseus*. Copeia 1986:131–135.

1986b. Aspects on the biology of hexanchoid sharks along the California coast. *In* Indo-Pacific fish biology: proceedings of the second international conference on Indo-Pacific fishes (T. Uyeno, R. Arai, T. Taniuchi, and K. Matsuura, eds.), p. 437–449. Ichthyology Society of Japan, Tokyo.

1989. Life history of the sevengill shark, *Notorynchus ce*pedianus Péron 1807, in two northern California bays. Calif. Fish Game 75:102–112.

1990. The taxonomy, biogeography, and biology of cow and frilled sharks (Chondrichthyes: Hexanchiformes). Ph.D. diss., 308 p. Rhodes Univ., Grahamstown, South Africa.

1992. Other mackerel sharks. *In* California's living marine resources and their utilization (W. S. Leet, C. M. Dewees, and C. W. Haugen, eds.), p. 55–56. Sea Grant Extension Publ., Davis, CA.

2003. Sharks, rays, and chimaeras of California. Univ. Calif. Press, Berkeley, 284 p

Ebert, D. A., L. J. V. Compagno, and L. J. Natanson.

1987. Biological notes on the Pacific sleeper shark, *Somniosus pacificus* (Chondrichthyes: Squalidae). Calif. Fish Game 73:117–123.

Ebert, D. A., W. T. White, K. J. Goldman, L. J. V. Compagno, T. S. Daly-Engel, and R. D. Ward.

2010. Resurrection and redescription of *Squalus suckleyi* (Girard, 1854) from the North Pacific, with comments on the *Squalus acanthias* subgroup (Squaliformes: Squalidae). Zootaxa 2612:22–40.

Eigenmann, C. H., and C. H. Beeson.

1895. A revision of the fishes of the subfamily Sebastinae of the Pacific Coast of America. Proc. U.S. Nat. Mus. 17:375–407.

Eigenmann, C. H., and R. S. Eigenmann.

1889. Notes from the San Diego Biological Laboratory. The fishes of Cortez Banks. West Amer. Sci. 6:123–132.

1890. Additions to the fauna of San Diego. Proc. Calif. Acad. Sci., Ser. 2, 3:1–24.

1892. A catalogue of the fishes of the Pacific coast of America, north of Cerros Island. Ann. N. Y. Acad. Sci. 6:349–358.

Eigenmann, C. H., and A. B. Ulrey.

1894. A review of the Embiotocidae. *In* On the viviparous fishes of the Pacific Coast of North America (C. H. Eigenmann, ed.), p. 382–400. Bull. U.S. Fish Comm. 12.

Eitner, B. J.

1995. Systematics of the genus *Alopias* (Lamniformes: Alopiidae), with evidence for the existence of an unrecognized species. Copeia 1995:562–571.

Emmett, R. L., S. L. Stone, S. A. Hinton, and M. E. Monaco.

1991. Distribution and abundance of fishes and invertebrates in west coast estuaries, Volume II: Species life history summaries. ELMR Rep. No. 8, NOAA/NOS SEA Division, Rockville, MD, 329 p.

Erickson, D. L., and J. E. Hightower.

2007. Oceanic distribution and behavior of green sturgeon (*Acipenser medirostris*). *In* Anadromous sturgeons: habitats, threats, and management (J. Munro, J. E. Hightower, K. McKown, K. J. Sulak, A. W. Kahnle, and F. Caron, eds.), p. 197–211. Amer. Fish. Soc., Symp. 56, Bethesda, MD.

Eschmeyer, W. N. (ed.).

2013. Catalog of fishes: genera, species, references. Calif. Acad. Sci., San Francisco. [Available at http://researcharchive.calacademy.org/research/ichthyology/catalog/fish-catmain.asp, accessed October 2014.]

Eschmeyer, W. N., and E. S. Herald.

1983. A field guide to Pacific Coast fishes of North America from the Gulf of Alaska to Baja California. Peterson Field Guide Series, Houghton Mifflin Co., Boston, MA, 336 p.

Essington, T. E., K. Dodd, and T. P. Quinn.

2013. Shifts in the estuarine demersal fish community after a fishery closure in Puget Sound, Washington. Fish. Bull. 111:205–217.

Evermann, B. W., and E. L. Goldsborough.

1907. The fishes of Alaska. Bull. Bur. Fish. 26:219-360.

Fannin, J.

1898. List of fish in B. C. Museum. *In* A preliminary catalogue of the collections of natural history and ethnology in the Provincial Museum, Victoria, British Columbia (R. Wolfenden, ed.), p. 59–63. Victoria, BC, Canada.

Farrer, D. A.

2009. Northern range extension of the leopard shark, *Triakis semifasciata*. Calif. Fish Game 95:62–64.

Feeney, R., R. Lea, S. Dyer, and S. Gietler.

2007. First record of the wolf-eel, *Anarrhichthys ocellatus* (Pisces: Anarhichadidae), from Baja California, Mexico. Calif. Fish Game Sci. J. 93:52–55.

Fisk, M.

1913. A review of the fishes of the genus *Osmerus* of the California coast. Proc. U.S. Nat. Mus. 46:291–297.

Fitch, J. E.

1964. The ribbonfishes (family Trachipteridae) of the eastern Pacific Ocean, with a description of a new species. Calif. Fish Game 50:228–240.

1966. The poacher *Asterotheca infraspinata* (Gilbert) added to California's marine fauna, and a key to California Agonidae. Calif. Fish Game 52:121–124.

1973. The taxonomic status of genus *Asterotheca* and clarification of the distribution of *Bathyagonus pentacanthus* (Pisces: Agonidae). Copeia 1973:815–817.

- Fitch, J. E., and R. J. Lavenberg.
 - 1968. Deep-water teleostean fishes of California. California Natural History Guides 25, Univ. Calif. Press, Berkeley, 155 p.
 - 1971. Marine food and game fishes of California. California Natural History Guides 28, Univ. Calif. Press, Berkeley, 179 p.
 - 1975. Tidepool and nearshore fishes of California, California Natural History Guides 38, Univ. Calif. Press, Berkeley, 156 p.
- Forrester, C. R., A. E. Peden, and R. M. Wilson.
 - 1972. First records of the striped bass, *Morone saxatilis* (Walbaum) in British Columbia waters. J. Fish. Res. Bd. Can. 29:337–339.
- Foster, S. A., K. A. Shaw, K. L. Robert, and J. A. Baker.
 - 2008. Benthic, limnetic, and oceanic threespine stick-leback: profiles of reproductive behavior. Behaviour 145:485–508.
- Fouts, W. R., and D. R. Nelson.
 - 1999. Prey capture by the Pacific angel shark, *Squatina californica*: visually mediated strikes and ambush-site characteristics. Copeia 1999:304–312.
- Fowler, H. W.
 - 1923. Records of west coast fishes. Proc. Acad. Nat. Sci. Philad. 75:279-283.
- Frable, B. W., D. W. Wagman, T. N. Frierson, A. Aguilar, and B. L. Sidlauskas.
 - 2015. A new species of *Sebastes* (Scorpaeniformes: Sebastidae) from the northeastern Pacific, with a redescription of the blue rockfish, *S. mystinus* (Jordan and Gilbert, 1881). Fish. Bull. 113:355–377.
- Freeman, H. W.
 - 1951. Contribution to the evolution and classification of the fishes of the family Agonidae. Ph.D. diss., 288 p. Stanford Univ., Stanford, CA.
- Fries, B. F.
 - 1838. Ichthyologiska bidrag till Skandinaviens fauna. Kongl. Vetensk. Akad. Handl., Stockholm, 1837:23–58.
- Fritzsche, R. A.
 - 1980. Revision of the eastern Pacific Syngnathidae (Pisces: Syngnathiformes), including both recent and fossil forms. Proc. Calif. Acad. Sci. 42:181–227.
- Fritzsche, R. A., and J. W. Cavanagh.
 - 1995. A guide to the fishes of Humboldt Bay. Humboldt State Univ. Press, Arcata, CA, 72 p.
- Fulton, J. D., and R. J. LeBrasseur.
 - 1985. Interannual shifting of the Subarctic boundary and some of the biotic effects on juvenile salmonids. *In* El Niño north: Niño effects in the eastern Subarctic Pacific Ocean (W. S. Wooster and D. L. Fluharty, eds.), p. 237–252. Washington Sea Grant Program, Univ. Washington, Seattle.
- Garman, S.
 - 1899. Reports on an exploration off the west coasts of Mexico, Central and South America, and off the Galapagos Islands in charge of Alexander Agassiz, by the U.S. Fish Commission steamer "Albatross" during 1891, Lieut. Commander Z. L. Tanner, U.S.N., commanding. XXVI. The fishes. Mem. Mus. Comp. Zool. 24:1–431.
 - 1908. New Plagiostomia and Chismopnea. Bull. Mus. Comp. Zool. 51:249–256.

- 1913. The Plagiostomia (sharks, skates, and rays). Mem. Mus. Comp. Zool. 36, 515 p.
- Garrett, D. L., T. W. Pietsch, F. M. Utter, and L. Hauser.
 - 2007. The hybrid sole, *Inopsetta ischyra* (Teleostei: Pleuronectiformes: Pleuronectidae): hybrid or biological species? Trans. Amer. Fish. Soc. 136:460–468.
- Gaydos, J. K., and N. A. Brown.
 - 2009. Species of concern within the Salish Sea ecosystem: Changes from 2002 to 2008. *In* Proceedings of the 2009 Puget Sound–Georgia Basin ecosystem conference, Seattle, Washington, 8–11 February 2009, p. 1–10. Environment Canada and the Puget Sound Partnership, Univ. .Washington, Seattle.
- Gaydos, J. K., and S. F. Pearson.
 - 2011. Birds and mammals that depend on the Salish Sea: a compilation. Northw. Nat. 92:79–89.
- Gibbons, W. P.
 - 1854a. Description of four new species of viviparous fish, read before the California Academy of Natural Sciences, Monday, 15 May 1854. Daily Placer Times and Transcript, Wednesday, 18 May 1854, p. 2, col. 3. (Also published in Proc. Acad. Nat. Sci. Philad. 7:105–106.)
 - 1854b. Description of new species of viviparous marine and fresh-water fishes, from the bay of San Francisco, and from the river and lagoons of the Sacramento. Proc. Acad. Nat. Sci. Philad. 7:122–126.
- Gilbert, C. H.
 - 1889. Description of a new species of *Bathymaster* (*B. jordani*), from Puget Sound and Alaska. Proc. U.S. Nat. Mus. 11:554.
 - 1890. A preliminary report on the fishes collected by the steamer *Albatross* on the Pacific Coast of North America during the year 1889, with descriptions of twelve new genera and ninety-two new species. Proc. U.S. Nat. Mus. 13:49–126.
 - 1892. Descriptions of thirty-four new species of fishes collected in 1888 and 1889, principally among the Santa Barbara Islands and in the Gulf of California. Proc. U.S. Nat. Mus. 14:539–566.
 - 1896a. Report on the fishes collected in Bering Sea and the North Pacific Ocean during the summer of 1890. Rep. U.S. Comm. Fish and Fish. 19:393–460.
 - 1896b. Report upon the fishes collected by the steamer *Albatross* off the coast of California, between Point Conception and Point Arena, in March and April, 1890. Rep. U.S. Comm. Fish and Fish. 19:461–473.
 - 1896c. Fishes collected by the steamer *Albatross* on the coasts of Alaska and Washington during the summer of 1891. Rep. U.S. Comm. Fish. 19:474–476.
 - 1897. Descriptions of twenty-two new species of fishes collected by the steamer *Albatross*, of the United States Fish Commission. Proc. U.S. Nat. Mus. 19:437–457.
 - 1904. Notes on fishes from the Pacific Coast of North America. Proc. Calif. Acad. Sci., Ser. 3, 3:255–271.
 - 1912. A new genus and species of cottoid fish from Departure Bay, Vancouver Island. Contrib. Can. Biol. 1906–1910:215–216.
 - 1915. Fishes collected by the United States fisheries steamer *Albatross* in southern California in 1904. Proc. U.S. Nat. Mus. 48:305–380.

1917. On the occurrence of *Benthodesmus atlanticus* Goode and Bean on the coast of British Columbia. Smithson. Misc. Coll. 66:1–2.

Gilbert, C. H., and C. V. Burke.

1912. Fishes from Bering Sea and Kamchatka. Bull. U.S. Nat. Mus. 30:31–96.

Gilbert, C. H., and J. C. Thompson.

1905. Notes on the fishes of Puget Sound. Proc. U.S. Nat. Mus. 28:973–987.

Gilbert, C. R., and J. D. Williams.

2002. National Audubon Society field guide to fishes, revised edition. Alfred A. Knopf, New York, NY, 607 p.

Gill, T. N.

1861a. On a new type of aulostomatoids, found in Washington Territory. Proc. Acad. Nat. Sci. Philad. 13:168–170.

1861b. On the genus *Podothecus*. Proc. Acad. Nat. Sci. Philad. 13:258–261.

1861c. Description of a new generic type of blennoids. Proc. Acad. Nat. Sci. Philad. 13:261-263.

1862a. Descriptions of new species of Alepidosauroidae. Proc. Acad. Nat. Sci. Philad. 14:127–132.

1862b. Notice of a collection of the fishes of California presented to the Smithsonian Institution by Mr. Samuel Hubbard. Proc. Acad. Nat. Sci. Philad. 14:274–282.

1863. On the classification of the families and genera of the Squali of California. Proc. Acad. Nat. Sci. Philad. 14:483–501.

1864a. Critical remarks on the genera Sebastes and Sebastodes of Ayres. Proc. Acad. Nat. Sci. Philad. 16:145–147.

1864b. Second contribution to the selachology of California. Proc. Acad. Nat. Sci. Philad. 16:147–151.

1911. Notes on the structure and habits of the wolffishes. Proc. U.S. Nat. Mus. 39:157–187.

Gill, T. N., and C. H. Townsend.

1897. Diagnoses of new species of fishes found in Bering Sea. Proc. Biol. Soc. Wash. 11:231–234.

Ginn, T. C., and C. E. Bond.

1973. Occurrence of the cutfin poacher, *Xeneretmus leiops*, on the continental shelf off the Columbia River mouth. Copeia 1973:814–815.

Girard, C. F.

1854a. Descriptions of new fishes, collected by Dr. A. L. Heermann, naturalist attached to the survey of the Pacific Railroad Route, under Lieut. R. S. Williamson, U.S.A. Proc. Acad. Nat. Sci. Philad. 7:129–140.

1854b. Enumeration of the species of marine fishes, collected at San Francisco, California, by Dr. C. B. R. Kennerly, naturalist attached to the survey of the Pacific railroad route, under Lieut. A. W. Whipple. Proc. Acad. Nat. Sci. Philad. 7:141–142.

1854c. Observations upon a collection of fishes made on the Pacific coast of the United States, by Lieut. W. P. Trowbridge, U.S.A., for the museum of the Smithsonian Institution. Proc. Acad. Nat. Sci. Philad. 7:142–156.

1855a. Characteristics of some cartilaginous fishes of the Pacific coast of North America. Proc. Acad. Nat. Sci. Philad. 7:196–197.

1855b. Notice upon the viviparous fishes inhabiting the Pacific Coast of North America, with an enumeration of the species observed. Proc. Acad. Nat. Sci. Philad. 7:318–323.

1856. Contributions to the ichthyology of the western coast of the United States, from specimens in the Museum of the Smithsonian Institution. Proc. Acad. Nat. Sci. Philad. 8:131–137.

1857. A list of the fishes collected in California, by Mr. E. Samuels, with descriptions of the new species. Bost. J. Nat. Hist. 6:533–544.

1858a. Notice upon new genera and new species of marine and fresh-water fishes from western North America. Proc. Acad. Nat. Sci. Philad. 9:200–202.

1858b. Fishes. *In* Reports of explorations and surveys, to ascertain the most practicable and economical route for a railroad from the Mississippi River to the Pacific Ocean, vol. 10, pt. 4, p. 1–400. General report upon zoology of the several Pacific railroad routes, 1857. U.S. Senate Misc. Doc. No. 78, 33rd Congress, 2nd Session.

Goldman, K. J., and J. A. Musick.

2008. Biology of the salmon shark, *Lamna ditropis*. *In* Sharks of the open ocean: biology, fisheries, and conservation (M. D. Camhi, E. K. Pikitch, and E. A. Babcock, eds.), p. 95–104. Blackwell Scientific, Oxford, England.

Gonyea, G. P., and S. F. Burton.

1985. Occurrence of a juvenile California lizardfish, *Synodus lucioceps*, in Washington Waters. Calif. Fish Game 71:188.

Goode, G. B., and T. H. Bean.

1896. Oceanic ichthyology, a treatise on the deep-sea and pelagic fishes of the world, based chiefly upon the collections made by the steamers *Blake*, *Albatross*, and *Fish Hawk* in the northwestern Atlantic. U.S. Nat. Mus., Spec. Bull. 2, 553 p.

Gotshall, D.W., and T. Jow.

1965. Sleeper sharks (*Somniosus pacificus*) off Trinidad, California, with life history notes. Calif. Fish Game 51:294–298.

Greeley, A. W.

1899. Notes on the tide-pool fishes of California, with a description of four new species. Bull. U.S. Fish Comm. 19:7–20.

Green, A. H.

1891. The economic fishes of British Columbia. Pap. Comm. Nat. Hist. Soc. B. C. 1891:20–33.

1893. Notes on the occurrence of new and rare fish in British Columbia. Bull. Nat. Hist. Soc. B.C. 1893:9–10.

Green, J. M.

1971. Local distribution of *Oligocottus maculosus* Girard and other tidepool cottids of the west coast of Vancouver Island, British Columbia. Can. J. Zool. 49:1111–1128.

1973. Evidence for homing in the mosshead sculpin (*Clinocottus globiceps*). J. Fish. Res. Bd. Can. 30:129–130.

Greenfield, D. W., and R. B. Grinols.

1965. Cyprinodon variegatus on the Olympic Peninsula, Washington. Copeia 1965:115–116.

Greenwood, M. R.

1957. Bottom trawling exploration in the Strait of Juan de Fuca—February to March 1956. Commer. Fish. Rev. 19:1–10.

Grinols, R. B.

1965. Check-list of the offshore marine fishes occurring in the northeastern Pacific Ocean, principally off the coasts of British Columbia, Washington, and Oregon. M.S. thesis, 217 p. Univ. Washington, Seattle.

Grove, J. S., and R. J. Lavenberg.

1997. The fishes of the Galapagos Islands. Stanford Univ. Press, Stanford, CA, 863 p.

Gruchy, C. G.

1969. Canadian records of the warty poacher, *Occa verrucosa*, with notes on the standardization of plate terminology in the Agonidae. J. Fish. Res. Bd. Can. 26:1467–1472.

1970. Occella impi, a new species of sea poacher from British Columbia, with notes on related species (Agonidae, Pisces). J. Fish. Res. Bd. Can. 27:1109–1114.

Gunnerus, J. E.

1765. Brugden (*Squalus maximus*). Det Trondhiemske Selskabs Skrifter [Drontheim. Gesell. Schrift.] 3:33–49.

Günther, A. C. L. G.

1860. Catalogue of the acanthopterygian fishes in the collection of the British Museum, vol. 2. Trustees of the British Museum, London, England, 548 p.

1861. Catalogue of the acanthopterygian fishes in the collection of the British Museum, vol. 3. Trustees of the British Museum, London, England, 586 p.

1862. Catalogue of the acanthopterygian fishes in the collection of the British Museum, vol. 4. Trustees of the British Museum, London, England, 534 p.

1868. Catalogue of the fishes in the British Museum, vol. 7.
Trustees of the British Museum, London, England, 512 p.

1870. Catalogue of the fishes in the British Museum, vol. 8. Trustees of the British Museum, London, England, 549 p.

1874. Descriptions of new species of fishes in the British Museum. Ann. Mag. Nat. Hist. 14:368–371.

Haas, G. R., and J. D. McPhail.

1991. Systematics and distributions of Dolly Varden (*Salvelinus malma*) and bull trout (*Salvelinus confluentus*) in North America. Can. J. Fish. Aquat. Sci. 48:2191–2211.

Haist, V., and M. Stocker.

1985. Growth and maturation of Pacific herring (*Clupea harengus pallasi*) in the Strait of Georgia. Can. J. Fish. Aquat. Sci., 42 (Suppl. 1):138–146.

Hallock, C.

1877. The sportman's gazetteer and general guide. Forest and Stream Publishing Co., New York, NY, 688 p.

Halstead, B. W.

1950. The capture of a wattled eelpout, *Lycodes palearis*, from Fidalgo Island, Washington, and the distributional record of this species. Copeia 1950:317.

Hammond, J. P.

1887. Fish in Puget Sound. Bull. U.S. Fish. Comm. 6:195-196.

Harold, A. S.

1993. Phylogenetic relationships of the sternoptychid *Argyropelecus* (Teleostei: Stomiiformes). Copeia 1993: 123–133.

Hart, J. L.

1973. Pacific fishes of Canada. Bull. Fish. Res. Bd. Can. 180, 740 p. [reprinted, 1975, 1980, 1988].

Harvey, J. T.

1989. Food habits, seasonal abundance, size, and sex of the blue shark, *Prionace glauca*, in Monterey Bay, California. Calif. Fish Game 75:33–44.

Hasselman, D. J., R. A. Hinrichsen, B. A. Shields, and C. C. Ebbesmeyer.

2012. The rapid establishment, dispersal, and increased abundance of invasive American shad in the Pacific Northwest. Fisheries 37:103–114.

Hastings, P. A., and H. J. Walker.

2003. *Lumpenopsis clitella*: a new species of prickle-back (Teleostei: Stichaeidae) from Southern California, with comments on *Lumpenopsis* Soldatov. Copeia 2003:803–809.

Haw, F., and R. M. Buckley.

1971. Saltwater fishing in Washington, 192 p. Stanley N. Jones, Seattle, WA.

Hay, D.

1998. Historical changes in capelin and eulachon populations in the Strait of Georgia. *In* Back to the future: reconstructing the Strait of Georgia ecosystem (D. Pauly, T. Pitcher, D. Preikshot, and J. Hearne, eds.), Fish. Centre Res. Rep. 6:42–44. Fisheries Centre, Univ. British Columbia, Vancouver, Canada.

Hayes, M. C., R. Hays, S. P. Rubin, D. M. Chase, M. Hallock, C. Cook-Tabor, C. W. Luzier, and M. L. Moser.

2013. Distribution of Pacific lamprey, Entosphenus tridentatus, in watersheds of Puget Sound based on smolt monitoring data. Northw. Sci. 87:95–105.

Healey, M. C.

1991. Life history of Chinook salmon (*Oncorhynchus tshawytscha*). *In* Pacific salmon life histories (C. Groot and L. Margolis, eds.), p. 311–393. Univ. British Columbia Press, Vancouver, Canada.

Heard, W. R.

1991. Life history of pink salmon (*Oncorhynchus gorbuscha*). *In* Pacific salmon life histories (C. Groot and L. Margolis, eds.), p. 119–230. Univ. British Columbia Press, Vancouver, Canada.

Heath, H.

1910. The association of a fish with a hydroid. Biol. Bull. 19:73–78.

Heppell, S. S.

2007. Elasticity analysis of green sturgeon life history. Environ. Biol. Fish. 79:357–368.

Herald, E. S.

1939. The opah (*Lampris regius*) and its occurrence off the California coast. Calif. Fish Game 25:228–232.

1941. First record of the hybrid flounder, *Inopsetta ischy- ra*, from California. Calif. Fish Game 27:44–46.

High, W. L.

1966. Recent captures of the California pompano (*Palometa simillima*) and the sandfish (*Trichodon trichodon*) in Puget Sound. Wash. Dep. Fish., Fish. Res. Pap. 2:53–54.

Hildebrand, S.F.

1946. A descriptive catalogue of the shore fishes of Peru. Bull. U.S. Nat. Mus. 189:1–530.

Hilgendorf, F. M.

1878. Über das Vorkommen einer *Brama*-Art und einer neuen Fischgattung *Centropholis* aus der Nachbarschaft des Genus *Brama* in den japanischen Meeren. Sitzungsb. Gesellsch. Naturfors. Freunde zu Berlin 1878:1–2.

Hilton, E. J.

2009. Osteology of the graveldiver *Scytalina cerdale* (Perciformes: Zoarcoidei: Scytalinidae). J. Morph. 270:1475-491.

Hopkins, T. E., and J. J. Cech, Jr.

2003. The influence of environmental variables on the distribution and abundance of three elasmobranchs in Tomales Bay, California. Environ. Biol. Fish. 66:279–291.

Horn, M. H., and L. G. Allen.

1978. A distributional analysis of California coastal marine fishes. J. Biogeogr. 5:23–42.

Houttuyn, M.

1782. Beschryving van eenige Japanese visschen, en andere zee-schepzelen. Verhandel. Holland. Maatsch. Wetensch., Haarlem, 20:311–350.

Hubbard, J. D., and W. G. Reeder.

1965. New locality records for Alaskan fishes. Copeia 1965:506-508.

Hubbs, C. L.

1915. Flounders and soles from Japan collected by the United States Bureau of Fisheries steamer *Albatross* in 1906. Proc. U.S. Nat. Mus. 48:449–496.

1918. A revision of the viviparous perches. Proc. Biol. Soc. Wash. 31:9–14.

1921. The latitudinal variation in the number of vertical fin rays in *Leptocottus armatus*,. Occ. Pap. Mus. Zool. Univ. Mich. 94, 7 p.

1925. A revision of the osmerid fishes of the North Pacific. Proc. Biol. Soc. Wash. 38:49–56.

1926a. Descriptions of new genera of cottoid fishes related to *Artedius*. Occ. Pap. Mus. Zool. Univ. Mich. 170, 18 p.

1926b. A revision of the fishes of the subfamily Oligocottinae. Occ. Pap. Mus. Zool. Univ. Mich. 171, 18 p.

1926c. The supposed intergradation of the two species of *Sebastolobus* (a genus of scorpaenoid fishes) of western America. Amer. Mus. Nat. Hist. Nov. 216:1–4.

1927. Notes on the blennoid fishes of western North America. Pap. Mich. Acad. Sci., Arts and Letters 7:351–394.

1928. A check-list of the marine fishes of Oregon and Washington. J. Pan-Pac. Res. Inst. 3:9–16.

1929. The generic relationships and nomenclature of the Californian sardine. Proc. Calif. Acad. Sci., Ser. 4, 18:261–265.

1967. Occurrence of the Pacific lamprey, *Entosphenus tridentatus*, off Baja California and in streams of Southern California; with remarks on its nomenclature. Trans. San Diego Soc. Nat. Hist. 14:301–312.

Hubbs, C. L., and W. I. Follett.

1947. *Lamna ditropis*, new species, the salmon shark of the North Pacific. Copeia 1947:194.

Hubbs, C. L., and L. C. Hubbs.

1954. Data on the life history, variation, ecology, and relationships of the kelp perch, *Brachyistius frenatus*, an embiotocid fish of the Californias. Calif. Fish Game 40:183–198.

Hubbs, C. L., and L. P. Schultz.

1929. Northward occurrence of southern forms of marine life along the Pacific coast in 1926. Calif. Fish Game 15:234–241.

1932. A new blenny from British Columbia, with records of two other fishes new to the region. Contr. Can. Biol. Fish., Ser. A, 22:321–324.

1933. Descriptions of two new American species referable to the rockfish genus *Sebastodes*, with notes on related species. Univ. Wash. Publ. Biol. 2:15–44.

1934. The reef liparid fishes inhabiting the west coast of the United States. J. Pan-Pac. Res. Inst. 9:2–7.

1939. A revision of the toadfishes referred to *Porichthys* and related genera. Proc. U.S. Nat. Mus. 86:473–496.

1941. Contribution to the ichthyology of Alaska, with descriptions of two new fishes. Occ. Pap. Mus. Zool. Univ. Mich. 431, 31 p.

Hubbs, C. L., and R. L. Wisner.

1980. Revision of the sauries (Pisces: Scomberesocidae), with descriptions of two new genera and one new species. Fish. Bull. 77:521–566.

Hueckel, G. J., and R. L. Stayton.

1982. Fish foraging on an artificial reef in Puget Sound, Washington. Mar. Fish. Rev. 44:38–44.

Hughes, S. E.

1981. Initial U.S. exploration of nine Gulf of Alaska seamounts and their associated fish and shellfish resources. Mar. Fish. Rev. 43:26–33.

Hulbert, L. B., A. M. Aires-da-Silva, V. F. Gallucci, and J. S. Rice.

2005. Seasonal foraging movements and migratory patterns of female *Lamna ditropis* tagged in Prince William Sound, Alaska. J. Fish Biol. 67:490–509.

Humann, P

1996. Coastal fish identification: California to Alaska. New World Publications, Inc., Jacksonville, FL, 205 p.

Ikusemiju, K.

1975. Aspects of the ecology and life history of the sculpin, *Cottus aleuticus* (Gilbert), in Lake Washington. J. Fish Biol. 7:235–245.

Il'inskiy, E. N., A. A. Balanov, and O. A. Ivanov.

1995. Rare mesopelagic fishes, *Scopelosaurus harryi*, *Arctozenus rissoi*, *Magnisudis atlantica*, and *Tactostoma macropus* in the northwest Pacific Ocean. Report 2. Spatial distribution and biology. J. Ichthyol. 35:1–19.

Inada, T.

1981. Studies on the merlucciid fishes. Bull. Far Seas Fish. Res. Lab. 18:1–172.

Isaacson, P. A.

1965. Southern range extension of the tomcod *Microgadus* proximus. Calif. Fish Game 51:58.

Ishihara, H., and R. Ishiyama.

1985. Two new North Pacific skates (Rajidae) and a revised key to *Bathyraja* in the area. Japan. J. Ichthyol. 32:143–179.

Ishihara, H., M. Treloar, P. H. F. Bor, H. Senou, and C. H. Jeong.

2012. The comparative morphology of skate egg capsules (Chondrichthyes: Elasmobranchii: Rajiformes). Bull. Kanagawa Prefect. Mus. (Nat. Sci.) 41:9-25.

Javor, B., N. Lo, and R. Vetter.

2011. Otolith morphometrics and population structure of Pacific sardine (*Sardinops sagax*) along the west coast of North America. Fish. Bull. 109:402–415.

Jensen, G. C.

2005. A unique feeding method by a teleost fish, the fourhorn poacher, *Hypsagonus quadricornis* (Agonidae). Biol. Bull. 209:165–167.

Ienvns, L

1842. Fish. *In* The Zoology of the voyage of H.M.S. Beagle, under the command of Captain Fitzroy, R. N., dur-

ing the years 1832 to 1836, pt. 4, p. 97–172. Smith, Elder, and Co., London, England.

Johnson, C. R., and J. P. Adams.

1970. Biology of *Zaniolepis latipinnis* (Zaniolepidae) in relation to vertical distribution. *Copeia* 1970:769–771.

Johnson, S. E.

1918. Osteology of the gruntfish, *Rhamphocottus richardsoni*. J. Morph. 31:461–477.

Johnston, E. C.

1917. Survey of the fishing grounds on the coasts of Washington and Oregon in 1915, App. VI, 20 p. Rep. U.S. Comm. Fish. for 1915.

Jones, A. C.

1962. The biology of the euryhaline fish *Leptocottus armatus* Girard (Cottidae). Univ. Calif. Publ. Zool. 67:321–368.

Jordan, D. S.

- 1884. The food fishes of the United States, with discussions of the Pacific species by David S. Jordan and Tarleton H. Bean, notes on the fishes of the Gulf of Mexico by Silas Stearns, and contributions from Joseph W. Collins, N. E. Atwood, Marshall McDonald, R. Edward Earll, Ludwig Kumlien, and other authorities. *In* The fisheries and fishery industries of the United States. Section I, natural history of useful aquatic animals (G. B. Goode, ed.), pt. 3, p. 163–682. U.S. Comm. Fish. Fisheries, Government Printing Office, Washington, D.C.
- 1887. The fisheries of the Pacific Coast. *In* The fisheries and fishery industries of the United States. Section II, a geographical review of the fisheries industries and fishing communities for the year 1880 (G. B. Goode, ed.), pt. 16, p. 589–630. U.S. Comm. Fish. Fisheries, Government Printing Office, Washington, D.C.
- 1893. Description of a new species of cyprinoid fish, *Couesius greeni*, from the head waters of Frazer River in British Columbia. Proc. U.S. Nat. Mus. 16:313–314.
- 1896. Notes on fishes, little known or new to science. Proc. Calif. Acad. Sci., Ser. 2, 6:201–244.
- Jordan, D. S., and B. W. Evermann.
 - 1896. The fishes of North and Middle America, a descriptive catalogue of the species of fish-like vertebrates found in the waters of North America, north of the Isthmus of Panama. Bull. U.S. Nat. Mus. 47. Part I, lx + 1–1240.
 - 1898a. The fishes of North and Middle America, a descriptive catalogue of the species of fish-like vertebrates found in the waters of North America, north of the Isthmus of Panama. Bull. U.S. Nat. Mus. 47. Part II, xxx + 1241–2183.
 - 1898b. The fishes of North and Middle America, a descriptive catalogue of the species of fish-like vertebrates found in the waters of North America, north of the Isthmus of Panama. Bull. U.S. Nat. Mus. 47. Part III, xxiv + 2183a-3136.
- Jordan, D. S., B. W. Evermann, and H. W. Clark.
 - 1930. Check list of the fishes and fishlike vertebrates of North and Middle America north of the northern boundary of Venezuela and Colombia. Rep. U.S. Comm. Fish., 1928, Appendix X, 670 p.
- Jordan, D. S., and C. H. Gilbert.
 - 1880a. Notes on a collection of fishes from San Diego, California. Proc. U.S. Nat. Mus. 3:23–34.

- 1880b. Description of a new species of *Sebastichthys (Sebastichthys miniatus*), from Monterey Bay, California. Proc. U.S. Nat. Mus. 3:70–72.
- 1880c. Description of a new species of ray (*Raia stellulata*) from Monterey, California. Proc. U.S. Nat. Mus. 3:133–135.
- 1880d. Descriptions of new species of *Xiphister* and *Apodichthys*, from Monterey, California. Proc. U.S. Nat. Mus. 3:135–140.
- 1880e. Description of two new species of *Sebastichthys (Sebastichthys entomelas* and *Sebastichthys rhodochloris*), from Monterey Bay, California. Proc. U.S. Nat. Mus. 3:142–146.
- 1880f. Description of a new agonoid fish (*Brachyopsis xyosternus*), from Monterey Bay, California. Proc. U.S. Nat. Mus. 3:152–154.
- 1880g. Description of a new flounder (*Hippoglossoides exilis*), from the coast of California. Proc. U.S. Nat. Mus. 3:154–156.
- 1880h. Description of a new species of ray, *Raia rhina*, from the coast of California. Proc. U.S. Nat. Mus. 3:251–253.
- 1880i. Description of two new species of fishes, *Ascelichthys rhodorus* and *Scytalina cerdale*, from Neah Bay, Washington Territory. Proc. U.S. Nat. Mus. 3:264–268.
- 1880j. Description of two new species of scopeloid fishes, *Sudis ringens* and *Myctophum crenulare*, from Santa Barbara Channel, California. Proc. U.S. Nat. Mus. 3:273–276.
- 1880k. Description of two new species of flounders (*Parophrys ischyrus* and *Hippoglossoides elassodon*) from Puget's Sound. Proc. U.S. Nat. Mus. 3:276–279.
- 1880l. Description of a new flounder (*Platysomatichthys stomias*), from the coast of California. Proc. U.S. Nat. Mus. 3:301–303.
- 1880m. Description of a new scorpaenoid fish (*Sebastichthys maliger*), from the coast of California. Proc. U.S. Nat. Mus. 3:322–324.
- 1880n. Description of a new scorpaenoid fish (*Sebastichthys proriger*), from Monterey Bay, California. Proc. U.S. Nat. Mus. 3:327–329.
- 1880o. Description of a new agonid (*Agonus vulsus*), from the coast of California. Proc. U.S. Nat. Mus. 3:330–332.
- 1880p. Description of a new species of notidanoid shark (*Hexanchus corinus*) from the Pacific Coast of the United States. Proc. U.S. Nat. Mus. 3:352–355.
- 1881a. Description of a new species of *Nemichthys (Nemichthys avocetta)* from Puget Sound. Proc. U.S. Nat. Mus. 3:409–410.
- 1881b. Description of a new species of *Paralepis* (*Paralepis coruscans*) from the Straits of Juan de Fuca. Proc. U.S. Nat. Mus. 3:411–413.
- 1881c. List of the fishes of the Pacific Coast of the United States, with a table showing the distribution of the species. Proc. U.S. Nat. Mus. 3:452–458.
- 1881d. Notes on the fishes of the Pacific Coast of the United States. Proc. U.S. Nat. Mus. 4:29–70.
- 1881e. Description of *Sebastichthys mystinus*. Proc. U.S. Nat. Mus. 4:70–72.
- 1881f. Note on *Raia inornata*. Proc. U.S. Nat. Mus. 4:73–74.

1882a. Description of two new species of fishes (*Sebastichthys umbrosus* and *Citharichthys stigmaeus*) collected at Santa Barbara, California, by Andrea Larco. Proc. U.S. Nat. Mus. 5:410–412.

1882b. Description of a new species of goby (*Gobiosoma ios*) from Vancouver's Island. Proc. U.S. Nat. Mus. 5:437–438.

1883a. Description of a new species of *Artedius* (*Artedius fenestralis*) from Puget Sound. Proc. U.S. Nat. Mus. 5:577–579.

1883b. Synopsis of the fishes of North America. Bull. U.S. Nat. Mus. 16, liv + 1018 p.

1893. Note on the wall-eyed pollack (*Pollachius chalco-grammus fucensis*) of Puget Sound. Proc. U.S. Nat. Mus. 16:315–316.

Jordan, D. S., and P. L. Jouy.

1881. Check-list of duplicates of fishes from the Pacific coast of North America, distributed by the Smithsonian Institution in behalf of the United States National Museum, 1881. Proc. U.S. Nat. Mus. 4:1–18.

Jordan, D. S., and J. O. Snyder.

1902. On certain species of fishes confused with *Bryostem-ma polyactocephalum*. Proc. U.S. Nat. Mus. 25:613-618.

Jordan, D. S., and E. C. Starks.

1895. The fishes of Puget Sound. Proc. Calif. Acad. Sci., Ser. 2, 5:785–855.

Kai, Y., N. Muto, T. Noda, J. W. Orr, and T. Nakabo.

2013. First record of the rockfish *Sebastes melanops* from the western North Pacific, with comments on its synonymy (Osteichthyes: Scorpaenoidei: Sebastidae). Species Diversity 18:175–182.

Kanayama, T.

1991. Taxonomy and phylogeny of the family Agonidae (Pisces: Scorpaeniformes), 199 p. Mem. Fac. Fish. Hokkaido Univ. 38.

Kendall, A. W., Jr.

1966. Sampling juvenile fishes on some sandy beaches in Puget Sound, Washington. M.S. thesis, 77 p. Univ. Washington, Seattle.

2000. An historical review of *Sebastes* taxonomy and systematics. Mar. Fish. Rev. 62:1–23.

Kendall, A. W., Jr., and B. Vinter.

1984. Development of hexagrammids (Pisces: Scorpaeniformes) in the northeastern Pacific Ocean. NOAA Tech. Rep., NMFS 2, 44 p.

Kermode, F.

1909. Visitor's guide to the natural history and ethnological collections in the Provincial Museum. Authority of the Legislative Assembly, Victoria, BC, Canada, 92 p.

Ketchen, K. S.

1986. The spiny dogfish (*Squalus acanthias*) in the northeast Pacific and a history of its utilization. Can. Spec. Publ. Fish. Aquatic Sci. 88:1–68.

Kincaid, T.

1919. An annotated list of Puget Sound fishes. Washington State Dep. Fish., Olympia, 51 p.

Kittlitz, F. H.

1858. Denkwürdigkeiten einer Reise nach dem russischen Amerika, nach Mikronesien und durch Kamschatka. Justus Perthes, Gotha, vol. 1, xvi + 383 p.; vol. 2, 463 p.

Knaggs, E. H., J. S. Sunada, and R. N. Lea.

1975. Notes on some fishes collected off the outer coast of Baja California. Calif. Fish Game 61:56–59.

Kner, R.

1859. Über *Trachypterus altivelis* und *Chaetodon truncatus*, n. sp. Sitzungsb. Kaiserl. Akad. Wissensch., Math.-Natur., Classe v. 34:437–445.

Kottelat, M., and J. Freyhof.

2007. Handbook of European freshwater fishes. Publications Kottelat, Cornol, Switzerland, 646 p.

Kramer, D., and E. H. Ahlstrom.

1968. Distributional atlas of fish larvae of the California Current region: northern anchovy *Engraulis mordax* (Girard), 1951 through 1965. CalCOFI Atlas 9.

Kramer, D. E., W. H. Barss, B. C. Paust, and B. E. Bracken.

1995. Guide to northeast Pacific flatfishes: families Bothidae, Cynoglossidae, and Pleuronectidae, 104 p. University of Alaska Sea Grant, Fairbanks, Marine Advisory Bull., 47.

Kramer, D. E., and V. M. O'Connell.

2003. Guide to northeast Pacific rockfishes: genera *Sebastes* and *Sebastolobus*. Univ. Alaska Sea Grant, Fairbanks, Marine Advisory Bull., MAB-25, 78 p.

Lacepède, B. G. E.

1803. Histoire naturelle des poissons, vol. 5. Plassan, Paris, France, 803 p.

Lamb, A., and P. Edgell.

1986. Coastal fishes of the Pacific Northwest. Harbour Publishing, Madeira Park, BC, Canada, 224 p.

2010. Coastal fishes of the Pacific Northwest, second edition. Harbour Publishing, Madeira Park, BC, Canada, 335 p.

Larkins, H. A.

1964. Some epipelagic fishes of the North Pacific Ocean, Bering Sea, and Gulf of Alaska. Trans. Amer. Fish. Soc. 93:286–290.

Laroche, J., and S. Richardson.

1983. Reproduction of northern anchovy, *Engraulis mordax*, off Oregon and Washington, USA. Fish. Bull. 78:603–618.

Last, P. R., and J. D. Stevens.

1994. Sharks and rays of Australia. CSIRO, Melbourne, Australia, 513 p.

Lay, G. T., and E. T. Bennett.

1839. Fishes. In The zoology of Captain Beechey's voyage, compiled from the collections and notes made by Captain Beechey, the officers and naturalist of the expedition, during a voyage to the Pacific and Behring's Straits performed in His Majesty's ship Blossom, under the command of Captain F. W. Beechey, in the years 1825, 26, 27, and 28, p. 41–75, pls. 15–23. Henry G. Bohn, London, England.

Lea, R. N.

1974. First record of Puget Sound sculpin, *Artedius meanyi*, from California. J. Fish. Res. Bd. Can. 31:1242–1243.

Lea, R. N., and P. Béarez.

1999. Occurrence of *Chilara taylori* (Ophidiidae), an eastern North Pacific cusk-eel from Ecuadorian waters. Cybium 23:99–100.

Lea, R. N., and R. H. Rosenblatt.

2000. Observations on fishes associated with the 1997–98 El Niño off California. CalCOFI Rep. 41:117–129.

Leary, R. E., and F. W. Allendorf.

1997. Genetic confirmation of sympatric bull trout and Dolly Varden in western Washington. Trans. Amer. Fish. Soc. 126:715–720.

Leary, R. E., F. W. Allendorf, and S. H. Forbes.

2003. Conservation genetics of bull trout in the Columbia and Klamath River drainages. Conserv. Biol. 7:856–865.

Lee, D. S., C. R. Gilbert, C. H. Hocutt, R. E. Jenkins, D. E. McAllister, and J. R. Stauffer, Jr.

1980. Atlas of North American freshwater fishes. North Carolina Biol. Surv., Publ. 1980-12, 867 p.

Leggett, W. C., and R. R. Whitney.

1972. Water temperature and the migrations of American shad. Fish. Bull. 70:8–10.

Leipertz, S. L.

1985. A review of the fishes of the agonid genus *Xeneretmus* Gilbert. Proc. Calif. Acad. Sci. 44:17-40.

1988. The rockhead poacher, *Bothragonus swani* (Teleostei: Agonidae): selected osteology, with comments on phylogeny. Copeia 1988:64–71.

Levings, C. D.

1969. The zoarcid *Lycodopsis pacificus* in outer Burrard Inlet, British Columbia. J. Fish. Res. Bd. Can. 26:2403–2412.

Limbaugh, C.

1962. Life history and ecological notes on *Aulorhynchus flavidus*, a hemibranch fish of western North American. Copeia 1962:549–555.

Lindley, S. T., M. L. Moser, D. L. Erickson, M. Belchik, D. W. Welch, E. L. Rechisky, J. T. Kelly, J. Heublein, and A. P. Klimley.

2008. Marine migration of North American green sturgeon. Trans. Amer. Fish. Soc. 137:182–194.

Linnaeus, C.

1758. Systema naturae per regna tria naturae, secundum classes, ordines, genera, species, cum characteribus, differentiis, synonymis, locis. Editio decima, reformata, vol. 1. Laurentii Salvii, Holmiae, 824 p.

Lockington, W. N.

1878. Walks round San Francisco.—No. 3. Lake Honda and Seal Rock. Amer. Nat. 12:786–793.

1879a. The flounders of our markets.—No. 1. Mining and Scientific Press 38:235.

1879b. The flounders of our markets.—No. 2. Mining and Scientific Press 38:254.

1879c. Review of the Pleuronectidae of San Francisco. Proc. U.S. Nat. Mus. 2:69–108.

1880a. Note on a new flat-fish (*Lepidopsetta isolepis*) found in the markets of San Francisco. Proc. U.S. Nat. Mus. 2:325.

1880b. Descriptions of new genera and species of fishes from the coast of California. Proc. U.S. Nat. Mus. 2:326–332.

1880c. Description of a new species of Agonidae (*Brachyopsis verrucosus*) from the coast of California. Proc. U.S. Nat. Mus. 3:60–63.

1880d. Description of a new genus and some new species of California fishes (*Icosteus aenigmaticus* and *Osmerus attenuatus*). Proc. U.S. Nat. Mus. 3:63–68.

Lord, J. K.

1866. The naturalist in Vancouver Island and British Columbia, vol. 1, xiv + 358 p.; vol. 2, viii + 375 p. Richard Bentley, London, England.

Love, M. S.

2011. Certainly more than you want to know about the fishes of the Pacific Coast: a postmodern experience. Really Big Press, Santa Barbara, CA, 650 p.

Love, M. S., C. W. Mecklenburg, T. A. Mecklenburg, and L. K. Thorsteinson.

2005. Resource inventory of marine and estuarine fishes of the West Coast and Alaska: a checklist of North Pacific and Arctic Ocean species from Baja California to the Alaska- Yukon border. Dep. Int., USGS, Biol. Res. Div., Seattle, WA, OCS Study MMS 2005-030 and USGS/NBII 2005-001, 276 p.

Love, M. S., M. Yoklavich, and L. K. Thorsteinson.

2002. The rockfishes of the Northeast Pacific. University of California Press, Berkeley, 405 p.

Lowe, R. T.

1833. Description of *Alepisaurus*, a new genus of fishes. Proc. Zool. Soc. Lond. 1833:104.

Manzer, J. I.

1965. Sarda lineolata (Girard), a Pacific bonito, in the Strait of Georgia, British Columbia. J. Fish. Res. Bd. Can. 22:853–855.

Marliave, J. B., D. I. Kent, and J. D. Fisher.

2010. Larval development of *Asemichthys taylori* (Cottidae). Ichthyol. Res. 57:199–203.

Maslenikov, K. P., J. W. Orr, and D. E. Stevenson.

2013. Range extensions and significant distributional records for eighty-two species of fishes in Alaskan marine waters. Northw. Nat. 94:1–21.

Mason, J. C., and A. C. Phillips.

1985. Biology of the bathylagid fish, *Leuroglossus schmidti*, in the Strait of Georgia, British Columbia, Canada. Can. J. Fish. Aquat. Sci. 42:1144–1153.

Masuda, H., K. Amaoka, C. Araga, T. Uyeno, and T. Yoshino. 1984. The fishes of the Japanese Archipelago. Tokai University Press, Tokyo, Japan, 437 p.

Matarese, A. C., A. W. Kendall, Jr., D. M. Blood, and M. V. Vinter.

1989. Laboratory guide to early life history stages of Northeast Pacific fishes. NOAA Tech. Rep., NMFS 80, 652 p.

McAllister, D. E.

1963. A revision of the smelt family, Osmeridae. Bull. Nat. Mus. Can. 191:1–53.

1990. A list of the fishes of Canada. Syllogeus No. 64. Nat. Mus. Natur. Sciences, Ottawa, Canada, 310 p.

McAllister, D. E., B. J. Parker, and P. M. McKee.

1985. Rare, endangered and extinct fishes in Canada. Syllogeus 54. Nat. Mus. Natur. Sciences, Ottawa, Canada, 192 p.

McAllister, D. E., and S. J. Westrheim.

1965. Widow rockfish, *Sebastes entomelas*, new to British Columbia waters. J. Fish. Res. Bd. Can. 22:1559–1564.

McEachran, J. D., and J. D. Fechhelm.

1998. Fishes of the Gulf of Mexico. Volume 1: Myxiniformes to Gasterosteiformes. Univ. Texas Press, Austin, 1112 p.

McKinnell, S., and A. J. Thomson.

1997. Recent events concerning Atlantic salmon escapees in the Pacific. ICES J. Mar. Sci. 53:1221–1225.

McPhail, I. D.

1969. Two rare sculpins (Cottidae) new to the marine fauna of British Columbia. Can. Field Nat. 83:400-401.

McPhail, J. D., and C. C. Lindsey.

1970. Freshwater fishes of northwestern Canada and Alaska, Bull. Fish. Res. Bd. Can. 173:1–381.

Mead, G. W.

1972. Bramidae, 166 p. Carlsberg Found., Dana Rep., 81. Mead, G. W., and R. L. Haedrich.

1965. The distribution of the oceanic fish *Brama brama*. Bull. Mus. Comp. Zool. 134:29–68.

Mecklenburg, C. W., T. A. Mecklenburg, and L. K. Thorsteinson.

2002. Fishes of Alaska. Am. Fish. Soc., Bethesda, MD, 1037 p..

Mecklenburg, C. W., P. R. Møller, and D. Steinke.

2011. Biodiversity of Arctic marine fishes: taxonomy and zoogeography. Mar. Biodiv. 41:109–140.

Meek, S. E.

1899. Notes on a collection of cold-blooded vertebrates from the Olympic Mountains. Field Columbian Mus. (Zool.), Ser. Publ., 31, 1:225–232.

Melvin, G. D., M. J. Dadswell, and J. D. Martin.

1986. Fidelity of American shad, *Alosa sapidissima* (Clupeidae), to its river of previous spawning. Can. J. Fish. Aquat. Sci. 43:640-646.

Miles, W. R.

1918. Experiments on the behavior of some Puget Sound shore fishes (Blenniidae). Publ. Puget Sound Biol. Sta. 2:79-94.

Miller, B. S., and S. Borton.

1980. Geographical distribution of Puget Sound fishes: maps and data source sheets. Vol. 1: Family Petromyzontidae (lampreys) through family Syngnathidae. Vol. 2: Percichthyidae (temperate basses) through family Hexagrammidae (greenlings). Vol. 3: family Cottidae (sculpins) through family Molidae (molas). Washington Sea Grant Publ., UW Fish. Res. Inst. Publ., Seattle, 681 p.

Miller, B. S., and D. W. Greenfield.

1965. A juvenile six-gilled shark (*Hexanchus corinus*) from the San Juan Islands, Washington. J. Fish. Res. Bd. Can. 22:857–859.

Miller, B. S., and A. W. Kendall Jr.

2009. Early life history of marine fishes. Univ. Calif. Press, Berkeley, 364 p.

Miller, D. J., and R. N. Lea.

1972. Guide to the coastal marine fishes of California. Calif. Dep. Fish Game, Sacramento, Fish Bull. 157, 235 p.

Miller, R. R., and D. S. Erdman.

1948. The range and characters of *Synchirus gilli*, a remarkable cottid fish of the Northeastern Pacific. Copeia 1948:85–89.

Monaco, M. E., T. A. Lowery, and R. L. Emmett.

1992. Assemblages of U.S. west coast estuaries based on the distribution of fishes. J. Biogeogr. 19:251–267.

Mongillo, P. E.

1993. The distribution and status of bull trout/Dolly Varden in Washington State, June 1992. Wash. Dep. Wildl., Fish. Manage. Div., Olympia, Rep. 93-22, 45 p.

Moore, J. A., K. E. Hartel, J. E. Craddock, and J. K. Galbraith. 2003. An annotated list of deepwater fishes from off the New England region, with new area records. Northeast. Nat. 10:159–248. Morris, R. W.

1960. Temperature, salinity, and southern limits of three species of Pacific cottid fishes. Limnol. Oceanogr. 5:175–179.

1961. Distribution and temperature sensitivity of some Eastern Pacific cottid fishes. Physiol. Zool. 34:217–227.

Morrow, J. E.

1980. The freshwater fishes of Alaska, 248 p. Alaska Northwest Publishing Co., Anchorage.

Moser, H. G., and E. H. Ahlstrom.

1996. The early stages of fishes in the California Current region. California Cooperative Oceanic Fisheries Investigations (CalCOFI) Atlas No. 33, 1505 p.

Movle, P. B.

1976. Fish introductions in California: history and impact on native fishes. Biol. Conserv. 9:101–118.

2002. Inland fishes of California, revised and expanded. University of California Press, Berkeley, 502 p.

Müller, O. F.

1776. Zoologiae Danicae prodromus, seu animalium Daniae et Norvegiae indigenarum characteres, nomina, et synonyma imprimis popularium. Hallager, Havniae (Copenhagen), 274 p.

Murie, D. J., D. C. Parkyn, B. G. Clapp, and G. G. Krause.

1994. Observations on the distribution and activities of rockfish, *Sebastes* spp., in Saanich Inlet, British Columbia, from the Pisces IV submersible. Fish. Bull. 92:313–323.

Nagasawa, K.

1998. Predation by salmon sharks (*Lamna ditropis*) on Pacific salmon (*Oncorhynchus* spp.) in the North Pacific Ocean. Bull. N. Pac. Anadro. Fish Comm. 1:419–432.

Nakabo, T.

2002. Fishes of Japan, with pictorial keys to the species, English edition. Tokai Univ. Press, Tokyo, 1474 p.

Nakamura, I., and N. V. Parin.

1993. Snake mackerels and cutlassfishes of the world (families Gempylidae and Trichiurudae). An annotated and illustrated catalogue of the snake mackerels, snoeks, escolars, gemfishes, sackfishes, domine, oilfish, cutlassfishes, scabbardfishes, hairtails, and frostfishes known to date. FAO Species Catalogue 15, FAO, Rome, Italy, 136 p.

Nakano, H., and K. Nagasawa.

1996. Distribution of pelagic elasmobranchs caught by salmon research gillnets in the North Pacific. Fish. Sci. 62:860–865.

Nakano, H., and J. D. Stevens.

2008. The biology and ecology of the blue shark, *Prionace glauca*. *In* Sharks of the open ocean: biology, fisheries, and conservation (M. D. Camhi, E. K. Pikitch, and E. A. Babcock, eds.), p. 140–151. Blackwell, Oxford, England.

Naumenko, E. A.

1996. Distribution, biology, condition, and abundance of capelin (*Mallotus villosus socialis*) in the Bering Sea. *In* Ecology of the Bering Sea: a review of Russian literature (O. A. Mathisen and K. O. Coyle, eds.), p. 237–256. Univ. Alaska Sea Grant College Program, Rep. 96-01.

Neave, F., and M. G. Hanavan.

1960. Seasonal distribution of some epipelagic fishes in the Gulf of Alaska region. J. Fish. Res. Bd. Can. 17:221–233.

Neer, J. A., and G. M. Cailliet.

2001. Aspects of the life history of the Pacific electric ray, *Torpedo californica* (Ayres). Copeia 2001:842–847.

Nelson, J. S.

2006. Fishes of the world, fourth edition. John Wiley & Sons, Inc., Hoboken, NJ, 601 p.

Nelson, M. O., and H. A. Larkins.

1970. Distribution and biology of the Pacific hake. U.S. Fish Wildl. Serv., Circ. 332:23–33.

Nielsen J. G.

1984. Nemichthyidae. *In* Fishes of the North-eastern Atlantic and the Mediterranean (P. J. P. Whitehead, M.-L. Bauchot, J.-C. Hureau, J. Nielsen, and E. Tortonese, eds.), vol. 2, UNESCO, Paris, France, p. 551–554.

Nielsen, J. G., D. M. Cohen, D. F. Markle, and C. R. Robins.

1999. Ophidiiform fishes of the world (order Ophidiiformes). An annotated and illustrated catalogue of pearlfishes, cusk-eels, brotulas, and other ophidiiform fishes known to date. FAO Species Catalogue 18, FAO, Rome, Italy, 178 p.

Nielsen, J. G., and D. G. Smith.

1978. The eel family Nemichthyidae (Pisces, Anguilliformes). Carlsberg Found., Dana Rep. 88, 71 p.

Norton, S. F.

1991. Habitat use and community structure in an assemblage of cottid fishes. Ecology 72:2181–2192.

Okiyama, M.

1990. Contrast in reproductive style between two species of sandfishes (family Trichodontidae). Fish. Bull. 88:543–549.

Orr, J. W.

In press. Pleuronectiformes, flatfishes, soles, and hogchokers. *In* North American freshwater fishes: evolution, ecology, and behavior (M. Warren and B. Burr, eds.). Johns Hopkins University Press, Baltimore, MD.

Orr, J. W., and J. E. Blackburn.

2004. The dusky rockfishes (Teleostei: Scorpaeniformes) of the North Pacific Ocean: resurrection of *Sebastes variabilis* (Pallas, 1814) and a redescription of *Sebastes ciliatus* (Tilesius, 1813). Fish. Bull. 102:328–348.

Orr, J. W., M. A. Brown, and D. C. Baker.

2000. Guide to rockfishes (Scorpaenidae) of the genera *Sebastes*, *Sebastolobus*, and *Adelosebastes* of the Northeast Pacific Ocean, second edition. NOAA Tech. Memo, NMFS-AFSC-117, 47 p.

Orr, J. W., and S. Hawkins.

2008. Species of the rougheye rockfish complex: resurrection of *Sebastes melanostictus* (Matsubara, 1934) and a redescription of *Sebastes aleutianus* (Jordan and Evermann, 1898) (Teleostei: Scorpaeniformes). Fish. Bull. 106:111–134.

Orr, J. W., and A. C. Matarese.

2000. Revision of the genus *Lepidopsetta* Gill, 1862 (Teleostei: Pleuronectidae), based on larval and adult morphology, with a description of a new species from the North Pacific Ocean and Bering Sea. Fish. Bull. 98:539–582.

Orr, J. W., D. E. Stevenson, G. R. Hoff, I. Spies, and J. D. McEachran.

2011. Bathyraja panthera, a new species of skate (Rajidae: Arhynchobatinae) from the western Aleutian Islands, and

resurrection of the subgenus *Arctoraja* Ishiyama. NOAA Prof. Pap. NMFS 11, 51 p.

Orr, J. W., S. Wildes, Y. Kai, N. Raring, T. Nakabo, O. Katugin, and J. Guyon.

2015. Systematics of North Pacific sand lances of the genus *Ammodytes* based on molecular and morphological evidence, with the description of a new species from Japan. Fish. Bull. 113:129–156.

Orsi, J. A., R. K. Gish, and B. L. Wing.

1991. Northern range extensions of four nearshore marine fishes in Alaska. Can. Field-Nat. 105:82-86.

Page, L. M., H. Espinosa-Pérez, L. T. Findley, C. R. Gilbert, R. N. Lea, N. E. Mandrak, R. L. Mayden, and J. S. Nelson (eds.).

2013. Common and scientific names of fishes from the United States, Canada, and Mexico, seventh edition. Am. Fish. Soc., Spec. Publ. 34, 243 p.

Pahlke, K. A.

1985. Preliminary studies of capelin (*Mallotus villosus*) in Alaskan waters. Alaska Dep. Fish Game Info. Leafl. 250, 64 p.

Pallas, P. S.

1787. Piscium novae species descriptae. Nov. Act. Acad. Sci. Imp. Petropol. 1:347–360.

1810. Labraces, novum genus piscium, oceani orientalis. Mém. Acad. Sci. St. Petersb. 2:382–398.

1814. Zoographia Rosso-Asiatica, sistens omnium animalium in extenso Imperio Rossico et adjacentibus maribus observatorum recensionem, domicilia, mores et descriptiones anatomen atque icones plurimorum vol. 3. Officina Caes. Academie Scientiarum Impress, St. Petersburg, Russia, 428 p.

Palmen, A. T.

1954. Occurrence of the eel-pout, *Aprodon cortezianus* in Queen Charlotte Sound, B.C. Wash. Dep. Fish., Fish. Res. Pap. 1:45.

Palsson, W. A.

2009. The status of spiny dogfish in Puget Sound. *In* Biology and management of dogfish sharks. (V. F. Gallucci, G. A. McFarlane, and G. G. Bargmann, eds.), p. 53–65. Am. Fish. Soc., Bethesda, MD.

Paquin, M. M., A. Kagley, K. Fresh, and J. W. Orr.

2014. New records of night smelt, *Spirinchus starksi*, in the Strait of Juan de Fuca, Washington. Northw. Nat. 95(1):40–43.

Parin, N. V., and V. E. Becker.

1970. Materials for a revision of the trichiuroid fishes of the genus *Benthodesmus*, with the description of four new species and one new subspecies. Proc. Biol. Soc. Wash. 83:351–364.

Parin, N. V., and N. S. Novikova.

1974. Taxonomy of viperfishes (Chauliodontidae, Osteichthyes) and their distribution in the world ocean. [In Russ., Engl. summ.] Proc. Trudy Inst. Oceanol. Akad. Nauk, USSR, 96:255–315.

Parrish, R. H., R. Serra, and W. S. Grant.

1989. The monotypic sardines, *Sardina* and *Sardinops:* their taxonomy, distribution, stock structure, and zoogeography. Can. J. Fish. Aquat. Sci. 46:2019–2036.

Patten, B. G., D. T. Rodman, and K. D. Waldron.

1965. The Pacific bonito *Sarda chiliensis* (Cuvier), in Puget Sound, Washington. Calif. Fish Game 51:298–299.

Patton, B. G., R. B. Thompson, and W. D. Gronlund.

1970. Distribution and abundance of fish in the Yakima River, Wash., April 1957 to May 1958. U.S. Fish Wildl. Serv., Spec. Sci. Rep. Fish., 603, 31 p.

Pearcy, W. G.

1978. Distribution and abundance of small flatfishes and other demersal fishes in a region of diverse sediments and bathymetry off Oregon. Fish. Bull. 76:629–640.

Pearcy, W. G., and J. P. Fisher.

2011. Ocean distribution of the American shad (*Alosa sapidissima*) along the Pacific coast of North America. Fish. Bull. 109:440–453.

Pearcy, W. G., D. L. Stein, and R. S. Carney.

1982. The deep-sea benthic fish fauna of the northeastern Pacific Ocean on Cascadia and Tufts abyssal plains and adjoining continental slopes. Biol. Oceangr. 1:375–428.

Pearcy, W. G., D. L. Stein, M. A. Hixon, E. K. Pikitch, W. H. Barss, and R. M. Starr.

1989. Submersible observations of deep-reef fishes of Heceta Bank, Oregon. Fish. Bull. 87:955–965.

Peden, A. E.

1966a. Occurrence of the fishes *Pholis schultzi* and *Liparis mucosus* in British Columbia. J. Fish. Res. Bd. Can. 23:313–316.

1966b. Rare marine fishes from British Columbia, with first records of silver perch, *Hyperprosopon ellipticum*, and shanny, *Leptoclinus maculatus*. J. Fish. Res. Bd. Can. 23:1277–1280.

1966c. Reexamination of two species in the stichaeid genus *Anoplarchus*. Copeia 1966:340–345.

1972. New records of sculpins (Cottidae) from the coasts of British Columbia and Washington. Can. Field-Nat. 86:168–169.

1974. Rare fishes including first records of thirteen species from British Columbia. Syesis 7:47–62.

1978. A systematic revision of the hemilepidotine fishes (Cottidae). Syesis 11:11–49.

1979. Meristic variation of *Lycodapus mandibularis* (Pisces: Zoarcidae) and oceanic upwelling on the west coast of North America. J. Fish. Res. Bd. Can. 36:69–76.

1980. Rare captures of two fishes, *Benthodesmus* and *Paralepis*, off British Columbia. Syesis 12:179–180.

1981a. On the identity of two cottid subspecies, *Icelinus burchami burchami* and *I. b. fuscescens*. Copeia 1981:482–484.

1981b. Meristic variation of four fish species exhibiting lowest median counts in Georgia Strait, British Columbia. Can. J. Zool. 59:679–683.

1981c. Recognition of *Leuroglossus schmidti* and *L. stilbi-us* (Bathylagidae, Pisces) as distinct species in the North Pacific Ocean. Can. J. Zool. 59:2396–2398.

1984. Redefinition of *Icelinus fimbriatus* and *I. oculatus* (Cottidae, Pisces), and their corrected geographic distributions, with a new key to the genus. Syesis 17:67–80.

Peden, A. E., and M. E. Anderson.

1978. A systematic review of the fish genus *Lycodapus* (Zoarcidae), with descriptions of two new species. Can. J. Zool. 56:1925–1961.

1981. *Lycodapus* (Pisces: Zoarcidae) of eastern Bering Sea and nearby Pacific Ocean, with three new species and a revised key to the species. Can. J. Zool. 59:667–678.

Peden, A. E., and C. G. Gruchy.

1971. First record of the bluespotted poacher, *Xeneretmus triacanthus*, in British Columbia. J. Fish. Res. Bd. Can. 28:1347–1348.

Peden, A. E., and G. W. Hughes.

1984. Distribution, morphological variation, and systematic relationship of *Pholis laeta* and *P. ornata* (Pisces: Pholididae), with a description of the related form *P. nea* n. sp. Can. J. Zool. 62:291–305.

1986. First records, confirmatory records and range extensions of marine fishes off Canada's west coast. Can. Field-Nat. 100:1–9.

Peden, A. E., and G. S. Jamieson.

1988. New distributional records of marine fishes off Washington, British Columbia and Alaska. Can. Field-Nat. 102:491–494.

Peden, A. E., W. Ostermann, and L. J. Pozar.

1985. Fishes observed at Canadian weathership ocean station Papa (50° N, 145° W), with notes on the trans-Pacific cruise of the CSS Endeavor. British Columbia Provincial Museum, Heritage Record 18, 50 p.

Peden, A. E., and D. E. Wilson.

1976. Distribution of intertidal and subtidal fishes of northern British Columbia and southeastern Alaska. Syesis 9:221–248.

Peppar, J. L.

1965. Some features of the life history of the cockscomb prickleback, *Anoplarchus purpurescens* Gill. M.S. thesis, 159 p. Univ. British Columbia, Vancouver, Canada.

Pequeño, G.

1989. Peces de Chile: lista sistemática revisada y comentada. Rev. Biol. Mar., Valparaiso, 24:1-132.

Péron, F.

1807. Voyage de Découvertes aux Terres Australes, exécuté par ordre de sa majesté l'Empereur et Roi, sur les Corvettes la Géographe, la Naturaliste et la Goulette le Casuarina, pendant les années 1800, 1801, 1803 et 1804, vol. 1. Paris, France, 496 p.

Pfister, C. A.

2006. Concordance between short-term experiments and long-term censuses in tide pool fishes. Ecology 87:2905–2914.

Phillips, J. B.

1948. Basking shark fishery revived in California. Calif. Fish Game 34:11-23.

Pietsch, T. W.

1993. Systematics and distribution of cottid fishes of the genus *Triglops* Reinhardt (Teleostei: Scorpaeniformes). Zool. J. Linn. Soc. 109:335–393.

Pietsch, T. W., J. W. Orr, and W. N. Eschmeyer.

2012. Mustelus felis Ayres, 1854, a senior synonym of the leopard shark, *Triakis semifasciata* Girard, 1855 (Carchariniformes: Triakidae), invalidated by "reversal of precedence." Copeia 2012:98–99.

Post, A.

1968. Ergebnisse der Forschungsreisen des FFS Walther Herwig nach Südamerika. V. Notolepis rissoi (Bonaparte, 1841) (Osteichthyes, Iniomi, Paralepididae). Arch Fischereiwiss. 19:103–113.

1987. Results of the research cruises of FRV Walther Herwig to South America. LXVII. Revision of the subfamily Paralepidinae (Pisces, Aulopiformes, Alepisauroidei,

Paralepididae). I. Taxonomy, morphology, and geographical distribution. Arch. Fischereiwiss. 38:75–131.

Powers, E. B.

1921. Experiments and observations on the behavior of marine fishes toward the hydrogen-ion concentration of the seawater in relation to their migratory movements and habitat. Publ. Puget Sound Biol. Sta. 3:1–22.

Pritchard, A. L.

1929. A ragfish (*Icosteus aenigmaticus*) from Queen Charlotte Islands. Copeia 171:38.

Quast, J. C.

1964. Occurrence of the Pacific bonito in coastal Alaskan waters. Copeia 1964:448.

1965. Osteological characteristics and affinities of the hexagrammid fishes, with a synopsis. Proc. Calif. Acad. Sci., Ser. 4, 31:563–600.

1968. New records of thirteen cottoid and blennioid fishes for southeastern Alaska. Pac. Sci. 22:482–487.

Quast, J. C., and E. L. Hall.

1972. List of fishes of Alaska and adjacent waters with a guide to some of their literature. NOAA Tech. Rep. NMFS SSRF-658, 47 p.

Quinn, T. P.

2005. The behavior and ecology of Pacific salmon and trout. Univ. Washington Press, Seattle, 378 p.

Quinn, T. P., and D. Adam.

1996. Environmental changes affecting the migratory timing of American shad and sockeye salmon. Ecology 77:1151–1162.

Quinn, T. P., B. C. Miller, and C. Wingert.

1980. Depth distribution and seasonal and diel movements of ratfish, *Hydrolagus colliei*, in Puget Sound, Washington. Fish. Bull. 78:816–821.

Radovich, J.

1961. Relationships of some marine organisms of the northeast Pacific to water temperatures particularly during 1957 through 1959. Calif. Dep. Fish Game, Fish Bull. 112, 61 p.

Ragland, H. C., and E. A. Fischer.

1987. Internal fertilization and male parental care in the scalyhead sculpin, *Artedius harringtoni*. Copeia 1987:1059-1062.

Ralston, S., and D. E. Pearson.

1997. Status of the widow rockfish stock in 1997. Appendix to: Status of the Pacific coast groundfish fishery through 1997 and recommended acceptable biological catches for 1998. Stock assessment and evaluation, October 1997. Pacific Fishery Management Council, Portland, OR, 54 p.

Rass, T. S.

1955. Deepsea fishes of the Kurile-Kamchatka trench. Trudy Inst. Okeanol. Imeni P. P. Shirshova 12:328–339.

Rathbun, R.

1894. Summary of the fishery investigations conducted in the North Pacific Ocean and Bering Sea from July 1, 1888, to July 1, 1892, by the U.S. Fish Commission steamer *Albatross*. Bull U.S. Fish Comm. 12:127–201.

1900. A review of the fisheries in the contiguous waters of the state of Washington and British Columbia. U.S. Fish Comm. Rep. 1899:251–350.

Reed, P. H.

1964. Recent occurrences of intergeneric hybrid flounders, *Inopsetta ischyra* (Jordan and Gilbert), from California and Oregon. Calif. Fish Game 50:118–121.

Regan, C. T.

1908. Report on the marine fishes collected by Mr. J. Stanley Gardiner in the Indian Ocean. Trans. Linn. Soc. Lond., 2nd Ser., Zool. 12:217–255.

Rieman, B. E., and F. W. Allendorf.

2001. Effective population size and genetic conservation criteria for bull trout. N. Amer. J. Fish. Manag. 21:756–764.

Reinhardt, J. C. H.

1837. Ichthyologiske bidrag til den Grönlandske fauna [Ichthyological contributions to the fauna of Greenland]. Indledning, indeholdende tillaeg og forandringer i den fabriciske fortegnelse paa Grönlandske hvirveldyr. Kongel. Danske Videns. Selskabs Naturvidensk. Math. Afhandl. 7:83–196.

Renaud, C. B.

2011. Lampreys of the world: an annotated and illustrated catalogue of lamprey species known to date. FAO Species Catalogue for Fishery Purposes No. 5, FAO, Rome, Italy, 109 p.

Reum, J. C. P., and T. E. Essington.

2011. Season- and depth-dependent variability of a demersal fish assemblage in a large fjord estuary (Puget Sound, WA). Fish. Bull. 109:186–197.

Reum, J. C. P., C. E. Paulsen, T. W. Pietsch, and S. L. Parker-Stetter.

2008. First record of an albino chimaeriform fish, *Hydrolagus colliei*. Northw. Nat. 89:60-62.

Richardson, J.

1836. The Fish. *In* Fauna Boreali-Americana; or the zoology of the northern parts of British America: containing descriptions of the objects of natural history collected on the late northern land expeditions, under the command of Sir John Franklin, R. N. J. Bentley, London. Part 3: i-xv + 1-327, Pls. 74-97.

1844. Ichthyology. *In* The zoology of the voyage of H. M. S. Sulphur, under the command of Captain Sir Edward Belcher, R. N., C. B., F. R. G. S., etc., during the years 1836–42 (R. B. Hinds, ed.), pt. 1, p. 51–70, pls. 35–44. Smith, Elder & Co., London, England.

1848. Fishes. *In* The zoology of the voyage of H. M. S. Samarang; under the command of Captain Sir Edward Belcher, during the years 1843–1846 (A. Adams, ed.), p. 1–28, pls. 1–10. Reeve & Benham, London, England.

Robins, C. R., G. C. Ray, and J. Douglass.

1986. A field guide to Atlantic coast fishes of North America. Peterson Field Guide Series, Houghton Mifflin, Boston, MA, 354 p.

Rocha-Olivares, A., and R. D. Vetter.

1999. Effects of oceanographic circulation on the gene flow, genetic structure, and phylogeography of the rosethorn rockfish (*Sebastes helvomaculatus*). Can. J. Fish. Aquat. Sci. 56:803–813.

Rodríguez-Romero, J., D. S. Palacios-Salgado, J. L. Martínez, and B. A. Palomino.

2008. First records of the fringed sculpin, *Icelinus fimbriatus* (Scorpaeniformes: Cottidae), off the west coast of Baja California, Mexico. Calif. Fish Game 94:150–153.

Roedel, P. M.

1948. Common marine fishes of California. Calif. Dep. Fish Game Fish Bull. 68, 150 p.

1951. The brown shark, *Apristurus brunneus*, in California. Calif. Fish Game 37:61-63.

1953. Common ocean fishes of the California coast. Calif. Dep. Fish Game Fish Bull. 91, 184 p.

Roedel, P. M., and W. E. Ripley.

1950. California sharks and rays. Calif. Dep. Fish Game Fish Bull. 75:1-88.

Rosenblatt, R. H.

1964. A new gunnel, *Pholis clemensi*, from the coast of western North America. J. Fish. Res. Bd. Can. 21:933-939.

Rosenblatt, R. H., and L.-C. Chen.

1963. The identity of Sebastes babcocki and Sebastes rubrivinctus. Calif. Fish Game 58:32-36.

Rosenblatt, R. H., and D. W. Wilkie.

1963. A redescription of the rare cottid fish, *Artedius meanyi*, new to the fauna of British Columbia. J. Fish. Res. Bd. Can. 20:1505–1511.

Rounsefell, G. A.

1930. Contribution to the biology of the Pacific herring, *Clupea pallasii*, and the condition of the fishery in Alaska. Bull. Bur. Fish. 45:225–320.

Sandercock, F. K.

1991. Life history of coho salmon (*Oncorhynchus kisutch*). *In* Pacific salmon life histories (C. Groot and L. Margolis, eds.), p. 395–445. Univ. British Columbia Press, Vancouver, Canada.

Sandercock, F. K., and N. J. Wilimovsky.

1968. Revision of the cottid genus *Enophrys*. Copeia 1968:832-853.

Saruwatari, T., J. A. Lopez, and T. W. Pietsch.

1997. A revision of the osmerid genus *Hypomesus* Gill (Teleostei: Salmoniformes), with the description of a new species from the southern Kuril Islands. Species Diversity 2:59–82.

Saunders, M. W., and G. A. McFarlane.

1993. Age and length at maturity of the female spiny dogfish in the Strait of Georgia, British Columbia, Canada. Environ. Biol. Fish. 38:49–57.

Schaffter, R. G.

1997. White sturgeon spawning migrations and location of spawning habitat in the Sacramento River, California. Calif. Fish Game 83:1–20.

Schlotterbeck, R. E., and D. W. Connally.

1982. Vertical stratification of three nearshore Southern California larval fishes (*Engraulis mordax*, *Genyonemus lineatus*, and *Seriphus politus*). Fish. Bull. 80:895–902.

Schmidt, P. J.

1904. Fishes of the Eastern Seas of the Russian Empire. Scientific Results of the Korea-Sakhalin Expedition of the Emperor Russian Geographical Society 1900–1901. [In Russ.]. Izd. Russ. Geogr. Obshch, St. Petersburg, 466 p.

1929. On the Pacific species of the genera *Microstomus* and *Glyptocephalus* Gottsche. C. R. Acad. Sci. Leningrad 1929:363–368.

Schmitt, R. J., and J. A. Coyer.

1982. The foraging ecology of sympatric marine fish in the genus *Embiotoca* (Embiotocidae): importance of foraging behavior in prey size selection. Oecologia 55:369–378.

Schmitt, W. L., E. C. Johnston, E. P. Rankin, and E. Driscoll.

1915. Survey of the fishing grounds on the coasts of Washington and Oregon in 1914, 30 p. Rep. U.S. Comm. Fish. for 1914, App. 7, Doc. No. 817.

Schultz, L. P.

1929. New records of the quill-fish, *Ptilichthys goodei* Bean. Copeia 171:40-41.

1930. Miscellaneous observations of fishes of Washington. Copeia 1930:137–140.

1931. Key to the fishes of Oregon and Washington, with a glossary of technical terms. University Bookstore, Seattle, WA, 63 p.

1934. Zaprora silenus Jordan from Alaska. Copeia 1934:98.

1961. Revision of the marine silver hatchetfishes (family Sternoptychidae). Proc. U.S. Nat. Mus. 112:587–649.

Schultz, L. P., and W. M. Chapman.

1934. A new osmerid fish, *Spirinchus dilatus*, from Puget Sound. Ann. Mag. Nat. Hist., Ser. 10, 13:67–78.

Schultz, L. P., and A. C. DeLacy.

1935. Fishes of the American Northwest [Part 1]: a catalogue of the fishes of Washington and Oregon, with distributional records and a bibliography. J. Pan-Pac. Res. Inst. 10:365–380.

1936a. Fishes of the American Northwest [Part 2]: a catalogue of the fishes of Washington and Oregon, with distributional records and a bibliography. J. Pan-Pac. Res. Inst. 11:63–78.

1936b. Fishes of the American Northwest [Part 3]: a catalogue of the fishes of Washington and Oregon, with distributional records and a bibliography. J. Pan-Pac. Res. Inst. 11:127–142.

1936c. Fishes of the American Northwest [Part 4]: a catalogue of the fishes of Washington and Oregon, with distributional records and a bibliography. J. Pan-Pac. Res. Inst. 11:211–226.

Schultz, L. P., J. L. Hart, and F. J. Gunderson.

1932. New records of marine west coast fishes. Copeia 1932:65-68.

Schultz, L. P., and C. L. Hubbs.

1961. Early nomenclatural history of the nominal cyprinid genus *Oregonichthys* and of the blennioid *Pholis schultzi*, fishes of western North America. Copeia 1961:477–478.

Schultz, L. P., and R. T. Smith.

1936. Is *Inopsetta ischyra* (Jordan and Gilbert) from Puget Sound, Washington, a hybrid flatfish? Copeia 1936:199–203.

Schultz, L. P., and A. D. Welander.

1934. The cottid genus *Hemilepidotus* of the North Pacific. J. Pan-Pac. Res. Inst. 9:5–6.

1935. A review of the cods of the northeastern Pacific with comparative notes on related species. Copeia 1935:127–139.

Scofield, E. C.

1934. The striped bass of California. Calif. Dep. Fish Game Fish Bull. 29, 82 p.

Scott, W. B., and E. J. Crossman.

1973. Freshwater fishes of Canada. Fish. Res. Bd. Can. Bull. 184, 996 p.

Scott, W. B., and M. G. Scott.

1988. Atlantic fishes of Canada. Univ. Toronto Press, Toronto, Canada, 730 p.

Seale, A.

1895. List of fresh-water fishes collected in the vicinity of Seattle, Washington, by Edwin C. Starks. *In* The fishes of Puget Sound (D. S. Jordan and E. C. Starks). Proc. Calif. Acad. Sci., Ser. 2, 5:852–854.

Shaffer, J. A., D. Penttila, M. McHenry, and D. Vilella.

2007. Observations of eulachon, *Thaleichthys pacificus*, in the Elwha River, Olympic Peninsula Washington. Northw. Sci. 81:76–81.

Shelford, V. E., A. O. Weese, L. A. Rice, D. I. Rasmussen, and A. Maclean.

1935. General survey of the communities. *In* Some marine biotic communities of the Pacific coast of North America, pt. 1, p. 251–332. Ecol. Monogr. 5.

Shimada, B. M.

1948. Records of lantern fish in Puget Sound. Copeia 1948:227.

Shinohara, G., M. Yabe, K. Nakaya, G. Anma, S. Yamaguchi, and K. Amaoka.

1994. Deep-sea fishes collected from the North Pacific by the T/S *Oshoru-Maru*. Bull. Fac. Fish. Hokkaido Univ. 45:48–80.

Sinclair, E. H., A. A. Balanov, T. Kubodera, V. I. Radchenko, and Y. A. Fedorets.

1999. Distribution and ecology of mesopelagic fishes and cephalopods. *In* Dynamics of the Bering Sea (T. R. Loughlin and K. Ohtani, eds.), p. 485–508. University of Alaska Sea Grant, AK-SG-99-03, Fairbanks.

Slipp, J. W., and A. C. DeLacy.

1952. On the distribution and habits of the wattled eelpout, *Lycodes palearis*. Copeia 1952:201–203.

Smith, D. G.

1999. Nemichthyidae: snipe eels. *In* Batoid fishes, chimaeras and bony fishes, Part 1 (Elopidae to Linophrynidae) (K. E. Carpenter and V. H. Niem, eds.), p. 1678–1679. FAO Species Identification Guide for Fishery Purposes: The Living Marine Resources of the Western Central Pacific, vol. 3, FAO, Rome, Italy.

2003. Nemichthyidae: snipe eels. *In* Bony Fishes, Part 1 (Acipenseridae to Grammatidae) (K. E. Carpenter (ed.), p. 740–742. FAO Species Identification Guide for Fishery Purposes: The Living Marine Resources of the Western Central Pacific, vol. 2, FAO, Rome, Italy.

Smith, D. G., and J. G. Nielsen.

1989. Family Nemichthyidae. *In* Fishes of the Western North Atlantic (E. B. Böhlke, ed.), memoir 1, pt. 9, p. 441–459. Sears Foundation for Marine Research, Yale University, New Haven, CT.

Smith, D. G., and K. A. Tighe.

2002. Snipe eels: Family Nemichthyidae. *In* Bigelow and Schroeder's fishes of the Gulf of Maine, third Edition (B. B. Collette and G. Klein-MacPhee, eds.), p. 100–101.
Smithsonian Institution Press, Washington, D.C.

Smith, G. R., and R. F. Stearley.

1989. The classification and scientific names of rainbow and cutthroat trouts. Fisheries 14:4–10.

Smith, K, R., D. A. Somerton, M.-S. Yang, and D. G. Nichol. 2004. Distribution and biology of prowfish (*Zaprora silenus*) in the northeast Pacific. Fish. Bull. 102:168–178.

1936. Report on the Puget Sound otter trawl investigations. Washington State Dept. Fish., Biol. Rep. 36B, 19 p.

1937. Observation on the shrimp fishery in Puget Sound. Washington State Dept. Fish., Biol. Rep. 36D, 19 p.

Smith, S. E., and N. J. Abramson.

1990. Leopard shark *Triakis semifasciata* distribution, morality rate, yield, and stock replenishment estimates based on a tagging study in San Francisco Bay. Fish. Bull. 88:371–381.

Snytko, V. A., and V. V. Fedorov.

1974. New data on the distribution of scorpaenid fishes of the subfamily Sebastinae and notes on their biology. J. Ichthyol. 14:811–818.

Sobolevsky, Y. I., and T. G. Sokolovskaya.

1996. Development and distribution of the young of the northern smoothtongue (*Leuroglossus schmidti*) in the Northwest Pacific Ocean and Western Bering Sea. *In* Ecology of the Bering Sea: a review of Russian literature (O. A. Mathisen and K. O. Coyle, eds.), p. 257–263. Alaska Sea Grant College Program Rep., 96-01, Univ. Alaska, Fairbanks.

Squire, J. L., Jr.

1990. Distribution and apparent abundance of the Basking Shark, *Cetorhinus maximus*, off the central and Southern California coast, 1962–85. Mar. Fish. Rev. 52:8–11.

Stanley, R. D., R. Kieser, K. Cooke, A. M. Surry, and B. Mose. 2000. Estimation of a widow rockfish (*Sebastes entomelas*) shoal off British Columbia, Canada as a joint exercise between stock assessment staff and the fishing industry. ICES J. Mar. Sci. 57:1035–1049.

Stanley, R. D., R. Kieser, B. M. Leaman, and K. Cooke.

1999. Diel vertical migration by yellowtail rockfish (*Sebastes flavidus*) and its impact on acoustic biomass estimation. Fish. Bull. 97:320–331.

Starks, E. C.

1895. Description of a new genus and species of cottoid fishes from Puget Sound. Proc. Acad. Nat. Sci. Philad. 47:410–412.

1896. List of fishes collected at Port Ludlow, Washington. Proc. Calif. Acad. Sci., Ser. 2, 6:549–562.

1905. The osteology of *Caularchus maeandricus* (Girard). Biol. Bull. 9:292–303.

1911. Results of an ichthyological survey about the San Juan Islands, Washington. Ann. Carnegie Mus. 7:162–213.

Starks, E. C., and E. L. Morris.

1907. The marine fishes of Southern California. Univ. Calif. Publ. Zool. 3:159–251.

Starks, E. C., and W. F. Thompson.

1911. A review of the flounders belonging to the genus *Pleuronichthys*. Proc. U.S. Nat. Mus. 38:277–287.

Stearley, R. F., and G. R. Smith.

1993. Phylogeny of the Pacific trouts and salmons (*Oncorhynchus*) and genera of the family Salmonidae. Trans. Amer. Fish. Soc. 122:122–133.

Stein, D. L.

1978. A review of the deepwater Liparidae (Pisces) from the coast of Oregon and adjacent waters. Occ. Pap. Calif. Acad. Sci. 127:1–55.

Stein, D. L., and C. E. Bond.

1978. A new deep-sea fish from the eastern North Pacific *Psychrolutes phrictus* (Pisces: Cottidae [Psychrolutinae]). Nat. Hist. Mus. L. A. Co., Contrib. Sci. 296, 9 p.

Stein, D. L., C. E. Bond, D. Misitano, and D. G. Buth.

2003. *Liparis adiastolus* (Teleostei, Liparidae): a new snailfish species from the littoral zone of the Northeastern Pacific, and redescription of *Liparis rutteri* (Gilbert and Snyder, 1898). Copeia 2003:818–823.

Stein, D. L., B. N. Tissot, M. A. Hixon, and W. Barss.

1992. Fish-habitat associations on a deep reef at the edge of the Oregon continental shelf. Fish. Bull. 90:540–551.

Steindachner, F.

1876. Ichthyologische Beiträge (V). Sitzungsber. Kaiserl. Akad. Wiss., Math.-Naturwiss., 74:176–202.

1878. Ichthyologische Beiträge (VII). Sitzungsber. Kaiserl. Akad. Wiss., Math.-Naturwiss., 78:377–400.

Stergiou, K. I.

1989. Capelin *Mallotus villosus* (Pisces: Osmeridae), glaciations, and speciation: a nomothetic approach to fisheries ecology and reproductive biology. Mar. Ecol. Prog. Ser. 56:211–224.

Stevens, D. E., and L. W. Miller.

1970. Distribution and abundance of sturgeon larvae in the Sacramento-San Joaquin River system. Calif. Fish Game 56:80–86.

1983. Effects of river flow on abundance of young Chinook salmon, American shad, longfin smelt, and delta smelt in the Sacramento-San Joaquin river system. N. Amer. J. Fish. Mgmt. 3:425–437.

Stevens, J. D., and P. R. Last.

1998. Sharks, rays & chimaeras. *In* Encyclopedia of fishes (J. R. Paxton and W. N. Eschmeyer, eds.), p. 60–69. Acad. Press, San Diego, CA.

Stevenson, D. E.

2004. Identification of skates, sculpins, and smelts by observers in North Pacific groundfish fisheries (2002–2003). NOAA Tech. Memo. NMFS-AFSC-142, 67 p.

2015. The validity of nominal species of *Malacocottus* (Teleostei: Cottiformes: Psychrolutidae) known from the Eastern North Pacific, with a key to the species. Copeia 2015:22–33.

Stevenson, D. E., and A. C. Matarese.

2005. A revision of the North Pacific fish family Bathymasteridae (Perciformes: Zoarcoidei). Proc. Biol. Soc. Wash. 118:367–406.

Stevenson, D. E., J. W. Orr, G. R. Hoff, and J. D. McEachran. 2007. Field guide to sharks, skates, and ratfish of Alaska. Alaska Sea Grant College Program, Univ. Alaska, Fairbanks, 77 p.

Stevenson, D. E., and B. A. Sheiko.

2009. Clarification of the *Lycodes diapterus* species complex (Perciformes: Zoarcidae), with comments on the subgenus *Furcimanus*. Copeia 2009:125–137.

Storer, D. H.

1845. Description of a new species of *Syngnathus*, brought from the western coast of California by Capt. Phelps. Proc. Bost. Soc. Nat. Hist. 2:73.

Stout, H. A., B. B. McCain, R. D. Vetter, T. L. Builder, W. H. Lenarz, L. L. Johnson, and R. D. Methot.

2001. Status review of copper rockfish (Sebastes caurinus), quillback rockfish (S. maliger), and brown rockfish (S. auriculatus) in Puget Sound, Washington. NOAA Tech. Memo. NMFS-NWFSC-46, 158 p. Suckley, G.

1859. Descriptions of several new species of Salmonidae from the north-west coast of America. Ann. Lyceum Nat. Hist. N. Y. 7:1–10.

1860. Report upon the fishes collected on the survey. *In* Reports of explorations and surveys, to ascertain the most practicable and economical route for a railroad from the Mississippi River to the Pacific Ocean, made under the direction of the Secretary of War, in 1853–5, vol. 12, bk. 1, pt. 3, Zool. Rep. 5, 358 + 41 p., 70 pls. Thomas H. Ford, Washington, D.C.

Svetovidov, A. N.

1952. Clupeidae. *In* Fauna of U.S.S.R, Fishes (E. N. Pavlovskii, ed.), vol. 2, pt. 1, 331 p. [In Russ.] Zoologicheskii Institut Akademii Nauk SSSR, Izdatel'stvo Akademii Nauk SSSR, Moscow and Leningrad.

1963. Clupeidae. Israel Program for Scientific Translations.S. Monson, Jerusalem, Israel, 428 p.

Swain, J.

1883. Review of the Syngnathinae of the United States, with a description of one new species. Proc. U.S. Nat. Mus. 5:307–315.

Swan, J. G.

1881a. The surf-smelt of the Northwest coast, and the method of taking them by the Quillehute Indians, west coast of Washington Territory. Proc. U.S. Nat. Mus. 3:43–46.

1881b. The eulachon or candle-fish of the Northwest coast. Proc. U.S. Nat. Mus. 3:257–264.

1883. Shad in Puget Sound. Bull. U.S. Fish Comm. 2:152.

1885. Report on black cod of the North Pacific Ocean. Bull. U.S. Fish Comm. 5:225-234.

1887. Codfish on the Pacific Coast. Bull. U.S. Fish Comm. 6:131, 141.

Swift, C. C., T. R. Haglund, M. Ruiz, and R. N. Fisher.

1993. The status and distribution of the freshwater fishes of Southern California. Bull. So. Calif. Acad. Sci. 92:101–167.

Talent, L. G.

1976. Food habits of the leopard shark, *Triakis semifasciata*, in Elkhorn Slough, California. Calif. Fish Game 62:286–298.

1985. The occurrence, seasonal distribution, and reproductive condition of elasmobranch fishes in Elkhorn Slough, California. Calif. Fish Game 71:210–219.

Tanner, Z. L.

1890. Explorations of the fishing grounds of Alaska, Washington Territory, and Oregon, during 1888, by the U.S. Fish Commission steamer *Albatross*, Lieut. Comdr. Z. L. Tanner, U.S. Navy, commanding. Bull. U.S. Fish. Comm. 8:1–95.

1894. Report upon the investigations of the U.S. Fish Commission steamer *Albatross* for the year ending June 30, 1892. Rep. U.S. Fish. Comm. 18:1-64.

Taylor, E. B., and J. D. McPhail.

2000. Historical contingency and ecological determinism interact to prime speciation in sticklebacks, *Gasterosteus*. Proc. R. Soc. Lond. B 267:2375–2384.

Taylor, F. H. C.

1967. Unusual fishes taken by midwater trawl off the Queen Charlotte Islands, British Columbia. J. Fish. Res. Bd. Can. 24:2101–2115.

1968. The relationship of midwater trawl catches to sound scattering layers off the coast of northern British Columbia. J. Fish. Res. Bd. Can. 25:457–472.

Thompson, W. F.

1915. A new fish of the genus *Sebastodes* from British Columbia, with notes on others. Rep. B. C. Comm. Fish. 1914:120–122.

Thompson, W. F., and N. L. Freeman.

1930. History of the Pacific halibut fishery. Rep. Internat. Fish Comm. 5:1-61.

Tilesius, W. G. von.

1810. Piscium Camtschaticorum "Terpuck" et "Wachnja." Descriptiones et icones. Mém. Acad. Imp. Sci., St. Petersb., 2:335–372.

1811. Piscium Camtschaticorum descriptiones et icones. Mém. Acad. Imp. Sci., St. Petersb., 3:225–285.

1813. Iconum et descriptionum piscium Camtschaticorum continuatio tertia tentamen monographiae generis Agoni blochiani sistens. Mém. Acad. Imp. Sci., St. Petersb., 4:406–478.

Turner, C. H., E. E. Ebert, and R. R. Given.

1969. Man-made reef ecology. Calif. Dep. Fish Game Fish Bull. 146, 221 p.

Valenciennes, A.

1829. Des acanthoptérygiens à joue cuirassée. *In* Histoire naturelle des poissons (G. Cuvier and A. Valenciennes, eds.), vol. 4, p. 221. Levrault, Paris and Strasbourg, France

1847. De la famille des Clupéoïdes. *In* Histoire naturelle des poissons (G. Cuvier and A. Valenciennes), vol. 20, p. 253. Levrault, Paris and Strasbourg, France.

Van Cleve, R., and W. F. Thompson.

1938. A record of the pomfret and barracuda from Alaska. Copeia 1938:45–46.

Veríssimo A., J. R., McDowell, and J. E. Graves.

2010. Global population structure of the spiny dogfish *Squalus acanthias*, a temperate shark with an antitropical distribution. Molec. Ecol. 19:1651–1662.

Villadolid, D. V.

1927. The discovery of *Inopsetta ischyra*, a rare species of flounder. Ann. Carnegie Mus. 17:395–397.

Vladykov, V. D., and W. I. Follett.

1958. Redescription of *Lampetra ayresii* (Günther) of Western North America, a species of lamprey (Petromyzontidae) distinct from *Lampetra fluviatilis* (Linnaeus) of Europe). J. Fish. Res. Bd. Can. 15:47–77.

Vladykov, V. D., and E. Kott.

1979. A new parasitic species of the Holarctic lamprey genus *Entosphenus* Gill, 1862 (Petromyzontidae) from Klamath River, in California and Oregon. Can. J. Zool. 57:808–823.

Vogt, K. D.

1987. Malacocottus kincaidi Gilbert et Thompson: a south central Alaskan species? Japan. J. Ichthyol. 34:239–240.

Volpe, J. P., E. B. Taylor, D. W. Rimmer, and B. W. Glickman. 2000. Evidence of natural reproduction of aquacultureescaped Atlantic salmon in a coastal British Columbia river. Conserv. Biol. 14:899–903.

Waknitz, F. W., T. J. Tynan, C. E. Nash, R. N. Iwamoto, and L. G. Rutter.

2002. Review of potential impacts of Atlantic salmon culture on Puget Sound Chinook salmon and Hood Ca-

nal summer-run chum salmon evolutionarily significant units. NOAA Tech. Memo. NMFS-NWFSC-53, 83 p.

Walbaum, J. J.

1792. Petri Artedi Sueci Genera piscium in quibus systema totum ichthyologiae proponitur cum classibus, ordinibus, generum characteribus, speeierum differentiis, observationibus plurimis. Redactis speciebus 242 ad genera 52. Ichthyologiae, Pars III. Emendata et aucta a lohanne lulio Walbaum. Impensis Ant. Ferdin. Roese, Grypeswaldiae, 723 p., 3 pls.

Waldichuk, M.

1957. Physical oceanography of the Strait of Georgia, British Columbia. J. Fish. Res. Bd. Can. 14:321–486.

Walford, L. A.

1931. Handbook of common commercial and game fishes of California. Div. Fish Game California, Fish. Bull. 28:1–181.

Walker, E. T.

1953. Records of uncommon fishes from Puget Sound. Copeia 1953:239.

Walker, H. J., Jr., and R. H. Rosenblatt.

1988. Pacific toadfishes of the genus *Porichthys* (Batrachoididae), with descriptions of three new species. Copeia 1988:887–904.

Wang, J. C. S.

1986. Fishes of the Sacramento-San Joaquin Estuary and adjacent waters, California: a guide to the early life histories. Interagency Ecological Program Tech. Rep. 9, 800 p.

Ward, D. L., B. J. Clemens, D. Clugston, A. D. Jackson, M. L. Moser, C. Peery, and D. P. Statler.

2012. Translocating adult Pacific lamprey within the Columbia River Basin: state of the science. Fisheries 37:351–361.

Welander, A. D.

1940. Notes on the dissemination of shad, *Alosa sapidissima* (Wilson), along the Pacific Coast of North America. Copeia 1940:221–223.

Weng, K. C., P. C. Castilho, J. M. Morrissette, A. M. Landeira-Fernandez, D. B. Holts, R. J. Schallert, K. J. Goldman, and B. A. Block.

2005. Satellite tagging and cardiac physiology reveal niche expansion in salmon sharks. Science 310:104–106. Weng, K. C., D. G. Foley, J. E. Ganong, C. Perle, G. L. Shillinger, and B. A. Block.

2008. Migration of an upper trophic level predator between distant ecoregions. Mar. Ecol. Prog. Ser. 372:253–264.

Whiteaves, J. F.

1887. On some marine invertebrata dredged or otherwise collected by Dr. G. M. Dawson, in 1885, in the northern part of the Strait of Georgia, etc. Trans. Roy. Soc. Can. 4:135.

Whitehead, P. J. P.

1985. Clupeoid fishes of the world (suborder Clupeoidei), an annotated and illustrated catalogue of the herrings, sardines, pilchards, sprats, shads, anchovies, and wolfherrings. Part 1. Chirocentridae, Clupeidae, and Pristigasteridae. FAO Fisheries Synopsis No. 125, 7:1–303.

1988. Clupeoid fishes of the world (suborder Clupeoidei), an annotated and illustrated catalogue of the herrings, sardines, pilchards, sprats, shads, anchovies, and wolf-

herrings. Part 2. Engraulidae. FAO Fisheries Synopsis No. 125, 7:305-579.

Wilby, G. V.

1936. A second record of the cottoid fish *Asemichthys taylori* Gilbert. Copeia 1936:117.

Wilimovsky, N. J.

1954. List of the fishes of Alaska. Stanf. Ichthyol. Bull. 4:279-294.

1956. A new name, *Lumpenus sagitta*, to replace *Lumpenus gracilis* (Ayres), for a northern Blennioid fish (family Stichaeidae). Stanf. Ichthyol. Bull. 7:23–24.

1964. Inshore fish fauna of the Aleutian Archipelago. Proc. Alaska Sci. Conf. 14:172–190.

Wilkie, D. W.

1963. Occurrence of the longfin sculpin, *Jordania zonope* Starks 1895, in British Columbia. Copeia 1963:588–590.

Wilkins, M. E.

1986. Development and evaluation of methodologies for assessing and monitoring the abundance of widow rockfish, *Sebastes entomelas*. Fish. Bull. 84:287–310.

Williams, G. D., P. S. Levin, and W. A. Palsson.

2010. Rockfish in Puget Sound: an ecological history of exploitation. Mar. Policy 34:1010–1020.

Willis, J. M., W. G. Pearcy, and N. V. Parin.

1988. Zoogeography of midwater fishes in the Subarctic Pacific. Bull. Ocean Res. Inst., Univ. Tokyo 26:79-142.

Wilson, A.

1811. *Clupea*. The cyclopedic; or, Universal dictionary of arts, sciences, and letters, vol. 9, unpaged [see footnotes in Jordan and Evermann, 1896:426, 428].

Wippelhauser, G. S., M. J. Miller, and J. D. McCleave.

1996. Evidence of spawning and the larval distributions of snipe eels (family Nemichthyidae) in the Sargasso Sea. Bull. Mar. Sci. 59:298–309.

Wismer, N. M., and J. H. Swanson.

1935. A study of the communities of a restricted area of soft bottom in San Juan Channel. *In* Some marine biotic

communities of the Pacific Coast of North America, pt. 2, p. 333–354. Ecol. Monogr. 5.

Wisner, R. L.

1976. The taxonomy and distribution of lanternfishes (family Myctophidae) of the eastern Pacific Ocean. NORDA Rep. 3, NORDA, Bay St. Louis, MS, 229 p.

Wisner, R. L., and C. B. McMillan.

1990. Three new species of hagfishes, genus *Eptatretus* (Cyclostomata, Myxinidae), from the Pacific Coast of North America, with new data on *E. deani* and *E. stoutii*. Fish. Bull. 88:787–804.

Wonham, M. J., J. T. Carlton, G. M. Ruiz, and L. D. Smith. 2000. Fish and ships: relating dispersal frequency to success in biological invasions. Mar. Biol. 136:1111–1121.

Wydoski, R. S., and R. R. Whitney.

2003. Inland fishes of Washington. Second edition, revised and expanded. Univ. Washington Press, Seattle, 322 p.

Yabe, M., S. Maruyama, and K. Amaoka.

1983. First records of five cottid fishes and a psychrolutid fish from Japan. Japan. J. Ichthyol. 29:456–464.

Yano, K., J. D. Stevens, and L. J. V. Compagno.

2004. A review of the systematics of the sleeper shark genus *Somniosus*, with redescriptions of *Somniosus* (*Somniosus*) antarcticus and *Somniosus* (*Rhinoscymnus*) longus (Squaliformes: Somniosidae). Ichthyol. Res. 51:360–373.

Yoshita, Y., Y. Yamanoue, K. Sagara, M. Nishibori, H. Kuniyoshi, T. Umino, Y. Sakai, H. Hashimoto, and K. Gushima.

2009. Phylogenetic relationship of two *Mola* sunfishes (Tetraodontiformes: Molidae) occurring around the coast of Japan, with notes on their geographical distribution and morphological characteristics. Ichthyol. Res. 56:232–244.

Yoshiyama, R. M.

1981. Distribution and abundance patterns of rocky intertidal fishes in central California. Envir. Biol. Fish. 6:315–332.

INDEX TO COMMON AND SCIENTIFIC NAMES

A	armatus, Leptocottus 43
	Arrow goby 66
acanthias, Squalus 16	Arrowtooth flounder 68
accipenserinus, Podothecus 49	Artedius corallinus 4, 38, 72
acipenserinus, Agonus 49	fenestralis 38
Acipenser medirostris 18	harringtoni 38,72
mikadoi 18	lateralis 38
transmontanus 18, fig. 3C	meanyi 44
aculeatus, Gasterosteus 29	notospilotus 38
acuticeps, Clinocottus 39	Ascelichthys rhodorus 38
adiastolus, Liparis 54	Asemichthys taylori 39
aenigmaticus, Icosteus 65	asper, Cottus 4, 40
aggregata, Cymatogaster 56, 73	aspera, Limanda 4, 69
aggregatum, Ditrema 73	asprellus, Radulinus 44
Agonopsis emmelane 46	Asterotheca alascana 46
vulsa 46	infraspinata 48
Agonus acipenserinus 49	pentacantha 48
alascana, Asterotheca 46	Atheresthes stomias 68
alascanus, Bathyagonus 46	Atlantic salmon 22, 23
Sebastolobus 36	atlanticus, Benthodesmus 67
Alaska skate 17, 72	Atractoscion nobilis 55
Alepidosaurus borealis 24	atricaudus, Symphurus 4, 72
Alepisaurus ferox 24	atropurpureus, Xiphister 62
aleutensis, Cryptacanthodes 62	Aulorhynchus flavidus 29
Lyconectes 62	auriculatus, Sebastes 30, fig. 4B
aleutianus, Sebastes 29, 30	ayresii, Lampetra 12
aleuticus, Cottus 4, 40	
Alligatorfish, smooth 46	В
Allolumpenus hypochromus 61	5
Allosmerus elongatus 20	babcocki, Sebastes 30
Alopias vulpinus 13	barbata, Pallasina 49
Alosa sapidissima 19	Barracuda, Pacific 66
altivelis, Trachipterus 26	Barracudina, white 24
alutus, Sebastes 30	Basking shark 13
American shad 19	Bass, striped 55
Ammodytes hexapterus 65	Bathyagonus alascanus 46
personatus 65	infraspinatus 46
Anarrhichthys ocellatus 64	nigripinnis 48
Anchovy, northern 19	pentacanthus 48
Anoplagonus inermis 46	Bathyraja interrupta 4, 17
Anoplarchus insignis 59, fig. 9A	kincaidii 17
purpurescens 59	parmifera 17, 72
Anoplopoma fimbria 36	Bay goby 66
Apodichthys flavidus 63	Bay pipefish 29
fucorum 63	Benthodesmus atlanticus 67
Apristurus brunneus 15	pacificus 67
Aprodon cortezianus 58	simonyi 67
Arctic sand lance 65	tenuis 67
Arctozenus risso 24	Bering eelpout 58
argentea, Sphyraena 66	skate 17
argenteum, Hyperprosopon 4, 57, 72, 73	snailfish 72
Argyropelecus sladeni 4, 23	beringi, Lycodes 4, 58, 72

beringianus, Cyclogaster 72 Liparis 4, 54, 72	headlightfish 24 lizardfish 24
Polypera 72	skate 17
Beringraja binoculata 17	tonguefish 72
Big skate 17	californica, Squatina 16
Bigeye poacher 48	Torpedo 17
Bigfin eelpout 58	californiense, Myctophum 25
bilineata, Lepidopsetta 69, fig. 10A	californiensis, Symbolophorus 25
binoculata, Beringraja 17	callyodon, Liparis 51
Raja 72	Canary rockfish 33
bison, Enophrys 40	Capelin 20
Black eelpout 72	Careproctus melanurus 51, fig. 8A
prickleback 62	Carp, common 19, 20
rockfish 32	carpio, Cyprinus 4, 19
Blackbelly eelpout 58	caurinus, Sebastes 30
Blackeye goby 66, fig. 9D	cepedianus, Notorynchus 16
Blackfin poacher 48	cerdale, Scytalina 64
sculpin 50	Cetorhinus maximus 13
Blacktail snailfish 51, fig. 8A	
	chalcogrammus, Gadus 26
Blacktip poacher 50	Chauliodus macouni 4, 23
Blepsias cirrhosus 45	Chilara tanlari 4.27
Blue lanternfish 25 rockfish 33	Chilara taylori 4, 27
	chiliensis, Sarda 67 China rockfish 33
shark 15	
Bluebarred prickleback 61, fig. 9C	Chinook salmon 22, 24, 25
Bluespotted poacher 50	Chirolophis decoratus 59, fig. 9B
Bluntnose sixgill shark 15	nugator 59
Bocaccio 33	Chirolophis polyactocephalus 59
boleoides, Radulinus 44	chirus, Phytichthys 61
Bonyhead sculpin 38	Chitonotus pugetensis 39
Bonito, Pacific 67	Chum salmon 22
borealis, Alepidosaurus 24	cirrhosus, Blepsias 45
Icelinus 40	Citharichthys sordidus 68
Bothragonus swanii 48	stigmaeus 68
Brachyistius frenatus 56	clarkii, Oncorhynchus 21
Brama japonica 55	Salmo 21
brevipes, Lycodes 58	clemensi, Pholis 63
brevispinis, Sebastes 30	Clevelandia ios 66
Broadnose sevengill shark 16	Clingfish, northern 66
Brosmophycis marginata 27, fig. 4A	Clinocottus acuticeps 39
Brotula, red 27, fig. 4A	embryum 39
Brown cat shark 15	globiceps 39
Irish lord 40	clitella, Lumpenopsis 61
rockfish 30, fig. 4B	Clupea pallasii 19
brunneus, Apristurus 15	C-O sole 71
Buffalo sculpin 40	Coastrange sculpin 40
Bull trout 23	Cockscomb, high 59
burchami, Icelinus 41	slender 59, fig. 9A
Butter sole 69	Cod, Pacific 26
	coenosus, Pleuronichthys 71
C	Coho salmon 22
	colliei, Hydrolagus 13, fig. 3A
Cabezon 44, 45	Cololabis saira 27
Calico sculpin 39	Combfish, longspine 37
California flashlightfish 25	Common carp 19, 20

thresher shark 13	E
confluentus, Salvelinus 4, 23	
Copper rockfish 30	Eel, slender snipe 18
Coralline sculpin 38, 72	wolf- 64
corallinus, Artedius 4, 38, 72	Eelpout, Bering 58
cortezianus, Aprodon 58	bigfin 58
Lycodes 4, 58	blackbelly 58
coruscans, Paralepis 24	pallid 57
Notolepis 24	shortfin 58
Coryphopterus nicholsi 66	smallhead 57
Cottus aleuticus 4, 40	wattled 58
asper 4, 40	elassodon, Hippoglossoides 68
crameri, Sebastes 31	Electric ray, Pacific 17
crenularis, Tarletonbeania 25	ellipticum, Hyperprosopon 57
Crescent gunnel 63, 64	elongatus, Allosmerus 20
Croaker, white 55	Ophiodon 37
crockeri, Protomyctophum 4, 25	Sebastes 31
Cryptacanthodes aleutensis 62	Embiotoca lateralis 56, fig. 8B
giganteus 62	embryum, Clinocottus 39
Curlfin sole 71	emmelane, Agonopsis 46
Cusk-eel, spotted 27	emphaeus, Sebastes 31
Cutthroat trout 21	English sole 4, 69, 71
cyclopus, Liparis 53	Engraulis mordax 19
Cymatogaster aggregata 56,73	Enophrys bison 40
Cyprinodon variegatus 27	entomelas, Sebastes 31
Cyprinus carpio 4, 19	Entosphenus tridentatus 12
	Eopsetta jordani 68
D	Eptatretus stoutii 4, 12
D	Eptatretus stoutii 4, 12 Eulachon 21
Damalichthys vacca 56	Eulachon 21 Eumicrotremus orbis 51
Damalichthys vacca 56 Darkblotched rockfish 31	Eulachon 21 Eumicrotremus orbis 51 evides, Plectobranchus 61, fig. 9C
Damalichthys vacca 56 Darkblotched rockfish 31 Darkfin sculpin 50	Eulachon 21 Eumicrotremus orbis 51
Damalichthys vacca 56 Darkblotched rockfish 31 Darkfin sculpin 50 Darter sculpin 44	Eulachon 21 Eumicrotremus orbis 51 evides, Plectobranchus 61, fig. 9C
Damalichthys vacca 56 Darkblotched rockfish 31 Darkfin sculpin 50 Darter sculpin 44 Dasycottus setiger 50	Eulachon 21 Eumicrotremus orbis 51 evides, Plectobranchus 61, fig. 9C exilis, Lyopsetta 69
Damalichthys vacca 56 Darkblotched rockfish 31 Darkfin sculpin 50 Darter sculpin 44 Dasycottus setiger 50 Daubed shanny 59	Eulachon 21 Eumicrotremus orbis 51 evides, Plectobranchus 61, fig. 9C exilis, Lyopsetta 69
Damalichthys vacca 56 Darkblotched rockfish 31 Darkfin sculpin 50 Darter sculpin 44 Dasycottus setiger 50 Daubed shanny 59 decagrammus, Hexagrammos 36, fig. 5B	Eulachon 21 Eumicrotremus orbis 51 evides, Plectobranchus 61, fig. 9C exilis, Lyopsetta 69 F fenestralis, Artedius 38
Damalichthys vacca 56 Darkblotched rockfish 31 Darkfin sculpin 50 Darter sculpin 44 Dasycottus setiger 50 Daubed shanny 59 decagrammus, Hexagrammos 36, fig. 5B Decorated warbonnet 59, fig. 9B	Eulachon 21 Eumicrotremus orbis 51 evides, Plectobranchus 61, fig. 9C exilis, Lyopsetta 69 F fenestralis, Artedius 38 ferox, Alepisaurus 24
Damalichthys vacca 56 Darkblotched rockfish 31 Darkfin sculpin 50 Darter sculpin 44 Dasycottus setiger 50 Daubed shanny 59 decagrammus, Hexagrammos 36, fig. 5B Decorated warbonnet 59, fig. 9B decoratus, Chirolophis 59, fig. 9B	Eulachon 21 Eumicrotremus orbis 51 evides, Plectobranchus 61, fig. 9C exilis, Lyopsetta 69 F fenestralis, Artedius 38 ferox, Alepisaurus 24 filamentosus, Icelinus 41
Damalichthys vacca 56 Darkblotched rockfish 31 Darkfin sculpin 50 Darter sculpin 44 Dasycottus setiger 50 Daubed shanny 59 decagrammus, Hexagrammos 36, fig. 5B Decorated warbonnet 59, fig. 9B decoratus, Chirolophis 59, fig. 9B decurrens, Pleuronichthys 4, 71	Eulachon 21 Eumicrotremus orbis 51 evides, Plectobranchus 61, fig. 9C exilis, Lyopsetta 69 F fenestralis, Artedius 38 ferox, Alepisaurus 24 filamentosus, Icelinus 41 fimbria, Anoplopoma 36
Damalichthys vacca 56 Darkblotched rockfish 31 Darkfin sculpin 50 Darter sculpin 44 Dasycottus setiger 50 Daubed shanny 59 decagrammus, Hexagrammos 36, fig. 5B Decorated warbonnet 59, fig. 9B decoratus, Chirolophis 59, fig. 9B decurrens, Pleuronichthys 4, 71 Delolepis gigantea 63	Eulachon 21 Eumicrotremus orbis 51 evides, Plectobranchus 61, fig. 9C exilis, Lyopsetta 69 F fenestralis, Artedius 38 ferox, Alepisaurus 24 filamentosus, Icelinus 41 fimbria, Anoplopoma 36 fimbriatus, Icelinus 4, 41
Damalichthys vacca 56 Darkblotched rockfish 31 Darkfin sculpin 50 Darter sculpin 44 Dasycottus setiger 50 Daubed shanny 59 decagrammus, Hexagrammos 36, fig. 5B Decorated warbonnet 59, fig. 9B decoratus, Chirolophis 59, fig. 9B decurrens, Pleuronichthys 4, 71 Delolepis gigantea 63 dennyi, Liparis 53	Eulachon 21 Eumicrotremus orbis 51 evides, Plectobranchus 61, fig. 9C exilis, Lyopsetta 69 F fenestralis, Artedius 38 ferox, Alepisaurus 24 filamentosus, Icelinus 41 fimbria, Anoplopoma 36 fimbriatus, Icelinus 4, 41 Flashlightfish, California 25
Damalichthys vacca 56 Darkblotched rockfish 31 Darkfin sculpin 50 Darter sculpin 44 Dasycottus setiger 50 Daubed shanny 59 decagrammus, Hexagrammos 36, fig. 5B Decorated warbonnet 59, fig. 9B decoratus, Chirolophis 59, fig. 9B decurrens, Pleuronichthys 4, 71 Delolepis gigantea 63 dennyi, Liparis 53 diaconus, Sebastes 33	Eulachon 21 Eumicrotremus orbis 51 evides, Plectobranchus 61, fig. 9C exilis, Lyopsetta 69 F fenestralis, Artedius 38 ferox, Alepisaurus 24 filamentosus, Icelinus 41 fimbria, Anoplopoma 36 fimbriatus, Icelinus 4, 41 Flashlightfish, California 25 northern 25
Damalichthys vacca 56 Darkblotched rockfish 31 Darkfin sculpin 50 Darter sculpin 44 Dasycottus setiger 50 Daubed shanny 59 decagrammus, Hexagrammos 36, fig. 5B Decorated warbonnet 59, fig. 9B decoratus, Chirolophis 59, fig. 9B decurrens, Pleuronichthys 4, 71 Delolepis gigantea 63 dennyi, Liparis 53 diaconus, Sebastes 33 Diaphus theta 24	Eulachon 21 Eumicrotremus orbis 51 evides, Plectobranchus 61, fig. 9C exilis, Lyopsetta 69 F fenestralis, Artedius 38 ferox, Alepisaurus 24 filamentosus, Icelinus 41 fimbria, Anoplopoma 36 fimbriatus, Icelinus 4, 41 Flashlightfish, California 25 northern 25 Flathead sole 68
Damalichthys vacca 56 Darkblotched rockfish 31 Darkfin sculpin 50 Darter sculpin 44 Dasycottus setiger 50 Daubed shanny 59 decagrammus, Hexagrammos 36, fig. 5B Decorated warbonnet 59, fig. 9B decoratus, Chirolophis 59, fig. 9B decurrens, Pleuronichthys 4, 71 Delolepis gigantea 63 dennyi, Liparis 53 diaconus, Sebastes 33 Diaphus theta 24 diapterus, Lycodes 4, 58, 72	Eulachon 21 Eumicrotremus orbis 51 evides, Plectobranchus 61, fig. 9C exilis, Lyopsetta 69 F fenestralis, Artedius 38 ferox, Alepisaurus 24 filamentosus, Icelinus 41 fimbria, Anoplopoma 36 fimbriatus, Icelinus 4, 41 Flashlightfish, California 25 northern 25 Flathead sole 68 flavidus, Apodichthys 63
Damalichthys vacca 56 Darkblotched rockfish 31 Darkfin sculpin 50 Darter sculpin 44 Dasycottus setiger 50 Daubed shanny 59 decagrammus, Hexagrammos 36, fig. 5B Decorated warbonnet 59, fig. 9B decoratus, Chirolophis 59, fig. 9B decurrens, Pleuronichthys 4, 71 Delolepis gigantea 63 dennyi, Liparis 53 diaconus, Sebastes 33 Diaphus theta 24 diapterus, Lycodes 4, 58, 72 diploproa, Sebastes 31	Eulachon 21 Eumicrotremus orbis 51 evides, Plectobranchus 61, fig. 9C exilis, Lyopsetta 69 F fenestralis, Artedius 38 ferox, Alepisaurus 24 filamentosus, Icelinus 41 fimbria, Anoplopoma 36 fimbriatus, Icelinus 4, 41 Flashlightfish, California 25 northern 25 Flathead sole 68 flavidus, Apodichthys 63 Aulorhynchus 29
Damalichthys vacca 56 Darkblotched rockfish 31 Darkfin sculpin 50 Darter sculpin 44 Dasycottus setiger 50 Daubed shanny 59 decagrammus, Hexagrammos 36, fig. 5B Decorated warbonnet 59, fig. 9B decoratus, Chirolophis 59, fig. 9B decurrens, Pleuronichthys 4, 71 Delolepis gigantea 63 dennyi, Liparis 53 diaconus, Sebastes 33 Diaphus theta 24 diapterus, Lycodes 4, 58, 72 diploproa, Sebastes 31 Ditrema aggregatum 73	Eulachon 21 Eumicrotremus orbis 51 evides, Plectobranchus 61, fig. 9C exilis, Lyopsetta 69 F fenestralis, Artedius 38 ferox, Alepisaurus 24 filamentosus, Icelinus 41 fimbria, Anoplopoma 36 fimbriatus, Icelinus 4, 41 Flashlightfish, California 25 northern 25 Flathead sole 68 flavidus, Apodichthys 63 Aulorhynchus 29 Sebastes 32
Damalichthys vacca 56 Darkblotched rockfish 31 Darkfin sculpin 50 Darter sculpin 44 Dasycottus setiger 50 Daubed shanny 59 decagrammus, Hexagrammos 36, fig. 5B Decorated warbonnet 59, fig. 9B decoratus, Chirolophis 59, fig. 9B decurrens, Pleuronichthys 4, 71 Delolepis gigantea 63 dennyi, Liparis 53 diaconus, Sebastes 33 Diaphus theta 24 diapterus, Lycodes 4, 58, 72 diploproa, Sebastes 31 Ditrema aggregatum 73 ditropis, Lamna 14, 15, fig. 3B	Eulachon 21 Eumicrotremus orbis 51 evides, Plectobranchus 61, fig. 9C exilis, Lyopsetta 69 F fenestralis, Artedius 38 ferox, Alepisaurus 24 filamentosus, Icelinus 41 fimbria, Anoplopoma 36 fimbriatus, Icelinus 4, 41 Flashlightfish, California 25 northern 25 Flathead sole 68 flavidus, Apodichthys 63 Aulorhynchus 29 Sebastes 32 florae, Liparis 53
Damalichthys vacca 56 Darkblotched rockfish 31 Darkfin sculpin 50 Darter sculpin 44 Dasycottus setiger 50 Daubed shanny 59 decagrammus, Hexagrammos 36, fig. 5B Decorated warbonnet 59, fig. 9B decoratus, Chirolophis 59, fig. 9B decurrens, Pleuronichthys 4, 71 Delolepis gigantea 63 dennyi, Liparis 53 diaconus, Sebastes 33 Diaphus theta 24 diapterus, Lycodes 4, 58, 72 diploproa, Sebastes 31 Ditrema aggregatum 73 ditropis, Lamna 14, 15, fig. 3B Dogfish, Pacific spiny 16	Eulachon 21 Eumicrotremus orbis 51 evides, Plectobranchus 61, fig. 9C exilis, Lyopsetta 69 F fenestralis, Artedius 38 ferox, Alepisaurus 24 filamentosus, Icelinus 41 fimbria, Anoplopoma 36 fimbriatus, Icelinus 4, 41 Flashlightfish, California 25 northern 25 Flathead sole 68 flavidus, Apodichthys 63 Aulorhynchus 29 Sebastes 32 florae, Liparis 53 Flounder, arrowtooth 68
Damalichthys vacca 56 Darkblotched rockfish 31 Darkfin sculpin 50 Darter sculpin 44 Dasycottus setiger 50 Daubed shanny 59 decagrammus, Hexagrammos 36, fig. 5B Decorated warbonnet 59, fig. 9B decoratus, Chirolophis 59, fig. 9B decurrens, Pleuronichthys 4, 71 Delolepis gigantea 63 dennyi, Liparis 53 diaconus, Sebastes 33 Diaphus theta 24 diapterus, Lycodes 4, 58, 72 diploproa, Sebastes 31 Ditrema aggregatum 73 ditropis, Lamna 14, 15, fig. 3B Dogfish, Pacific spiny 16 Dolly Varden 23	Eulachon 21 Eumicrotremus orbis 51 evides, Plectobranchus 61, fig. 9C exilis, Lyopsetta 69 F fenestralis, Artedius 38 ferox, Alepisaurus 24 filamentosus, Icelinus 41 fimbria, Anoplopoma 36 fimbriatus, Icelinus 4, 41 Flashlightfish, California 25 northern 25 Flathead sole 68 flavidus, Apodichthys 63 Aulorhynchus 29 Sebastes 32 florae, Liparis 53 Flounder, arrowtooth 68 starry 4, 69, 71, fig. 10B
Damalichthys vacca 56 Darkblotched rockfish 31 Darkfin sculpin 50 Darter sculpin 44 Dasycottus setiger 50 Daubed shanny 59 decagrammus, Hexagrammos 36, fig. 5B Decorated warbonnet 59, fig. 9B decoratus, Chirolophis 59, fig. 9B decurrens, Pleuronichthys 4, 71 Delolepis gigantea 63 dennyi, Liparis 53 diaconus, Sebastes 33 Diaphus theta 24 diapterus, Lycodes 4, 58, 72 diploproa, Sebastes 31 Ditrema aggregatum 73 ditropis, Lamna 14, 15, fig. 3B Dogfish, Pacific spiny 16 Dolly Varden 23 Dover sole 71	Eulachon 21 Eumicrotremus orbis 51 evides, Plectobranchus 61, fig. 9C exilis, Lyopsetta 69 F fenestralis, Artedius 38 ferox, Alepisaurus 24 filamentosus, Icelinus 41 fimbria, Anoplopoma 36 fimbriatus, Icelinus 4, 41 Flashlightfish, California 25 northern 25 Flathead sole 68 flavidus, Apodichthys 63 Aulorhynchus 29 Sebastes 32 florae, Liparis 53 Flounder, arrowtooth 68 starry 4, 69, 71, fig. 10B Fluffy sculpin 43, fig. 6B
Damalichthys vacca 56 Darkblotched rockfish 31 Darkfin sculpin 50 Darter sculpin 44 Dasycottus setiger 50 Daubed shanny 59 decagrammus, Hexagrammos 36, fig. 5B Decorated warbonnet 59, fig. 9B decoratus, Chirolophis 59, fig. 9B decurrens, Pleuronichthys 4, 71 Delolepis gigantea 63 dennyi, Liparis 53 diaconus, Sebastes 33 Diaphus theta 24 diapterus, Lycodes 4, 58, 72 diploproa, Sebastes 31 Ditrema aggregatum 73 ditropis, Lamna 14, 15, fig. 3B Dogfish, Pacific spiny 16 Dolly Varden 23 Dover sole 71 Dragon poacher 49	Eulachon 21 Eumicrotremus orbis 51 evides, Plectobranchus 61, fig. 9C exilis, Lyopsetta 69 F fenestralis, Artedius 38 ferox, Alepisaurus 24 filamentosus, Icelinus 41 fimbria, Anoplopoma 36 fimbriatus, Icelinus 4, 41 Flashlightfish, California 25 northern 25 Flathead sole 68 flavidus, Apodichthys 63 Aulorhynchus 29 Sebastes 32 florae, Liparis 53 Flounder, arrowtooth 68 starry 4, 69, 71, fig. 10B Fluffy sculpin 43, fig. 6B Forkline sole 4, 5, 69, 72
Damalichthys vacca 56 Darkblotched rockfish 31 Darkfin sculpin 50 Darter sculpin 44 Dasycottus setiger 50 Daubed shanny 59 decagrammus, Hexagrammos 36, fig. 5B Decorated warbonnet 59, fig. 9B decoratus, Chirolophis 59, fig. 9B decurrens, Pleuronichthys 4, 71 Delolepis gigantea 63 dennyi, Liparis 53 diaconus, Sebastes 33 Diaphus theta 24 diapterus, Lycodes 4, 58, 72 diploproa, Sebastes 31 Ditrema aggregatum 73 ditropis, Lamna 14, 15, fig. 3B Dogfish, Pacific spiny 16 Dolly Varden 23 Dover sole 71 Dragon poacher 49 Dusky sculpin 41	Eulachon 21 Eumicrotremus orbis 51 evides, Plectobranchus 61, fig. 9C exilis, Lyopsetta 69 F fenestralis, Artedius 38 ferox, Alepisaurus 24 filamentosus, Icelinus 41 fimbria, Anoplopoma 36 fimbriatus, Icelinus 4, 41 Flashlightfish, California 25 northern 25 Flathead sole 68 flavidus, Apodichthys 63 Aulorhynchus 29 Sebastes 32 florae, Liparis 53 Flounder, arrowtooth 68 starry 4, 69, 71, fig. 10B Fluffy sculpin 43, fig. 6B Forkline sole 4, 5, 69, 72 Fourhorn poacher 49, fig. 7B
Damalichthys vacca 56 Darkblotched rockfish 31 Darkfin sculpin 50 Darter sculpin 44 Dasycottus setiger 50 Daubed shanny 59 decagrammus, Hexagrammos 36, fig. 5B Decorated warbonnet 59, fig. 9B decoratus, Chirolophis 59, fig. 9B decurrens, Pleuronichthys 4, 71 Delolepis gigantea 63 dennyi, Liparis 53 diaconus, Sebastes 33 Diaphus theta 24 diapterus, Lycodes 4, 58, 72 diploproa, Sebastes 31 Ditrema aggregatum 73 ditropis, Lamna 14, 15, fig. 3B Dogfish, Pacific spiny 16 Dolly Varden 23 Dover sole 71 Dragon poacher 49	Eulachon 21 Eumicrotremus orbis 51 evides, Plectobranchus 61, fig. 9C exilis, Lyopsetta 69 F fenestralis, Artedius 38 ferox, Alepisaurus 24 filamentosus, Icelinus 41 fimbria, Anoplopoma 36 fimbriatus, Icelinus 4, 41 Flashlightfish, California 25 northern 25 Flathead sole 68 flavidus, Apodichthys 63 Aulorhynchus 29 Sebastes 32 florae, Liparis 53 Flounder, arrowtooth 68 starry 4, 69, 71, fig. 10B Fluffy sculpin 43, fig. 6B Forkline sole 4, 5, 69, 72 Fourhorn poacher 49, fig. 7B frenatus, Brachyistius 56
Damalichthys vacca 56 Darkblotched rockfish 31 Darkfin sculpin 50 Darter sculpin 44 Dasycottus setiger 50 Daubed shanny 59 decagrammus, Hexagrammos 36, fig. 5B Decorated warbonnet 59, fig. 9B decoratus, Chirolophis 59, fig. 9B decurrens, Pleuronichthys 4, 71 Delolepis gigantea 63 dennyi, Liparis 53 diaconus, Sebastes 33 Diaphus theta 24 diapterus, Lycodes 4, 58, 72 diploproa, Sebastes 31 Ditrema aggregatum 73 ditropis, Lamna 14, 15, fig. 3B Dogfish, Pacific spiny 16 Dolly Varden 23 Dover sole 71 Dragon poacher 49 Dusky sculpin 41	Eulachon 21 Eumicrotremus orbis 51 evides, Plectobranchus 61, fig. 9C exilis, Lyopsetta 69 F fenestralis, Artedius 38 ferox, Alepisaurus 24 filamentosus, Icelinus 41 fimbria, Anoplopoma 36 fimbriatus, Icelinus 4, 41 Flashlightfish, California 25 northern 25 Flathead sole 68 flavidus, Apodichthys 63 Aulorhynchus 29 Sebastes 32 florae, Liparis 53 Flounder, arrowtooth 68 starry 4, 69, 71, fig. 10B Fluffy sculpin 43, fig. 6B Forkline sole 4, 5, 69, 72 Fourhorn poacher 49, fig. 7B

(TI 11: 1 C 1 C 1:6 : 24
fucensis, Liparis 53	Headlightfish, California 24
fucorum, Apodichthys 63	helvomaculatus, Sebastes 32
Xererpes 63	Hemilepidotus hemilepidotus 40
furcatus, Phanerodon 57	spinosus 40
	Herring, Pacific 19
G	Hexagrammos decagrammus 36, fig. 5B lagocephalus 36
Gadus chalcogrammus 26	stelleri 37
macrocephalus 26	Hexanchus griseus 15
gairdneri, Salmo 22	hexapterus, Ammodytes 65
Gasterosteus aculeatus 29	High cockscomb 59
Genyonemus lineatus 55	Hippoglossoides elassodon 68
Giant wrymouth 63	Hippoglossus stenolepis 68
gigantea, Delolepis 63	hopliticus, Paricelinus 4, 44
giganteus, Cryptacanthodes 63	Hydrolagus colliei 13, fig. 3A
Gilbertidia sigalutes 51	Hyperprosopon argenteum 4, 57, 72, 73
gilli, Synchirus 45	ellipticum 57
glauca, Prionace 15	hypochroma, Lumpenopsis 4, 61
globiceps, Clinocottus 39	hypochromus, Allolumpenus 61
Glyptocephalus zachirus 68	Hypomesus pretiosus 20
Gobiesox maeandricus 66	Hypsagonus quadricornis 49, fig. 7B
Goby, arrow 66	Trypsugonus quauticorius +7, fig. 7 B
bay 66	
blackeye 66, fig. 9D	I
	Icelinus borealis 40
goodei, Ptilichthys 64	
gorbuscha, Oncorhynchus 21	burchami 41
Graveldiver 64	filamentosus 41
Gray starsnout 46	fimbriatus 4, 41
Great sculpin 43	tenuis 41
Green sturgeon 18	Icosteus aenigmaticus 65
greeni, Liparis 53, 72	inermis, Anoplagonus 46
Polypera 54	infraspinata, Asterotheca 48
Greenling, kelp 36, fig. 5B	infraspinatus, Bathyagonus 46
painted 37, fig. 5C	Inopsetta ischyra 4
rock 36	inornata, Raja 4, 17
whitespotted 37, 66	insignis, Anoplarchus 59, fig. 9A
Greenstriped rockfish 31	interrupta, Bathyraja 4, 17
griseus, Hexanchus 15	ios, Clevelandia 66
Grunt sculpin 37	Irish lord, brown 40
Gunnel, crescent 63, 64	red 40
longfin 63	ischyra, Inopsetta 4
penpoint 63	isolepis, Isopsetta 69
red 64	Isopsetta isolepis 69
rockweed 63	
saddleback 64	1
guttatus, Lampris 4, 26	J
•	Jack mackerel 55
	japonica, Brama 55
Н	Percis 49
Hagfish, Pacific 12	japonicus, Scomber 67
Hake, Pacific 26	jordani, Eopsetta 68
Halfbanded rockfish 34, fig. 5A	Ronquilus 57, fig. 8C
Halibut, Pacific 68	Jordania zonope 41, fig. 6A
harringtoni, Artedius 38, 72	,
-	

Hatchetfish, lowcrest 23

К	Lobefin snailfish 53 Longfin gunnel 63
Kelp greenling 36, fig. 5B	sculpin 41, fig. 6A
perch 56	smelt 21
pipefish 29	longirostris, Lumpenella 4, 61
keta, Oncorhynchus 22	Longnose lancetfish 24
kincaidi, Malacocottus 50	skate 17
kincaidii, Bathyraja 17	Longsnout prickleback 61
King-of-the-salmon 26	Longspine combfish 37
kisutch, Oncorhynchus 22	Lowcrest hatchetfish 23
	lucioceps, Synodus 24
L	Lumpenella longirostris 4, 61
1 . Pl 1: (2	Lumpenopsis clitella 61
laeta, Pholis 63	Hypochroma 4, 61
lagocephalus, Hexagrammos 36	Lumpenus maculatus 61
Lamna ditropis 13, 15, fig. 3B	sagitta 61
Lampetra ayresii 12	Lumpsucker, Pacific spiny 51
Lampfish, northern 25	Lycodapus mandibularis 57
pinpoint 24	parviceps 4, 57
Lamprey, Pacific 12	Lycodes beringi 4, 58, 72
western river 12	brevipes 58
Lampris guttatus 4, 26	cortezianus 4,58
Lancetfish, longnose 24	diapterus 4, 58, 72
Lanternfish, blue 25 lateralis, Artedius 38	pacificus 58 palearis 58
	-
Embiotoca 56, fig. 8B latifrons, Xeneretmus 50	Lycodopsis pacificus 58 Lyconectes aleutensis 62
latifrons, Xeneretmus 50 latipinnis, Zaniolepis 37	Lyopsetta exilis 69
leiops, Xeneretmus 4, 50	Lyopseiia exiiis - 69
Leopard shark 15	
Lepidogobius lepidus 66	M
Lepidopsetta bilineata 69, fig. 10A	macellus, Triglops 45
polyxystra 4,69	Mackerel, jack 55
lepidus, Lepidogobius 66	Pacific chub 67
Leptoclinus maculatus 59	macouni, Chauliodus 4, 23
Leptocottus armatus 43	macrocephalus, Gadus 26
leptorhynchus, Syngnathus 29	maculatus, Leptoclinus 59
leucopsarus, Stenobrachius 25	Lumpenus 61
Leuroglossus schmidti 4, 20	Notorynchus 16
Limanda aspera 4, 69	maculosus, Oligocottus 43
lineatus, Genyonemus 55	maeandricus, Gobiesox 66
Lingcod 37, 58	Malacocottus kincaidi 50
Liparis adiastolus 54	zonurus 50
beringianus 4, 54, 72	maliger, Sebastes 32
callyodon 51	Mallotus villosus 20
cyclopus 53	malma, Salvelinus 23
dennyi 53	Manacled sculpin 45
florae 53	mandibularis, Lycodapus 57
fucensis 53	Marbled snailfish 53
greeni 53, 72	marginata, Brosmophycis 27, fig. 4A
mucosus 4,54	marmoratus, Scorpaenichthys 44, 45
pulchellus 54	maximus, Cetorhinus 13
rutteri 4, 54	meanyi, Artedius 44
Lipariscus nanus 4, 54	Ruscarius 44
Lizardfish, California 24	medirostris, Acipenser 18

melanops, Sebastes 32	0
melanostictus, Psettichthys 71	
Sebastes 29, 30	Ocean sunfish 72
melanurus, Careproctus 51, fig. 8A	ocellatus, Anarrhichthys 64
Merluccius productus 26	oculofasciatus, Nautichthys 46, fig. 7A
Microgadus proximus 26	Odontopyxis trispinosa 49
Microstomus pacificus 71	Oligocottus maculosus 43
Midshipman, plainfin 27	rimensis 43
mikadoi, Acipenser 18	snyderi 43, fig. 6B
miniatus, Sebastes 32	Oncorhynchus clarkii 21
Minnow, sheepshead 27, 29	gorbuscha 21
Mola mola 72	keta 22
mordax, Engraulis 19	kisutch 22
Morone saxatilis 55	mykiss 22
Mosshead sculpin 39	nerka 22
warbonnet 59	tshawytscha 22
mucosus, Liparis 4, 54	Opah 26
Xiphister 62	Ophiodon elongatus 37
Myctophum californiense 25	orbis, Eumicrotremus 51
mykiss, Oncorhynchus 22	ornata, Pholis 64
Myoxocephalus polyacanthocephalus 43	Oxylebius pictus 37, fig. 5C
mystinus, Sebastes 33	Oxyleolus pictus 37, fig. 3C
myerme, securice 33	P
N	•
Namahaadiina maada 121	Pacific angel shark 16 Pacific barracuda 66
Nannobrachium regale 4, 24 nanus, Lipariscus 4, 54	Bonito 67
Nautichthys oculofasciatus 46, fig. 7A	chub mackerel 67
nebulosus, Sebastes 33	cod 26
Nectoliparis pelagicus 54	electric ray 17
Nemichthys scolopaceus 18	hagfish 12
nerka, Oncorhynchus 22	hake 26
nicholsi, Coryphopterus 66	halibut 68
nicholsii, Rhinogobiops 66, fig. 9D	herring 19
Night smelt 21	lamprey 12
nigripinnis, Bathyagonus 48	ocean perch 30
nigrocinctus, Sebastes 33, fig. 4C	pomfret 55
nobilis, Atractoscion 55	pompano 67
North Pacific frostfish 67	sand lance 65
Northern anchovy 19	sanddab 68
clingfish 66	sandfish 65
flashlightfish 25	sardine 19
lampfish 25	saury 27
rockfish 69	sleeper shark 16
ronquil 57, fig. 8C	spiny lumpsucker 51
sculpin 40	spiny dogfish 16
smoothtongue 20	staghorn sculpin 43
spearnose poacher 46	tomcod 26
notatus, Porichthys 27	viperfish 23
Notolepis coruscans 24	pacificus, Benthodesmus 67
rissoi 24	Lycodes 58
Notorynchus cepedianus 16	Lycodopsis 58
maculatus 16	Microstomus 71
notospilotus, Artedius 38	Somniosus 16
nugator, Chirolophis 59	Thaleichthys 21

Padded sculpin 38	tubenose 49
Painted greenling 37, fig. 5C	warty 48
palearis, Lycodes 58	Podothecus accipenserinus 49
pallasii, Clupea 19 Pallasina barbata 49	politus, Seriphus 4, 56
	Pollock, walleye 26
Pallid eelpout 57	polyacanthocephalus, Myoxocephalus 43
paradoxus, Psychrolutes 51	polyactocephalus, Chirolophis 59
Paralepis coruscans 24	Polypera beringianus 72
Paricelinus hopliticus 4, 44	greeni 54
parmifera, Bathyraja 17, 72	polyxystra, Lepidopsetta 4, 69
Parophrys vetulus 4, 69, 71	Pomfret, Pacific 55
parviceps, Lycodapus 4, 57	Pompano, Pacific 67
paucispinis, Sebastes 33	Porichthys notatus 27
pelagicus, Nectoliparis 54	Poroclinus rothrocki 62
Penpoint gunnel 63	pretiosus, Hypomesus 20
pentacantha, Asterotheca 48	Prickleback, black 62
pentacanthus, Bathyagonus 48	bluebarred 61, fig. 9C
Peprilus simillimus 67	longsnout 61
Perch, kelp 56	ribbon 61
Pacific ocean 30	rock 62
pile 56	snake 61
shiner 56	whitebarred 62
Percis japonica 49	Y- 61
personatus, Ammodytes 65	Pricklebreast poacher 49
Petrale sole 68	Prickly sculpin 40
Phanerodon furcatus 57	Prionace glauca 15
Pholis clemensi 63	productus, Merluccius 26
laeta 63	proriger, Sebastes 34
ornata 64	Protomyctophum crockeri 4, 25
schultzi 64	thompsoni 4, 25
Phytichthys chirus 61	Prowfish 64
pictus, Oxylebius 37, fig. 5C	proximus, Microgadus 26
Pile perch 56	Psettichthys melanostictus 71
pingelii, Triglops 45	Psychrolutes paradoxus 51
Pink salmon 21, 25	sigalutes 51
pinniger, Sebastes 33, 34	Ptilichthys goodei 64
Pinpoint lampfish 24	Puget Sound rockfish 31
Pipefish, bay 29	sculpin 44
kelp 29	pugetensis, Chitonotus 39
Plainfin midshipman 27	pulchellus, Liparis 54
Platichthys stellatus 4, 69, 71, fig. 10B	purpurescens, Anoplarchus 59
Plectobranchus evides 61, fig. 9C	Pygmy poacher 49
Pleuronichthys coenosus 71	snailfish 54
decurrens 4,71	
Poacher, bigeye 48	Q
blackfin 48	
blacktip 48	quadricornis, Hypsagonus 49, fig. 7B
bluespotted 49	Queenfish 56
dragon 49	Quillback rockfish 32
fourhorn 49, fig. 7B	Quillfish 64
northern spearnose 46	
pricklebreast 49	R
pygmy 49	
smootheye 50	Radulinus asprellus 44
sturgeon 49	boleoides 44

Ragfish 65	Rockhead 48
Rainbow trout 22	Rockweed gunnel 63
Raja binoculata 72	Ronquil, northern 57, fig. 8C
inornata 4, 17	Ronquilus jordani 57, fig. 8C
rhina 17	rosaceus, Sebastes 34
stellulata 4, 17, 72	Rosethorn rockfish 32
Ratfish, spotted 13, 3A	Rosy rockfish 34
Red brotula 27, fig. 4A	Rosylip sculpin 38
gunnel 64	rothrocki, Poroclinus 62
Irish lord 40	Roughback sculpin 39
Redbanded rockfish 30	Rougheye rockfish 29, 30
Redstripe rockfish 34	Roughspine sculpin 45
regale, Nannobrachium 4, 24	ruberrimus, Sebastes 34
Rex sole 68	Ruscarius meanyi 44
Rhamphocottus richardsonii 37	rutteri, Liparis 4, 54
rhina, Raja 17	, , , , , , , , , , , , , , , , , , , ,
Rhinogobiops nicholsii 66, fig. 9D	_
rhodorus, Ascelichthys 38	S
Ribbed sculpin 45	Sablefish 36
Ribbon prickleback 61	Saddleback gunnel 64
snailfish 53	sculpin 43
richardsonii, Rhamphocottus 37	sagax, Sardinops 19
rimensis, Oligocottus 43	sagitta, Lumpenus 61
Ringtail snailfish 54	Sailfin sculpin 46, fig. 7A
risso, Arctozenus 24	saira, Cololabis 27
	Sakhalin sturgeon 18
rissoi, Notolepis 24	salar, Salmo 4, 22
Rock greenling 36	Salmo clarkii 21
prickleback 62	
sole 69, fig. 10A	gairdneri 22
Rockfish, black 32	salar 4, 22
blue 33	Salmon shark 13, 15, fig. 3B
brown 30, fig. 4B	Salmon, Atlantic 22, 23
canary 33	Chinook 22, 24, 25
China 33	chum 22
copper 30	coho 22
darkblotched 31	pink 21, 25
greenstriped 31	sockeye 22
halfbanded 34, fig. 5A	Salvelinus confluentus 4, 23
northern 69	malma 23
Puget Sound 31	Sand lance, Arctic 65
quillback 32	Pacific 65
redbanded 30	Sand sole 71
redstripe 34	Sanddab, Pacific 68
rosethorn 32	speckled 68
rosy 34	Sandfish, Pacific 65
rougheye 29, 30	sapidissima, Alosa 19
sharpchin 36	Sarda chiliensis 67
silvergray 30	Sardine, Pacific 19
splitnose 31	Sardinops sagax 19
stripetail 34	Saury, Pacific 27
tiger 33, fig. 4C	saxatilis, Morone 55
vermilion 32	saxicola, Sebastes 34
widow 31	Scalyhead sculpin 38
yelloweye 34	schmidti, Leuroglossus 4, 20
yellowtail 32	schultzi, Pholis 64
*	. ,

scolopaceus, Nemichthys 18	diploproa 31
Scomber japonicus 67	elongatus 31
Scorpaenichthys marmoratus 44, 45	emphaeus 31
Sculpin, blackfin 50	entomelas 31
bonyhead 38	flavidus 32
buffalo 40	helvomaculatus 32
calico 39	maliger 32
coastrange 40	melanops 32
coralline 38, 72	melanostictus 29, 30
darkfin 50	miniatus 32
darter 44	mystinus 33
dusky 41	nebulosus 33
fluffy 43, fig. 6B	nigrocinctus 33, fig. 4C
fringed 41	paucispinis 33
great 43	pinniger 33, 34
grunt 37	proriger 34
longfin 41, fig. 6A	rosaceus 34
manacled 45	ruberrimus 34
mosshead 39	saxicola 34
northern 40	semicinctus 4, 34, fig. 5A
Pacific staghorn 43	zacentrus 36
padded 38	Sebastolobus alascanus 36
prickly 40	semicinctus, Sebastes 4, 34, fig. 5A
Puget Sound 44	semifasciata, Triakis 4, 15
ribbed 45	Seriphus politus 4, 56
rosylip 38	setiger, Dasycottus 50
roughback 39	Shad, American 19
roughspine 45	Shark, basking 13
saddleback 43	blue 15
sailfin 46, fig. 7A	bluntnose sixgill 15
scalyhead 38	broadnose sevengill 16
sharpnose 39	brown cat 15
silverspotted 45, fig. 6C	leopard 15
slim 44	Pacific angel 16
smoothhead 38	Pacific sleeper 16
soft 51	salmon 13, 15, fig. 3B
spinyhead 50	thresher 13
spinynose 39	Sharpchin rockfish 36
spotfin 41	Sharpnose sculpin 39
tadpole 51	Sheepshead minnow 27, 29
thornback 44	Shiner perch 56
threadfin 41	Shortfin eelpout 58
tidepool 43	Shortspine thornyhead 36
Scytalina cerdale 64	Showy snailfish 54
Seabass, white 55	sigalutes, Gilbertidia 51
Seaperch, striped 56, fig. 8B	Psychrolutes 51
white 57	silenus, Zaprora 4, 64
Sebastes aleutianus 29, 30	Silver surfperch 57
alutus 30	Silvergray rockfish 30
auriculatus 30, fig. 4B	Silverspotted sculpin 45, fig. 6C
babcocki 30	simillimus, Peprilus 67
brevispinis 30	simonyi, Benthodesmus 67
caurinus 30	Skate, Alaska 17, 72
crameri 31	Bering 17
diaconus 33	big 17
amouns 33	DIS 17

California 17	spinosus, Hemilepidotus 40
longnose 17	Spinycheek starsnout 46
sandpaper 17	Spinyhead sculpin 50
sladeni, Argyropelecus 4, 23	Spinynose sculpin 39
Sleeper shark, Pacific 16	Spirinchus starksi 21
Slender cockscomb 59, fig. 9A	thaleichthys 21
snipe eel 18	Splitnose rockfish 31
sole 69	Spotfin sculpin 41
Slim sculpin 44	Spotted cusk-eel 27
Slimy snailfish 54	ratfish 13, fig. 3A
Slipskin snailfish 53	snailfish 51, 53
Smallhead eelpout 57	Squalus acanthias 16
Smelt, longfin 21	suckleyi 16
night 21	Squatina californica 16
surf 20	starksi, Spirinchus 4, 21
whitebait 20	Starry flounder 4, 69, 71, fig. 10B
Smooth alligatorfish 46	skate 17, 72
Smootheye poacher 50	Starsnout, gray 46
Smoothhead sculpin 38	spinycheek 46
Smoothtongue, northern 20	Steelhead 22
Snailfish, Bering 72	stellatus, Platichthys 4, 69, 71, fig. 10B
blacktail 51, fig. 8A	stelleri, Hexagrammos 37
lobefin 53	Stellerina xyosterna 4, 49
marbled 53	•
	stellulata, Raja 4, 17, 72
pygmy 54	Stenobrachius leucopsarus 25
ribbon 53	stenolepis, Hippoglossus 68
ringtail 54	Stickleback, threespine 29
showy 54	stigmaeus, Citharichthys 68
slimy 54	stomias, Atheresthes 68
slipskin 53	stoutii, Eptatretus 4, 12
spotted 51, 53	Striped bass 55
tadpole 54	Striped seaperch 56, fig. 8B
tidepool 53	Stripetail rockfish 34
Snake prickleback 61	Sturgeon poacher 49
Snipe eel, slender 18	Sturgeon, green 18
snyderi, Oligocottus 43, fig. 6B	Sakhalin 18
Sockeye salmon 22	white 18, fig. 3C
Soft sculpin 51	suckleyi, Squalus 16
Sole, butter 69	Sunfish, ocean 72
C-O 71	Surf smelt 20
curlfin 71	Surfperch, silver 57
Dover 71	walleye 57, 72
English 4, 69, 71	swanii, Bothragonus 48
flathead 68	Symbolophorus californiensis 25
forkline 4, 69, 72	symmetricus, Trachurus 55
petrale 68	Symphurus atricaudus 4, 72
rex 68	Synchirus gilli 45
rock 69, fig. 10A	Syngnathus leptorhynchus 29
sand 71	Synodus lucioceps 24
slender 69	
yellowfin 69	Т
Somniosus pacificus 16	•
sordidus, Citharichthys 68	Tadpole sculpin 51
Speckled sanddab 68	snailfish 54
Sphyraena argentea 66	Tarletonbeania crenularis 25

taylori, Asemichthys 39 Chilara 4, 27	W
tenuis, Benthodesmus 67	Walleye pollock 26
Icelinus 41	surfperch 57, 72
Thaleichthys pacificus 21	Warbonnet, decorated 59, fig. 9B
thaleichthys, Spirinchus 21	mosshead 59
theta, Diaphus 24	Warty poacher 48
thompsoni, Protomyctophum 4, 25	Wattled eelpout 58
Thornback sculpin 44	Western river lamprey 12
Thornyhead, shortspine 36	White barracudina 24
Threadfin sculpin 41	croaker 55
Threespine stickleback 29	seabass 55
Tidepool sculpin 43	seaperch 57
snailfish 53	sturgeon 18, fig. 3C
Tiger rockfish 33, fig. 4C	Whitebait smelt 20
Tomcod, Pacific 26	Whitebarred prickleback 62
Tonguefish, California 72	Whitespotted greenling 37, 66
Torpedo californica 17	Widow rockfish 31
Trachipterus altivelis 26	Wolf-eel 64
Trachurus symmetricus 55	Wrymouth, dwarf 62
transmontanus, Acipenser 18, fig. 3C	giant 63
triacanthus, Xeneretmus 50	
Triakis semifasciata 4, 15	V
Trichodon trichodon 65	X
tridentatus, Entosphenus 12	Xeneretmus latifrons 50
Triglops macellus 45	leiops 4,50
pingelii 45	triacanthus 50
trispinosa, Odontopyxis 49	Xererpes fucorum 63
Trout, bull 23	Xiphister atropurpureus 62
cutthroat 21	mucosus 62
rainbow 22	xyosterna, Stellerina 4, 49
tshawytscha, Oncorhynchus 22	
Tubenose poacher 49	V
Tubesnout 29	Υ
	Yelloweye rockfish 34
V	Yellowfin sole 69
V	Yellowtail rockfish 32
vacca, Damalichthys 56	Y-prickleback 61
variegatus, Cyprinodon 27	-
Vermilion rockfish 32	7
verrucosa, Chesnonia 48	Z
vetulus, Parophrys 4, 69, 71	zacentrus, Sebastes 36
villosus, Mallotus 20	zachirus, Glyptocephalus 68
Viperfish, Pacific 23	Zaniolepis latipinnis 37
vulpinus, Alopias 13	Zaprora silenus 4, 64
vulsa, Agonopsis 46	zonope, Jordania 41, fig. 6A
	zonurus, Malacocottus 50
	·